

Town of Orangeville Recreation and Parks Master Plan

July 2020

Prepared for the Town of Orangeville, July 2020.



thinc design Liberty Market Building 171 East Liberty Street, Unit 266 Toronto, ON M6K 3P6

🖂 studio@thincdesign.ca

thincdesign.ca

 Mehak, Kelly & Associates Inc.
 384 – 2255B Queen Street East Toronto, ON M4E 1G3

info@mehak-kelly.com

mehak-kelly.com

All photographs and graphics by thinc design unless otherwise noted.

Contents

Executive Summary	
1.0 Introduction	76
1.1 Purpose of Plan	76
Objective Vision Planning Process	76
Implications of COVID-19	
2.1 Community Context	82
2.0 Background & Community Context	82
2.2 Orangeville Specific Considerations	84
Service Centre for Regional Market Population Aging Land Base Limitations	85
2.3 Trends in Recreation Service Provision	86
Accessibility Inclusion and Populations At-risk Ethnic Diversity and Newcomers Affordability Healthy Active Living Age-Friendly Communities	
2.4 Summary of Relevant Plans and Studies Town of Orangeville Official Plan Cycling and Trails Master Plan Sustainable Neighbourhood Action Plan Age-Friendly Community Action Plan	93 93

The Cultural Advantage Plan	
Destination Assessment	
Indoor Facility Assessment	
Land Needs Assessment Study 2016	
Dufferin County Official Plan	
0 Programs & Events	102
3.1 Introduction	102
Regional Considerations	102
3.2 Assessment	103
Preschool and Parent and Tot	
Children and Teens	
Adults	
Seniors	
Families/All Ages	130
Non-Sport Programming	
Events	138
3.3 Program Delivery	141
Partnerships	141
Program Planning and Evaluation	
0 Facilities	146
4.1 Approach to the Assessment	146
Strategic Directions	
Scope of the Assessment	

4.2 Potential Redevelopment of Alder Street Recreation Centre & Tony	
Rose Memorial Sports Centre	147
Background	147

Confirming Actual Demand147

3.0

4.0

Arenas	
Aquatic Facilities Dedicated and Multi-Purpose Program Spaces	
4.3 Dedicated Community Arts Centre	175
4.4 Playing Fields and Outdoor Courts	179
Background Comparative Supply Assumptions for Assessment Playing Fields: Ball Diamonds	179 183
Playing Fields: Soccer, Lacrosse and Football Outdoor Courts: Tennis and Pickleball	190
4.5 Location and Timing of Development	205
4.6 Regional Serving Facilities	206
Population Base Facility Provision in Area Municipalities Estimates of Future Facility Requirements from a Regional Perspective Future Facility Plans in Area Municipalities Dedicated Community Arts Centre	210 212 213
4.7 Regional Serving Recreation Hubs	219
Ball Diamond Complex Sports Field Complex	
4.8 Municipal Provision of Competitive Sports Facilities Aquatic Facilities Athletic Field Facilities	
5.0 Parks	228
5.1 Parks Overview	228
Municipal Inventory Additional Contributions to Park Supply	228 229

Supply 240 Distribution 242 5.2 Park Features 243 Playgrounds 243 Splash Pads 243 Skate parks 243 Bike Pump Tracks 243 Dog Parks 243 Dog Parks 243 Dog Parks 243 Dog Parks 244 Outdoor Rinks 244 Community Gardens 244 Community Gardens 246 Trails 247 5.3 General Park Considerations 247 Accessibility 247 Naturalization 248 Tree Canopy 249 Native Edible Plants and Fruit Trees 250 Community Gardens 251 Outdoor Programming at Parks 255 5.4 Specific Park Considerations 258 Rebecca Hills Park 258 Myr Morrow Park 259 Rotary and Idyliwilde Park 266 5.5 New Parks Assessment 270 Downtown Event Precinct 270 Multi-Use Parking and Event Space	Use	
5.2 Park Features 243 Playgrounds 243 Splash Pads 243 Skate parks 243 Bike Pump Tracks 243 Dog Parks 243 Dog Parks 243 Dog Parks 243 Dog Parks 244 Outdoor Rinks 244 Community Gardens 246 Trails 247 5.3 General Park Considerations 247 Accessibility 247 Naturalization 248 Tree Canopy 249 Nature Edible Plants and Fruit Trees 250 Community Gardens 251 Outdoor Programming at Parks 255 5.4 Specific Park Considerations 258 Rebecca Hills Park 258 Myr Morrow Park 259 Rotary and Idyllwilde Park 260 Lions Club Sports Park 262 Tony Rose Precinct 264 Alexandra Park 266 5.5 New Parks Assessment 270 Downtown Event Precinct. 270 Multi-Use Parking and	Supply	240
Playgrounds243Splash Pads243Skate parks243Bike Pump Tracks243Dog Parks246Outdoor Rinks246Community Gardens246Trails2475.3 General Park Considerations247Accessibility247Naturalization248Tree Canopy249Native Edible Plants and Fruit Trees250Community Gardens251Outdoor Programming at Parks2555.4 Specific Park Considerations258Rebecca Hills Park259Rotary and Idyllwilde Park259Rotary and Idyllwilde Park260Lions Club Sports Park2625.5 New Parks Assessment270Downtown Event Precinct270Multi-Use Parking and Event Space271Centaph Park270Multi-Use Parking and Event Space271Centaph Park272Downtown Streetscape278Retescaph Park274Downtown Streetscape278Retescaph Park274Downtown Streetscape278State Space271Centaph Park274Downtown Streetscape278State Space271State Space271State Space271Centaph Park274Downtown Streetscape278State Space278Cate Space278State Space274Cate Space274<	Distribution	
Splash Pads243Skate parks243Bike Pump Tracks243Dog Parks246Outdoor Rinks246Exercise Equipment246Community Gardens246Trails2475.3 General Park Considerations247Accessibility247Naturalization248Tree Canopy249Native Edible Plants and Fruit Trees250Community Gardens2555.4 Specific Park Considerations255S.4 Specific Park Considerations258Rebecca Hills Park258Myr Morrow Park259Rotary and Idyllwilde Park262Tony Rose Precinct264Alexandra Park2665.5 New Parks Assessment270Downtown Event Precinct270Multi-Use Parking and Event Space271Cenotaph Park274Downtown Streetscape278Park274Cenotaph Park274Downtown Streetscape278	5.2 Park Features	243
Splash Pads243Skate parks243Bike Pump Tracks243Dog Parks246Outdoor Rinks246Exercise Equipment246Community Gardens246Trails2475.3 General Park Considerations247Accessibility247Naturalization248Tree Canopy249Native Edible Plants and Fruit Trees250Community Gardens2555.4 Specific Park Considerations255S.4 Specific Park Considerations258Rebecca Hills Park258Myr Morrow Park259Rotary and Idyllwilde Park262Tony Rose Precinct264Alexandra Park2665.5 New Parks Assessment270Downtown Event Precinct270Multi-Use Parking and Event Space271Cenotaph Park274Downtown Streetscape278Park274Cenotaph Park274Downtown Streetscape278	Playgrounds	
Skate parks243Bike Pump Tracks243Dog Parks246Outdoor Rinks246Community Gardens246Trails2475.3 General Park Considerations247Accessibility247Naturalization248Tree Canopy249Native Edible Plants and Fruit Trees250Community Gardens251Outdoor Programming at Parks2555.4 Specific Park Considerations258Rebecca Hills Park258Myr Morrow Park258Myr Morrow Park258State and Idyllwilde Park260Lions Club Sports Park262Tony Rose Precinct264Alexandra Park2665.5 New Parks Assessment270Downtown Event Precinct270Multi-Use Parking and Event Space271Cenotaph Park274Downtown Streetscape278	,.	
Bike Pump Tracks243Dog Parks246Outdoor Rinks246Exercise Equipment246Community Gardens246Trails2475.3 General Park Considerations247Accessibility247Naturalization248Tree Canopy249Native Edible Plants and Fruit Trees250Community Gardens251Outdoor Programming at Parks252Pop-Up Parks2555.4 Specific Park Considerations258Rebecca Hills Park259Rotary and Idyllwilde Park262Tony Rose Precinct264Alexandra Park2625.5 New Parks Assessment270Downtown Event Precinct270Multi-Use Parking and Event Space271Cenotaph Park274Downtown Streetscape278	•	
Dog Parks246Outdoor Rinks246Exercise Equipment246Community Gardens246Trails2475.3 General Park Considerations247Accessibility247Naturalization248Tree Canopy249Native Edible Plants and Fruit Trees250Community Gardens251Outdoor Programming at Parks252Pop-Up Parks2555.4 Specific Park Considerations258Rebecca Hills Park258Myr Morrow Park259Rotary and Idyllwilde Park260Lions Club Sports Park262Tony Rose Precinct264Alexandra Park2665.5 New Parks Assessment270Downtown Event Precinct270Multi-Use Parking and Event Space271Cenotaph Park274Downtown Streetscape278		
Exercise Equipment246Community Gardens246Trails2475.3 General Park Considerations247Accessibility247Naturalization248Tree Canopy249Native Edible Plants and Fruit Trees250Community Gardens251Outdoor Programming at Parks252Pop-Up Parks2555.4 Specific Park Considerations258Myr Morrow Park259Rebecca Hills Park259Rotary and Idyllwilde Park260Lions Club Sports Park262Tony Rose Precinct264Alexandra Park270Downtown Event Precinct270Multi-Use Parking and Event Space271Cenotaph Park274Downtown Streetscape278	•	
Community Gardens246Trails2475.3 General Park Considerations247Accessibility247Naturalization248Tree Canopy249Native Edible Plants and Fruit Trees250Community Gardens251Outdoor Programming at Parks252Pop-Up Parks2555.4 Specific Park Considerations258Myr Morrow Park259Rebecca Hills Park259Myr Morrow Park260Lions Club Sports Park262Tony Rose Precinct264Alexandra Park2665.5 New Parks Assessment270Downtown Event Precinct270Multi-Use Parking and Event Space271Cenotaph Park274Downtown Streetscape278	Outdoor Rinks	
Community Gardens246Trails2475.3 General Park Considerations247Accessibility247Naturalization248Tree Canopy249Native Edible Plants and Fruit Trees250Community Gardens251Outdoor Programming at Parks252Pop-Up Parks2555.4 Specific Park Considerations258Myr Morrow Park259Rebecca Hills Park259Myr Morrow Park260Lions Club Sports Park262Tony Rose Precinct264Alexandra Park2665.5 New Parks Assessment270Downtown Event Precinct270Multi-Use Parking and Event Space271Cenotaph Park274Downtown Streetscape278	Exercise Equipment	
5.3 General Park Considerations 247 Accessibility. 247 Naturalization 248 Tree Canopy 249 Native Edible Plants and Fruit Trees 250 Community Gardens 251 Outdoor Programming at Parks 252 Pop-Up Parks 255 5.4 Specific Park Considerations 258 Rebecca Hills Park 259 Rotary and Idyllwilde Park 260 Lions Club Sports Park 262 Tony Rose Precinct 264 Alexandra Park 266 5.5 New Parks Assessment 270 Downtown Event Precinct 270 Multi-Use Parking and Event Space 271 Cenotaph Park 274 Downtown Streetscape 278		
Accessibility	Trails	247
Naturalization248Tree Canopy249Native Edible Plants and Fruit Trees250Community Gardens251Outdoor Programming at Parks252Pop-Up Parks2555.4 Specific Park Considerations258Rebecca Hills Park259Rotary and Idyllwilde Park260Lions Club Sports Park262Tony Rose Precinct264Alexandra Park2665.5 New Parks Assessment270Downtown Event Precinct270Multi-Use Parking and Event Space271Cenotaph Park274Downtown Streetscape278	5.3 General Park Considerations	247
Naturalization248Tree Canopy249Native Edible Plants and Fruit Trees250Community Gardens251Outdoor Programming at Parks252Pop-Up Parks2555.4 Specific Park Considerations258Rebecca Hills Park259Rotary and Idyllwilde Park260Lions Club Sports Park262Tony Rose Precinct264Alexandra Park2665.5 New Parks Assessment270Downtown Event Precinct270Multi-Use Parking and Event Space271Cenotaph Park274Downtown Streetscape278	Accessibility	247
Tree Canopy249Native Edible Plants and Fruit Trees250Community Gardens251Outdoor Programming at Parks252Pop-Up Parks2555.4 Specific Park Considerations258Rebecca Hills Park258Myr Morrow Park259Rotary and Idyllwilde Park260Lions Club Sports Park262Tony Rose Precinct264Alexandra Park2665.5 New Parks Assessment270Downtown Event Precinct270Multi-Use Parking and Event Space271Cenotaph Park274Downtown Streetscape278		
Native Edible Plants and Fruit Trees250Community Gardens251Outdoor Programming at Parks252Pop-Up Parks255 5.4 Specific Park Considerations258 Rebecca Hills Park258Myr Morrow Park259Rotary and Idyllwilde Park260Lions Club Sports Park262Tony Rose Precinct264Alexandra Park266 5.5 New Parks Assessment270 Downtown Event Precinct270Multi-Use Parking and Event Space271Cenotaph Park274Downtown Streetscape278		
Community Gardens251Outdoor Programming at Parks252Pop-Up Parks2555.4 Specific Park Considerations258Rebecca Hills Park258Myr Morrow Park259Rotary and Idyllwilde Park260Lions Club Sports Park262Tony Rose Precinct264Alexandra Park2665.5 New Parks Assessment270Downtown Event Precinct270Multi-Use Parking and Event Space271Cenotaph Park274Downtown Streetscape278		
Outdoor Programming at Parks252Pop-Up Parks2555.4 Specific Park Considerations258Rebecca Hills Park258Myr Morrow Park259Rotary and Idyllwilde Park260Lions Club Sports Park262Tony Rose Precinct264Alexandra Park2665.5 New Parks Assessment270Downtown Event Precinct270Multi-Use Parking and Event Space271Cenotaph Park274Downtown Streetscape278		
Pop-Up Parks2555.4 Specific Park Considerations258Rebecca Hills Park258Myr Morrow Park259Rotary and Idyllwilde Park260Lions Club Sports Park262Tony Rose Precinct264Alexandra Park2665.5 New Parks Assessment270Downtown Event Precinct270Multi-Use Parking and Event Space271Cenotaph Park274Downtown Streetscape278		
Rebecca Hills Park.258Myr Morrow Park259Rotary and Idyllwilde Park.260Lions Club Sports Park262Tony Rose Precinct264Alexandra Park2665.5 New Parks Assessment270Downtown Event Precinct.270Multi-Use Parking and Event Space271Cenotaph Park274Downtown Streetscape278		
Rebecca Hills Park.258Myr Morrow Park259Rotary and Idyllwilde Park.260Lions Club Sports Park262Tony Rose Precinct264Alexandra Park2665.5 New Parks Assessment270Downtown Event Precinct.270Multi-Use Parking and Event Space271Cenotaph Park274Downtown Streetscape278	5.4 Specific Park Considerations	258
Myr Morrow Park259Rotary and Idyllwilde Park.260Lions Club Sports Park262Tony Rose Precinct264Alexandra Park2665.5 New Parks Assessment270Downtown Event Precinct.270Multi-Use Parking and Event Space271Cenotaph Park274Downtown Streetscape278	•	258
Rotary and Idyllwilde Park.260Lions Club Sports Park.262Tony Rose Precinct.264Alexandra Park.2665.5 New Parks Assessment270Downtown Event Precinct.270Multi-Use Parking and Event Space.271Cenotaph Park274Downtown Streetscape.278		
Lions Club Sports Park		
Tony Rose Precinct264Alexandra Park2665.5 New Parks Assessment270Downtown Event Precinct270Multi-Use Parking and Event Space271Cenotaph Park274Downtown Streetscape278	· · ·	
Alexandra Park2665.5 New Parks Assessment270Downtown Event Precinct270Multi-Use Parking and Event Space271Cenotaph Park274Downtown Streetscape278	•	
Downtown Event Precinct	,	
Multi-Use Parking and Event Space271 Cenotaph Park	5.5 New Parks Assessment	270
Multi-Use Parking and Event Space271 Cenotaph Park		270
Cenotaph Park		
Downtown Streetscape278		
	•	

Off-Leash Dog Park #2 Humberlands Park	
5.6 Park Development, Improvements and Maintenance	288
Staffing Partnerships	
Playing Field Improvements and Maintenance Park Improvements	
Community Gardens/Edible Gardens/Fruit/Nut Trees	
Naturalization and Tree Planting Dog Parks	
5.7 Parks Policy	295
Urban Forestry Policies	
Parkland Dedication By-Law (47-2012) Community Matching Fund Parks Improvement Program	
Commemorative Tree and Bench Policy Land Sale and Purchase Policy	
5.8 New Policies	301
Park By-Law Stormwater Management (SWM) Ponds in Parks Policy and Design (
6.0 Service Delivery	308
6.1 Introduction	308
6.2 Town's Role in Recreation Service Provision	309
Municipal Role in Recreation Relevance to the Town of Orangeville	
6.3 Review of Existing and Suggested New Policy	315
Existing Community Assistance Policies	
Additional Policies to Consider Community Financial Support	
6.4 Partnerships and Agreements	324

Existing Partnerships and Agreements Potential New Partnerships and Agreements	
6.5 Updating Policies and Agreements	330
Updating Tasks	330
6.6 Regional Collaboration in Service Planning and Provision	332
Facilities Programs	
6.7 Human Resources	340
Municipal Staff Community Volunteers	
7.0 Implementation	346
7.1 Introduction	346
7.2 Cost/Budget	354
Planning (Soft Costs) Capital Construction Costs (Hard Costs) Summary Cost by Project	354
7.3 Implementation Sequence	365
Project Dependencies and Efficiencies Advancement of Projects Budget Considerations	
7.4 Project Forecast	367
Staff Resources Flexibility Living Document Implementation Forecast Table	367 367
7.5 List of Recommendations	370

Appendix A: Community Consultation	383
Appendix B: Inventories	419
Appendix C: Comparative Analysis	432
Appendix D: Facilities	446
Appendix E: Broadway Medians	450
Appendix F: Sample Park Policies	464
Appendix G: Service Delivery	486

Figures

1.0	Introductio	on 7	6
	Figure 1-1:	Phrases and ideas representing the 10-year vision for recreation and parks in Orangeville	
2.0	Backgrou	nd & Community Context 8	2
	Figure 2-1:	(facing page) Orangeville's regional context	32
	Figure 2-2:	Population Aging Dufferin County 2016-2030	
	Figure 2-3:	Age Friendly Communities	71
	Figure 2-4:	World Health Organization's dimensions of an age-friendly community that	~ ^
	F: 0 F	influence, or are influenced by recreation	
	Figure 2-5:	Orangeville's Cycling and Trails Master Plan (2019)	
	Figure 2-6:	Orangeville's Sustainable Neighbourhood Action Plan (2019)	
	Figure 2-7:	Orangeville's Age-Friendly Community Action Plan (2016)	
	Figure 2-8: Figure 2-9:	Orangeville's Parks Master Plan (2015)	
	•	Destination Assessment (2018)	
	rigure 2-10.		/0
3.0	Programs	& Events 10	2
	Figure 3-1:	Interest in parent and tot programs (telephone and online surveys))4
	Figure 3-2:	Interest in preschool programs (telephone and online surveys) 10)5
	Figure 3-3:	Surveys indicated a need and interest in expanded programming for preschoolers	าด
	Figure 3-4:	Preschool and parent and tot summary and recommendations	
	Figure 3-4. Figure 3-5:	Children and teen participation in recreation in Orangeville appears to be	72
	rigule 5-5.	stable or growing	11
	Figure 3-6:	Interest in child and teen programs (telephone and online surveys)	
	Figure 3-7:	Examples of programs for teens offered in other municipalities	
	Figure 3-8:	Children and teens summary and recommendations	
	Figure 3-9:	Interest in young adult and adult programs (telephone survey)	
	-	Adult programming in Orillia and Woodstock	
	-	Adults Summary and Recommendations12	
		Interest in seniors programs (telephone survey) 12	
	Figure 3-13:	Telephone survey results of interest in programs for families/all ages 12	28
	Figure 3-14:	Seniors summary and recommendations12	<u>2</u> 9
	Figure 3-15:	Interest in expanded families/all-ages programs is high in Orangeville 13	31
		Families and all-ages summary and recommendations	
		Non-sport programming summary and recommendations	
	Figure 3-18:	Events summary and recommendations14	10

		Programming partnerships summary and recommendations Program Planning and Evaluation Summary and Recommendations	
4.0	Facilities		146
	Figure 4-1:	Lane pool at Tony Rose	149
	Figure 4-2:	Current facility use - Online survey data	
	Figure 4-3:	2020 - 2030 future demand for ice	
	Figure 4-4:	Tony Rose B Rink	156
	Figure 4-5:	Arenas summary and recommendations	
	Figure 4-6:	Participation in town aquatic programs by pool 2014-2018	162
	Figure 4-7:	Alder Recreation Centre Parking Lot	165
	Figure 4-8:	An expanded lane pool will support individual fitness and team training	
	Figure 4-9:	Aquatics summary and recommendations	
		Activity examples for repurposing Tony Rose A Rink	
		Humber College Classroom in Alder	
	Figure 4-12:	Dedicated and multi-purpose program spaces summary and recommendation	
		Potential programming for repurposed humber college spaces	
		Orangeville is a prominent centre for the performing arts	
		Dedicated community arts centre summary and recommendations	
		Location of Recreation Facilities in Orangeville	
		Ball diamond percentage use prime time	
		Ball diamond summary and recommendations	
		Orangeville is well supplied by municipal and school soccer fields	
	•	Soccer field percent use prime time	
		Playing on indoor artificial turf.	
		Playing fields summary	
		Playing fields recommendations Tennis courts at Rotary Park	
	•	Pickleball	
	0	Tennis and pickleball summary and recommendations	
		Proposed recreation hubs	
		Proposed Expansion of Alder Community Centre	
	•	Serving the regional market summary and recommendations	
		Municipal serving recreation hubs summary and recommendations	
		Competitive facilities represent significant capital and operational investment	
	guic + 02.	and should only be provided based on formal policy.	
	Figure 4-33:	Municipal provision of competitive sports fields recommendations	

5.0	Parks	228
	Figure 5-1: Locations of parks and amenities provided in Orangeville	231
	Figure 5-2: Orangeville Greenwood Cemetery	
	Figure 5-3: Percent of residents who visit Town parks for unstructured activities	237
	Figure 5-4: Most Popular Parks for Unstructured Activities	238
	Figure 5-5: Reason for Not Visiting Parks	239
	Figure 5-6: Map illustrating the 400 metre distance/catchment area around existing par	ks .
		245
	Figure 5-7: Planter in Strathcona County	
	Figure 5-8: Calgary Mobile Adventure Playground	255
	Figure 5-9: Kitchener Pop-up Skate Park	
	Figure 5-10: General Park Considerations Summary and Recommendations	256
	Figure 5-11: Backstop and basketball net at Rebecca Hills Park	258
	Figure 5-12: Basketball court at Myr Morrow Park	259
	Figure 5-13: Aerial view of additional court and diamond locations at Rotary Park	260
	Figure 5-14: Proposed skating trail in Rotary Park. Phase 1 (top) and Phase 2 (bottom).	261
	Figure 5-15: Minor soccer fields (top) and play structure (fenced off due to COVID-19,	
	bottom) at Lions Club Sports Park	
	Figure 5-16: Existing Aerial View of Tony Rose Precinct	264
	Figure 5-17: Proposed Tony Rose Precinct	
	Figure 5-18: Proposed redesign of Alexandra Park	267
	Figure 5-19: Conceptual view of Alexandra Park as an event space	268
	Figure 5-20: Park Specific Considerations Summary and Recommendations	269
	Figure 5-21: Conceptual view of multi-use parking and event space	270
	Figure 5-22: Event Space - Farmers Market	271
	Figure 5-23: Event Space - used for parking outside of event times	271
	Figure 5-24: Downtown Event Precinct	272
	Figure 5-25: Conceptual view of new Cenotaph Park	
	Figure 5-26: Cenotaph Park concept plan (top) and elevation (bottom)	
	Figure 5-29: Elevation of Existing Median Planting	
	Figure 5-28: Elevation of Proposed Median Planting	279
	Figure 5-27: Proposed Median Planting Plan	279
	Figure 5-30: Fishing at Lake Aquitaine	
	Figure 5-31: Buckingham Street stormwater management pond	281
	Figure 5-32: Orangeville Hydro Open Field for Potential Off-Leash Dog Park	282
	Figure 5-33: Potential Off-Leash Dog Park Area at Princess of Wales Park	283
	Figure 5-34: New Parks Summary and Recommendations	286
	Figure 5-35: Nature Network in Great Lakes West	291
	Figure 5-36: Park Development, Improvements and Maintenance – Summary and	
	Recommendations	
	Figure 5-37: Parks Policy Summary and Recommendations	304

6.0 Service Delivery	308
Figure 6-1: Continuum of municipal recreation services Figure 6-2: Town's role in recreation service provision summary and recommendatio Figure 6-3: Freedompass example layout	ns 314
Figure 6-4: Review of existing and suggested new policy summary and recommendation	222
Figure 6-5: Partnerships and agreements summary and recommendations Figure 6-6: Updating policies and agreements recommendations	
Figure 6-7: Regional collaboration in service planning and provision summary and recommendations	
Figure 6-8: Regional collaboration in service planning and provision summary and recommendations	344

Tables

2.0 Background & Community Context	82
Table 2-1: Orangeville Age DistributionTable 2-2: Population Projections to 2030	
3.0 Programs & Events	102
Table 3-1: Interest in non-sport programming Table 3-2: Sample of non-sport programs offered in other municipalities	
4.0 Facilities	146
 Table 4-1: Survey results on use of/need for arenas and aquatic facilities Table 4-2: Facility changes at Alder and Tony Rose Table 4-3: Scheduled and Reported Weekly Ice Use Table 4-4: Reported weekly prime time floor use Table 4-5: Aquatic facility changes Table 4-6: Participation in town aquatic programs by pool 2014-2018 Table 4-7: Reported weekly pool use Table 4-8: Dedicated and multi-purpose facilities at Alder and Tony Rose Table 4-9: Summary of household survey findings on program space use/ne Table 4-10: Reported weekly gym and multi-purpose space use Table 4-11: Playing field and court supply Table 4-12: Summary of household survey findings on playing field and cour need	151 153 155 160 162 163 167 eed169 170 170 179 urt use/ 182 182 192 192 195 207 214 216
5.0 Parks	228
Table 5-1: Parks classification system adapted from the 2015 Orangeville P	Parks

Table 5-1: Parks classification system adapted from the 2015 Orangeville Pa	rks
Master Plan	235
Table 5-2: Total hectares of parkland per resident in Orangeville and on ave	rage in

comparable municipalities	240
Table 5-3: Orangeville park provision compared to average provision in other	
municipalities	241
Table 5-4: Orangeville Outdoor Programming	254
Table 5-5: Summary of Potential Partnerships	293
Table 5-6: General Eligibility Requirements	297
6.0 Service Delivery 3	808
Table 6-1: Examples of community financial support policies	322
7.0 Implementation 3	46
Table 7-1: Summary list of all 83 Operations/ Administration / Strategy	
Recommendations	348
Table 7-2: Project Costs by Recommendation	355
Table 7-3: Summary Cost by Project	364
Table 7-4: Implementation Forecast Table	368
Table 7-5: Complete List of all 142 Recommendations	371

Executive Summary



Executive Summary

1.0 Introduction

The objective of the Recreation and Parks Master Plan is to consult with the community, and incorporate current and projected recreation trends and demographics in assessing the Town of Orangeville's parks, recreation facilities, programs, and service delivery system. This Plan makes recommendations for the Plan's ten-year time frame and provides a prioritized implementation strategy for the development and improvement of parks, recreation facilities and recreation programming services.

Vision

"Orangeville Recreation and Parks Services Department is forward-thinking and responsive to the community, and the Town works with internal and external partners to deliver high-quality parks, facilities and programs, that form the foundation of an inclusive, active and healthy community and environment."(Figure Ex-1)

The spirit of collaboration is integral to the recommendations in this Plan, as several Town departments have roles to play in overlapping objectives. The recommendations in the Plan will work in concert with other Town plans, such as the Cycling and Trails Master Plan, Official Plan, Sustainable Neighbourhood Action Plan, Climate Change and Tree Canopy Policies, Age-Friendly Action Plan, and culture and tourism plans and initiatives (among others).

The development of this Plan included a review and assessment of the Town's parks, facilities, recreation programs, and service delivery system. Background research established the Orangeville context, including a community demographic profile, a review of plans, studies and policies, a comparative analysis of parks and facilities in other municipalities, and a review of trends in parks and recreation service delivery.

BORA ΙΔ CONNECTIVIT BETWEEN NEIGHBOURHOODS Υ S ABLE FACILITIES ADAPT **RESPONSIVE TO DEMOGRAPHIC CHANGES** フ G TERM VISION MMUNITY 1.1 RKS & DS **DEFINITION OF RECREATION** В ΔΙ)

Figure Ex-1: 10 Year Vision

Council and staff were asked for phrases and ideas to describe a 10-year vision for recreation and parks in Orangeville. Their responses are summarized in the graphic above.

A multi-faceted community and stakeholder engagement process included surveys of residents and organizations, focus groups, two public open houses, and interviews with various agencies and Town Council and staff.

The information gathered during the inventory and consultation stages was used in analyses to develop a series of recommendations under the following topics:

- Programs & Events
- Facilities
- Parks
- Service Delivery

The capital and operating costs (where possible) of recommendations were estimated for future budgeting purposes, and placed in a forecasting schedule for implementation.

The preparation of the Master Plan straddled the pre-COVID-19 and COVID-19 time periods. Community consultation and the majority of research was completed before the onset of the pandemic and was based on the status quo at the time. The Plan's finalization and implementation at least in the short-term, will occur in an altered environment and will need to accommodate these changes. The Plan's recommendations, however, remain valid responses to the needs identified by the community.

2.0 Background and Community Context

Community Context

Orangeville at a glance:

- urban centre of Dufferin County
- population of 28,900 in 2016 (County: 61,735)
- projected population at end of term of this plan (2030): 34,100 (county: 86,500)
- aging population (see Figure Ex-2)
- younger median age (35.4) than provincial average (39) (2016 Census)
- service center for regional market
- limited land base

This Plan assumes the Town of Orangeville will continue to function as the recreation service centre for a regional market. As the largest population base and closest urban centre to surrounding municipalities, Orangeville will continue to provide most of major recreation facilities in the area. Its market includes all Town residents, and those in surrounding municipalities that are within a reasonable driving distance of Orangeville.

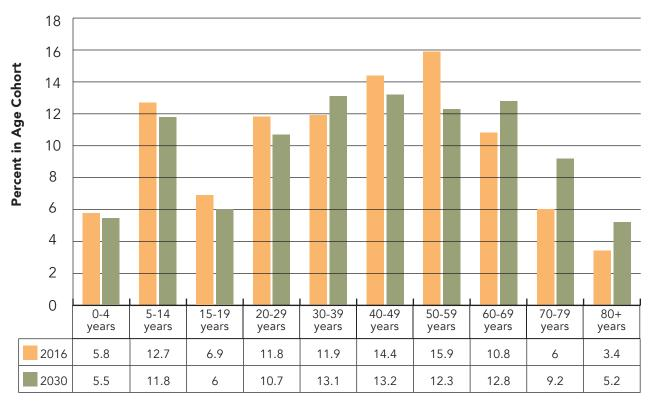


Figure Ex-2: Population Aging in Dufferin County 2016-2030.

Recreation Trends

Trends in recreation service provision are influenced by many factors including legislated requirements, demographic shifts, technological developments, the evolution of lifestyles, and other spheres of society such as politics, and the economy. The Plan identifies and considers some key trends that should be considered in developing new (and rejuvenating existing) programs, parks, and facilities, including: providing accessible infrastructure; inclusion and serving populations at-risk; ethnic diversity and newcomers; affordability; age-friendliness; and promoting healthy active living.

3.0 Programs and Events

Orangeville offers a range of programs and events for all ages, from infant to senior, including sport, physical activity, non-sport, learning, and culture programs. The following summarizes the findings and recommendations for each area of programming addressed in the Master Plan.

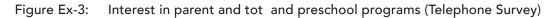
Parent and Tot and Preschool





Interested in both sport/ non-sport programs

Preschool



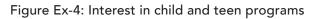
Participation in physically active and social recreation, particularly outdoors, is a preventive approach to potential lifelong health issues.
The Town provides five parent and tot classes, and in addition, the library and EarlyON centre also provide parent and tot activities and programs. In the resident surveys, a large proportion of respondents indicated that there is a need for more parent and tot programs, but a considerably lower proportion indicated interest in parent and tot programs (Figure Ex-3).
The Town provides six classes for preschool (aged 0-5) children (independent of caregiver), with additional programs (dance, music etc.) offered by private providers in Town. Surveys indicated a need and interest in expanded programming for preschoolers (Figure Ex-3). Comparable municipalities offer a larger number and variety of programs for this age group.
Consider adding time slots for popular preschool classes
Expand non-sport and sport preschool programs, with a particular emphasis on non-sport programs.
Aim to align preschool program timing with adult programs on the weekend and evenings after 6:00 pm
Monitor enrollment and waitlists to identify increases in demand for new/more 'parent and tot' programs

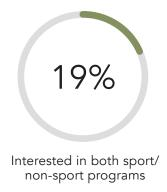
Children and Teens



Interested in both sport/ non-sport programs

Children 6-13





Teens 14-17

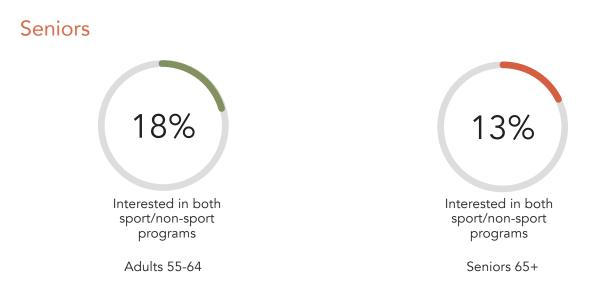
	 Sport, non-sport, and culture programs are offered for children and teens by the Town, private providers, and a number of sport clubs (e.g. dance, music, swimming, baseball, lacrosse, soccer, etc.)
Summary	 The majority of respondents to the telephone surveys selected 'not-applicable' when asked about interest in expanded programs for children and teens. However, in the online survey, a large majority indicated interest in expanded programs for children 6-13, and interest/non- interest for teens was almost equal in proportions (Figure Ex-4).
Sum	 Regarding aquatics, while residents perceive a lack of available lesson times and crowded pools as the main issues to address, consultations with staff revealed their main challenge is recruiting and retaining instructors and lifeguards.
	 Physical and social recreation continue to play an important part in children' and teens wellbeing, particularly with the added social and educational pressures as children age. Outdoor recreation is proven to have additional benefits in this regard.
	 Consult with teens (surveys, focus groups, Teen Advisory Group etc.) before developing teen- oriented programming and spaces.
S	 Partner with school boards in consultation and engagement activities directed to teens.
Recommendations	 Offer programs or volunteer opportunities to teens where they can build their resume or obtain high school volunteer hours.
enc	 Expand teen non-sport and sport programming offerings at the introductory levels.
Ĕ	 Evaluate options to incentivize lifeguarding/instructing positions.
L OL	 Expand targeted aquatics recruitment efforts beyond students.
Red	 Expand children's programming at the introductory level in sports, physical games and activities, etc.
	 Look for opportunities to develop new, or move existing, programs to outdoor locations for all ages.

Adults



Figure Ex-5: Interest in young adult and adult programs (telephone survey)

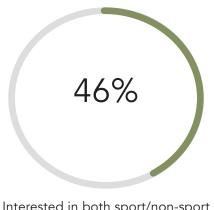
	 Sport and non-sport programming options for adults are provided by the Town, as well as by a number of private providers including gyms and fitness centres.
nary	 Interest/non-interest in new programs for adults (25-54) was almost evenly split in the telephone survey, but interest was much higher in the online survey. For young adults (18-24), both telephone and online survey responses were 'not applicable' for the majority (Figure Ex-5). In relation to other age groups, new programs for adults has high support.
Summary	 There are fewer culture/non-sport/general interest programs available to adults than fitness options, and this is an area to consider expanding.
	 Adult programming can face challenges in attendance due to, for example: competition with private providers (which is to be avoided), user fee/membership options that are unfavourable, little spare time, and intimidation of trying new activities/exercises
SL	 Improve branding and advertisement of adult programs, and include encouraging and inclusive messaging.
dation	 When implementing a new adult program, pilot it as a registered program as opposed to drop- in.
enc	 Expand both sport and non-sport weekend programming for adults.
Recommendations	 Attempt to align children's programming times with adult programs to facilitate participation of parents and caregivers.
Sec	 Expand non-sport programming for adults.
	 Pilot new adult programs using short-duration and workshop-style lessons.





_		
Summary	ry	 Seniors are well served by the Orangeville Seniors Centre, which offers approximately 30 programs including, sport, learning and social programs. In addition, the Town and Library offer a number of programs geared to seniors.
	mma	 The Seniors Centre programs are running at capacity and the Centre is looking to expand its space, or find new space to accommodate the demand
	Su	 Interest in seniors programs was low in the telephone and online surveys, relative to other population groups, which could the already substantial offerings available (Figure Ex-6).
		 Family/all-ages programming should be designed with seniors in mind
	suc	 The Town should partner with the Seniors Centre to support seniors programming, using available space in Town facilities and administered and organized by the Seniors Centre.
	Idatic	 Continue to provide aquafit classes and facilitate participation by making necessary changes to program schedules/facilities to improve age-friendliness
	Recommendations	 Ensure that "family/all-ages" events and programs are accessible and inclusive of seniors

Family/All-Ages



Interested in both sport/non-sport programs

Figure Ex-7: Interest in family/all-ages programs (telephone survey)

Summary	 Programming for families/all-ages in Orangeville is fairly limited, although families can participate in Town events which are discussed below in the events section There are also many opportunities in Town for families to engage in sport or non-sport recreation independently at parks, facilities, library, theatre, etc. Interest in family/all-ages programming was very high in the telephone and online survey relative to other groups (Figure Ex-7). Offering free or low-fee family/all-ages recreation addresses many health and well-being objectives discussed throughout this plan
Recommendations	 Expand sport and non-sport programming for families/all-ages Train staff and/or hire specialists to develop and implement programs that are suitable for different ages and different abilities to maximize the success of family/all-ages programs

Age	Non-Sport % (telephone)	Both Sport and Non-Sport % (telephone)	Non-Sport % (online)	Both Sport and Non-Sport % (online)
Preschool (0-5)	5%	36%	-	42%
Child (6-13)	5%	29%	-	70%
Teen (14-17)	4%	19%	-	36%
Adult (25-54)	11%	36%	8%	48%
Senior (65+)	10%	13%	6%	27%
Parent and Tot	8%	26%	9%	34%
Families/All Ages	16%	46%	6%	55%

Non-sport Programming

Table Ex-1: Interest in non-sport programming for various age groups (telephone and online surveys)

Non-sport Programming:

	 The Town provides some non-sport programming for the preschool, children, and teen age groups. The Library provides additional literacy-focused programs for preschoolers and families, and there is a range of art, music and dance programming provided by private entities in Town that serve all ages.
Summary	 Survey respondents indicated interest in more non-sport programming, particularly for the following age groups: preschool, children, adults, and family/all-ages (Table Ex-1).
Sum	 Non-sport programming options include, drama, visual arts, general interest/hobbies, gardening, cooking, baking, learning, etc.
	 These programs can be provided as short duration (e.g., 3-hour weekend) or weekly sessions. To test new programs, the Town could pilot a series of one-time sessions in various topics to assess interest, using registrations and post-workshop questionnaires to gauge participants interest in continuing with similar programs, and/or in new topic areas
tions	 Pilot new non-sport programming (particularly for adults, seniors, and family/all-ages) using a short duration model
Recommendations	 Actively pursue partnership opportunities with community organizations and businesses to develop and implement non-sport programming

Events

Reflecting the importance of these events to the community, both telephone and online surveys reported high attendance at the events: Christmas in the Park (73% telephone; 81% online), Blues and Jazz Festival (69%; 71%), Santa Claus Parade (68%; 69%), Rib fest (58%; 63%), Canada Day (35%; 38%), Family Day (26%; 23%).

_	Events can play an in	nportant role in	addressing	needs for	non-sport,	free/low o	cost and	all-ages/
	family programming.		C		,			Ū.

- All current Town-organized events are geared to all-ages/family, are non-sport-based, and most are free to attend
- Town events are well-attended. Council and staff agreed there is not a need to expand the number of events, but rather focus on further enhancing the existing events. If the Town decides to develop new events in future, some Council and staff felt that they should be tourism- generating.
- Tourism/visitor initiatives should be pursued with the County's involvement and support, to
 ensure available funding is directed to local efforts that benefit larger tourism objectives, and to
 integrate a regional perspective in planning, promoting and delivering these experiences
- Continue to work with the Dufferin County, and neighbouring municipalities and other partners to strategize, plan, and offer visitor-directed events.
- The Town should take the lead in determining, along with Dufferin County, Orangeville's tourism objectives with relevant public agencies, local volunteer groups, interested commercial operators, etc.
- Work with the Town's Economic Development and Culture Department and support efforts to create a variety of visitor packages.
- Work with the Town's Economic Development and Culture Department to improve/expand marketing of Town events.

Summary

Recommendations

Program Delivery:



Summary	 Partnerships allow for greater efficiency, less duplication, reduced costs, and continual community engagement by increasing the lines of communication between the Town, the community partners, and participants in programs. The Town currently partners with a number of organizations including Dufferin County, the Seniors Centre, CVC, Theatre Orangeville, sports clubs and others to deliver programs Existing partners/potential partners feel the Town should take a leadership role in partnerships
Recommendations	 Continue to actively seek out partnership opportunities with community businesses, organizations, and agencies interested in contributing to recreation programming The Town should take the lead in pursuing, formalizing, and managing programming partnerships Expand program evaluation and development practices to include focus groups with target populations (e.g. newcomers, low-income residents, at-risk residents, girls and women, teens, people with special needs etc.)

4.0 Facilities

The facilities assessment comprises a comprehensive, strategic approach to meeting current and future community needs. It treats both Alder Street Recreation Centre (Figure Ex-8) and Tony Rose Memorial Sports Centre as the primary indoor/outdoor community recreation hubs that will contribute to diversifying sport, recreation, arts and culture opportunities in Orangeville. These two primary hubs, and facilities in other locations throughout the Town, will play complementary roles in service provision. Facilities to be provided in community hubs over the terms of the plan are considered along with the potential for the Town to serve the regional and visitor markets. The following summarizes the facility assessments and recommendations.



Figure Ex-8: Alder Street Recreation Centre

Arenas

Recommendations Summary	 At 53 hours per week of prime time, all four ice pads in Orangeville are currently used to capacity.
	 The addition of a third 'traditional' pad and an 85' x 85' mini training/leisure pad to Alder Street Recreation Centre, along with the redistribution of use across the four pads at this location will accommodate the majority of current demand.
	- The three pads at Alder Street will accommodate demand for floor use during ice-out season.
	 New facilities at Alder Street provide an opportunity to optimize amenities currently lacking at Tony Rose for both ice and floor uses.
	 With three pads and at a population-based provision level, Orangeville will continue to be well supplied relative to reasonably comparable Ontario communities.
	 Population growth in Orangeville, along with population aging, indicate the possible need for one additional 'traditional' ice pad during the term of the Master Plan.
	 There is potential to intensify the use of the existing ice pads before considering adding a fourth to supply.
	 Actual demand for a fourth pad beyond 2030 will be a combination of the outcomes of redistributing ice uses at the two new pads at Alder Street and growth in subsequent demand.
	 Add the two new pads to Alder Street Recreation Centre and keep the existing four pads operating until use at Tony Rose can be relocated and redistributed to the Alder Street pads. When designing the new arena at Alder Street consult with organized users at Tony Rose to optimize replacement facilities and amenities for both floor and ice uses.
	 Remove B Rink at Tony Rose Memorial Sports Centre.
Recom	 Monitor use and confirm unmet demand for ice and floor time at all pads.

Aquatic Facilities

- The Tony Rose pool is largely supplementary to the aquatic facilities at Alder Street. This generates considerable below capacity use of Tony Rose, the level of which is insufficient to warrant its retention from a use perspective.
- An expanded, 8-lane lap pool at Alder Street will provide sufficient capacity to transfer Town
 programming that currently occurs at the Tony Rose pool.
- Organized community use by the Orangeville Otters and Dufferin Teamworks can also be accommodated at the new facility. The potential to provide additional pool time for the Orangeville Otters will depend on the approach to scheduling the club's training program.
- In addition to the lane pool, Alder Street aquatic facilities will include a reconfiguration/ expansion to retain the shallow leisure tank, and add a new therapeutic pool, and a splash/ waterplay area. These four components will meet requirements for a full range in community aquatic programs and activities with state-of-the-art facilities (Figure Ex-9).
- The Alder Street aquatic facilities will be sufficient to meet community needs to the end of the Plan's term.
- With one community pool and at a population-based provision level, Orangeville will continue to be well supplied relative to reasonably comparable Ontario communities.
- Expand the existing 6-lane lap pool at Alder Street Recreation Centre to an 8-lane facility. Remove the waterslide and reconfigure/expand this area to retain the existing leisure tank, and accommodate the therapy pool and aquatic play area. When designing the new aquatic facilities consult with organized users to optimize potential use of the new lane pool.
- Remove the 6-lane pool from the Tony Rose Memorial Sports Complex.
- Monitor use and confirm unmet demand for pool time.

Summary

Recommendations

Dedicated and Multi-purpose Program Spaces

Repurposing Tony Rose

- Repurposing Tony Rose A Rink as a dry floor field house could provide new indoor space to support diversify sport/recreation opportunities.
- A wide range of uses can be accommodated in a dry floor field house. In Orangeville, the potential to repurpose Tony Rose A Rink to fulfill this function will also depend on: costs to repurpose the building and to ensure its effective operation over time as a year-round indoor recreation space; approaches to meeting future requirements for playing fields; balancing multi-purpose objectives against the potential for conflicting demand/uses when attempting to accommodate many various programs and activities; coordinating the function of multi-purpose spaces to be provided here and at Alder Street.

Consolidating the Library

- The Town of Orangeville library requires expansion to meet current standards and to be able to achieve an evolving role for libraries.
- The main Orangeville branch is a heritage Carnegie library, which is limited in the extent to which it can accommodate required improvements, even with significant capital investment.
- Co-locating libraries with community recreation facilities create synergies in service use, with both 'sides' of the complex benefiting from the resulting increased traffic.
- Co-located municipal recreation and library facilities can better facilitate program/service coordination and collective efforts in provision.

Repurposing Humber College Space

- The space occupied by Humber College will be vacated in 2021, providing an opportunity for reconfiguration to meet community need for a variety of programming and social spaces, while incorporating existing spaces in its design.
- Consolidate the main and branch libraries on the ground floor of the proposed redeveloped Alder Recreation Centre, to comprise between 14,000 and 16,000 square feet including program space. The reconfiguration of Humber College space in terms of the type and design of spaces and their intended use(s) should coordinate and reflect the different programming objectives of the Town and the Library (Figure Ex-9).
- Assess feasibility of repurposing A Rink to indoor fieldhouse/gym. Upon complete transfer of use and full operation of Alder Street, redevelop the Tony Rose Centre. This will include removing the pool and B Rink, and the possible addition of arts programming space.
- Consider optional uses for the vacated main library building including multi-purpose program space, satellite pick-up/drop-off library, and a black box theatre.

Summary



Orangeville Recreation & Parks Master Plan



Figure Ex-9: Potential conceptual reconfiguration of Alder Community Centre

Dedicated Community Arts Centre

Summary	 As established in the 2014 Municipal Cultural Plan, there is a lack of space for arts programming and development in Orangeville and ongoing interest in a dedicated cultural centre.
	 Whether a local or regional approach to providing an all-arts inclusive cultural centre is appropriate, community arts programs and activities can be met to some degree in the interim through integration of space in facility redevelopment/repurposing, and continuing to access existing municipal and community facilities for this purpose. This will support an enhanced cultural program role for both the municipality and the Library.
	 Orangeville is a prominent centre for the performing arts, and there is interest providing additional facilities to grow this sector. An interim solution to a dedicated cultural centre is the provision of a simple black box theatre.
Recommendations	 Incorporate the provision of arts and culture program/activity space in the redevelopment of Alder Recreation Centre, coordinating the municipal and library 'sides' of design and development.
	 Provide a simple black box theatre in one of three potential locations: a repurposed vacated main library, a component of the Alder Recreation Centre development, or as part of the Tony Rose Sports Centre redevelopment.
	 Prepare a feasibility study and business plan for a dedicated arts and culture facility. The scope of the study should be based on a determination of the potential to collaborate with other municipalities in its provision.

Ball Diamonds

Summary

Recommendations

 Town scheduling and user group responses to the survey show that, with a few exceptions, municipal diamonds are at capacity. This is particularly true of facilities used by minor ball.
 One additional diamond is needed now to serve minor ball in Peewee and older divisions. Current need, therefore, totals the equivalent of 14 unlit diamonds (including the addition of one to accommodate minor ball), which translates into a population-based provision ratio of 1:2,087 for planning purposes or an additional three diamonds to the end of the Plan's term.
 Consider locating one of these diamonds at Rotary Park for adult slo-pitch, upon confirmation of need.
 Ongoing monitoring beyond this point will establish the need for two more diamonds to the end of the Plan's term, one of which could be provided by lighting the Rotary Park diamond.
 Suggested improvements at minor ballparks such as adding batting cages for practice could free up more time on diamonds.
 In comparison to other communities, Orangeville is now, and will continue to be, well supplied with diamonds.
 Light large diamond at Springbrook Park, which is the home of the OHMBA and will provide the equivalent of one additional diamond. This initiative should be based on an agreement with the Conseil Scolaire Viamonde guaranteeing the Town continued access to this park through acquisition or a long-term lease covering the lifecycle of capital improvements.
- Consider need for batting cages at fields used by minor baseball to free up diamond time.
 Collaborate with OHMBA to confirm costs, and prepare an improvement program and shared financing agreement to implement needed upgrades.
 Anticipate the need for the equivalent of three new unlit diamonds to be provided beyond lighting the Springbrook diamond.
 Upon confirmation of demand for an additional diamond to accommodate adult slo-pitch, provide a new diamond. Consider locating it at Rotary Park.
- Consider lighting the diamond in Rotary Park to add the equivalent of a second diamond.
 Monitor use and confirm unmet demand for ball diamond time, and assess potential to add a third diamond to serve Town-generated demand as part of a partnership-based regional field complex.
third diamond to serve Town-generated demand as part of a partnership-based regional field
third diamond to serve Town-generated demand as part of a partnership-based regional field

Soccer and Lacrosse Fields

Soccer

- Based on information collected for the Master Plan assessment, there is no apparent reason the additional requested hours on soccer fields cannot be accommodated now, and fields are not being used to any great extent for lacrosse.
- Judging by the number of school fields and hours used at these locations, it is likely that a considerable amount of soccer league activity occurs on school property. Municipal fields, therefore, are accommodating only a portion of this use.
- Assuming school facilities continue to contribute to meeting demand for soccer, the equivalent of 8 unlit fields are required to the end of the Master Plan's term. This represents a provision level of 1:4,427. With the loss of the Alder Parklands field municipal fields will be reduced from 11 to 10 (unlit equivalents).
- Broader trends suggest the rapid growth in soccer participation in earlier decades will not be a factor in facility demand for the foreseeable future, and reversing trends may result in an oversupply of fields in some communities.
- Existing fields, therefore, should be able to accommodate soccer demand into the years beyond 2030, assuming school fields remain available for community use.
- Should Rotary Park field be redeveloped as part of a baseball 'hub', the potential addition of a lit artificial turf field to accommodate lacrosse could provide some additional capacity for soccer, if needed.

Lacrosse

- The long-standing presence and strength of the Orangeville Northmen suggests it would be appropriate to provide lacrosse with regulation fields within Town. The 2015 Parks Master Plan recommended investigating converting a natural turf soccer field to a lit multi-use artificial turf field through a feasibility study/business plan, including the potential to enclose the field for year-round use. With no regulation fields in the existing supply, starting with an artificial turf facility is a reasonable option.
- A new artificial turf field will be of interest to both lacrosse and soccer groups. At the same time, the rationale for providing a new field is to initiate a Town-based 'home' for Orangeville Northmen with a regulation field. While designing a new field to also accommodate soccer, therefore, it may be necessary in the interests of equity to provide lacrosse with the largest share of total hours. All uses should be allocated by rules that optimize the use of the facility.
- From a community recreation hub perspective, the best location for an artificial turf field may be Tony Rose either on the Sports Centre site or in Murray's Mountain Park.
- A second field could be added with the intention of making Tony Rose a lacrosse centre, and may require a formal agreement with the UGDSS.
- A regional-serving field complex that provides fields in numbers beyond this for soccer and/ or lacrosse and whether natural or artificial turf - should only be considered in partnership with other area municipalities.

S
<u> </u>
0
.≚
· • •
ά.
- <u>-</u>
<u> </u>
Ð
<u> </u>
7
0
<u> </u>
0
()
~
<u>r</u>

- F	Prepare a business case to provide a seasonally or permanently covered artificial turf field in
C	Drangeville to support both lacrosse and soccer, with an emphasis on the former to initiate
Т	own-based lacrosse activity. Repurposing Tony Rose A Rink should provide more indoor time
f	or soccer.

- Develop an artificial turf lacrosse field as part of a Tony Rose recreation hub, either on the Sports Centre site or in Murray's Mountain Park.
- Add a second artificial turf field (upon confirmation of demand) at the Tony Rose hub, which may require a formal agreement with the UGDSS
- Monitor use and confirm unmet demand for field time to add a second artificial turf field.
- A regional-serving field complex that provides fields in numbers beyond those required for community use - for soccer and/or lacrosse and whether natural or artificial turf - should only be considered in partnership with other area municipalities.

Tennis and Pickleball Courts

- The Orangeville Tennis Club reported need for 2 to 4 more courts at Rotary Park for casual use by members, a shaded seating area near the clubhouse, and improvements to existing court surfaces and fencing.
- While broader trends indicate a resurgence in tennis participation, local participation in recent years has fluctuated.
- As a cursory indicator, comparative provision levels suggest that Orangeville may be undersupplied with municipal tennis courts.
- The need for additional tennis courts, therefore, needs to be confirmed by monitoring use and confirming unmet demand.
- Pickleball courts should be added to the supply of facilities in Orangeville, to meet demand for this rapidly growing court sport.
- Town investment in courts operated by not-for-profit community clubs should ensure facilities are also available to non-club members for casual use and that programs are in line with municipal objectives (e.g., introductory programming, serving children/youth, etc.).
- Consider lining the existing single tennis court in Idyllwilde Park for pickleball and monitor use.
- Institute tennis court monitoring to establish demand for additional courts.
- Assess the condition of the courts to determine and implement needed upgrades and opportunities to integrate shade and seating on the site. This work should be done in such a way as to anticipate the possible court expansion, if implemented as a separate project.
- Add two more tennis courts and eight pickleball courts (equivalent footprint to two tennis courts) at Rotary Park.
- Lease agreements with organized not-for-profit clubs should be reviewed/renewed to ensure time is provided for non-members' casual use and that programming addresses municipal objectives.
- Monitor use and track unmet demand for court time on both tennis and pickleball courts, for possible additions to supply post-2030.

Location and Timing of Development

The following table (Table Ex-2) organizes the facility recommendations to serve the Town of Orangeville to 2030 into proposed recreation hubs, and Table Ex-3 shows potential phasing of the developments. As discussed in the assessments, it assumes demand is confirmed for community facilities beyond those to be provided through currently proposed redevelopments.

	Indoor	Outdoor	
Primary Hubs			
Alder Recreation Centre	 aquatic centre: 8-lane lap, leisure, and therapeutic pools; water play area arenas: 3 'traditional' pads and one 85' x 85' leisure pad warm/cold walking track main library multi-purpose program spaces 		
Tony Rose Centre	 indoor fieldhouse/gym black box theatre (optional location) 	 lacrosse/soccer hub: 2 lit artificial turf fields, seasonally or permanently domed 	
Secondary Hubs			
Springbrook Park		 minor baseball hub: light diamond now 	
ldyllwilde/Rotary Parks		 adult ball hub: add 1 diamond (repurpose Rotary soccer field) court sports hub: add 2 tennis and 8 pickleball courts 	

Table Ex-2: Proposed recreation hubs

Phase 1: Facility Changes at Alder Street Recreation Centre (short-term)	Phase 2: Facility Changes at Tony Rose Memorial Sports Centre (medium term)	Phase 3: Assess Feasibility for Regional-Serving Community Hubs (long-term)
 expand existing 6-lane lap pool to an 8-lane facility 	 remove 6-lane pool 	 2nd community pool
 replace existing single wet slide with indoor spray pad and water play structure aquatic play space 		
 add therapeutic pool 		
– add a third 185' x 85' ice pad	– remove B Rink	- 4th traditional ice pad
– add a 85' x 85' mini training/leisure pad	 repurpose A Rink to indoor fieldhouse/gym 	 replace field house with double or triple gym
 consolidate library on main floor with 14,000 to 16,000 square feet, including program space 	 repurpose main branch as multi-purpose black box theatre and amenities (optional location) 	
 replace existing cold walking track with warm/cold walking path throughout entire second floor 		
 re-purpose vacated Humber College space (2021) for programming, large banquet, meeting, office and other multipurpose uses multi-purpose black box theatre 	 multi-purpose black box theatre and amenities (optional location) 	 arts and culture centre
and amenities (optional location)		
 parking lot expansion and resurfacing, including construction of a new parking space to the east to serve Twisters Gymnastics and accessible entrance to the aquatics centre 		
	 2 artificial lit lacrosse/soccer fields, with seasonal or permanent domes 	athletic field complexball diamond complex
	 office, meeting, storage space for organized users 	

 and Orangeville's limited land base for significant facility development. The Town of Orangeville should initiate discussions with all municipalities in the regional market to identify interest in indoor and outdoor joint hub options and in commissioning detailed 	0	9
 municipal gym. An arts and culture centre would likely (although not necessarily) comprise a second, separate indoor facility. Field complexes for ball and lacrosse/soccer fields could comprise one or more outdoor complexes. Some might combine both indoor and outdoor facilities. A third 'phase' of facility planning focuses on potential joint efforts between Orangeville and other municipalities in the regional market to determine the feasibility of developing one or more regional-serving community recreation hubs (Table Ex-3) Planning for regional serving hubs anticipates inter-municipal travel to access recreation services and Orangeville's limited land base for significant facility development. The Town of Orangeville should initiate discussions with all municipalities in the regional market to identify interest in indoor and outdoor joint hub options and in commissioning detailed 		
 Other multicipalities in the regional market to determine the reasibility of developing one of more regional-serving community recreation hubs (Table Ex-3) Planning for regional serving hubs anticipates inter-municipal travel to access recreation services and Orangeville's limited land base for significant facility development. The Town of Orangeville should initiate discussions with all municipalities in the regional market to identify interest in indoor and outdoor joint hub options and in commissioning detailed 	ımary	municipal gym. An arts and culture centre would likely (although not necessarily) comprise a second, separate indoor facility. Field complexes for ball and lacrosse/soccer fields could comprise one or more outdoor complexes. Some might combine both indoor and outdoor
 and Orangeville's limited land base for significant facility development. The Town of Orangeville should initiate discussions with all municipalities in the regional market to identify interest in indoor and outdoor joint hub options and in commissioning detailed 	Sum	other municipalities in the regional market to determine the feasibility of developing one or
to identify interest in indoor and outdoor joint hub options and in commissioning detailed		
Recommend	Recommendations	to identify interest in indoor and outdoor joint hub options and in commissioning detailed

Regional Serving Recreation Hubs

Table Ex-3: Potential Phase 3 Planning for Regional-serving Community Hubs

The table to the left presents proposed changes at Alder Recreation Centre, Tony Rose Memorial Sports Centre, towards a Regional Hub, in sequential phases, to illustrate how existing facilities/services will continue to operate to the extent possible during transitions.

Regional Serving Facilities

- The current population base for the regional market for recreation services is 67,535 including the Town. It is anticipated to grow to approximately 85,500 by 2031.
- Orangeville's projected 2031 population of 36,490 represents the build-out total. Beyond that point, new residents in surrounding communities will be the primary source of demand for access to recreation services - both in their own communities and in the Town.
- High level projections of recreation facility needs based solely on total regional population figures indicate need for the following additional facilities: 2 traditional ice pads, 2 community pools, between 7 and 9 ball diamonds, and between 2 and 4 soccer fields.
- Future facility plans of other municipalities in the region do not reflect this level of provision, either individually or collectively.
- Readily available plans, studies and budgetary commitments of other municipalities make provisions that will have implications for facility supply in the Orangeville in areas where the Town now functions, or may in future function, as a regional service centre.
- The temporally aligned nature of all the plans of all of these municipalities suggests an opportunity to begin participation in regional service planning.
- A collaborative, regional approach to providing an all-arts inclusive cultural centre might be an appropriate approach to provision.
- The Town of Orangeville should initiate discussions with all municipalities in the regional market to develop a collaborative approach to joint facility planning and provision, where appropriate and feasible.
- The Town should consider approaching other municipalities in the regional market to jointly prepare a feasibility study for developing a regional-serving arts and cultural centre.
- Prepare a feasibility study and business plan for a dedicated arts and cultural facility. The scope
 of the study should be based on a determination of the potential to collaborate with other
 municipalities in its provision.

Summary	 Competitive facilities for regional and larger sanctioned events represent significant capital and ongoing operating investment above and beyond those required for community-serving facilities. The decision to provide facilities that serve as competitive venues for elite sports should be based on formal policy that: a) recognizes these services as supplementary to its mandate for community recreation; b) requires confirmation of current need and future sustainability of their primary function as competitive venues in the form of a detailed business plan, prepared by the proponents of facility development.
Recommendations	 The Town should only provide facilities for elite sports if supported by economic development policy related to sport tourism and confirmation of a market for facilities that will be supported primarily by competitive events

Municipal Provision of Competitive Sports Facilities

5.0 Parks

Orangeville has approximately 49 hectares of parkland, spread over 35 parks. Playing fields and playgrounds on school properties provide additional park space. The Island Lake Conservation Area in the Town of Mono, on the border with Orangeville, provides 332 ha of natural space and is used by many residents. The Town also has over 20 km of multi-use trails connecting various parks and neighbourhoods. In addition to sports fields, park features include 26 playgrounds, two splash pads, one bike skills park, one skateboard park, 6 tennis courts, and a variety of open spaces for enjoying active or passive activities. Figure Ex-12 on the following pages shows the locations and features of each Orangeville park.

The random and online resident household surveys revealed that parks are well-used by residents, with three quarters (76%) of telephone respondents, and 90% of online respondents visiting parks for unstructured activities (Figure Ex-10). For those who do not visits parks, the most common reasons included lack of time/too busy, not interested, not aware of locations/what's offered, insufficient variety for different ages, and lack of amenities.

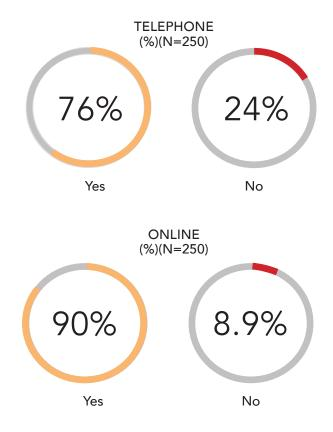


Figure Ex-10: Percent of residents who visit Town parks for unstructured activities

Orangeville offers a total of 1.8 hectares of parkland per 1,000 people. Through a comparative analysis of similar municipalities, it was determined that on average, park provision is approximately 4.24 ha/1,000 people, with Orangeville providing the least (along with Orillia (also 1.8 ha, and Bradford close with 2.0ha/1,000 people) (Figure Ex-11). The comparative analysis in Appendix C has a detailed discussion of these numbers and how they were obtained.

Orangeville total park provision	1.8 ha/1,000 people
Average total park provision	4.24 ha/1,000 people
	ares of parkland per Orangeville and on om the comparative

Understanding the distribution of parks across the Town is important to ensuring residents are provided a reasonable level of access to parks, and their associated amenities. In line with best practices, we have based our assessments with the assumption that ideally, all residents should be within a 5-minute walk (400 metres) to a park. Figure Ex-13 shows the 400 metreradius around each park.

The map shows that, for the most part, the Town is well served by parks in terms of geographic distribution and access. Key areas that appear to be underserved include:

- north of Broadway, along First Street: the gap would be hard to address without purchasing land, demolishing what is existing and creating a new park. Given the density of parks just south and north-east, that would not be warranted.
- Parkview Drive: residents there have access to the fields and playgrounds at Parkinson Centennial School and Ecole Quatre-Rivieres as well, but school radii are not shown on this map.
- Spencer-Sandringham area: residents in this area are further outside the boundary of nearby parks, and the commercial/industrial area north-east of the neighbourhood further separates them from other parks.

The following summarizes the parks assessments and recommendations.

LEGEND

(1) Alder Parklands P 🕥 🕘 Idyllwilde Park 🛛 🕼 吞 P 3 Rotary Park 🥠 🕾 P 🐠 🔇 4 Fendley Park 🥼 🕾 P 🕼 🔇 5 Harvey Curry/Everyday Kids Park 🕼 🕾 P 🕼 🔇 🌀 Kay Cee Gardens 🕖 吞 🚺 7 Orangeville Lions Club Sports Park 🕼 🛱 P 🐠 🛞 Murray's Mountain Park 🕼 吞 嵠 9 Off-leash Dog Park A (10) Princess of Wales Park (10)(1) Springbrook Park 🕾 P 12 Erindale Park 🕖 吞 13 Kin Family Park (14) Mother Teresa Park 🕼 🕾 15 Myr Morrow Park 🕼 🚗 (16) Rebecca Hills Park 🅼 开 1 Ryan Meadows Park 🕼 吞 (18) Dragonfly Park A(19) Island Court Parkette 开 20 Young Court Parkette 开 (21) PH 9/10 Park 🕼 吞 22 Parkinson Park 🕼 🕾 (23) Alexandra Park A24 Bennett Street Park 🛧 25 Cedarstone Park 🕼 🚗 🙆 Credit Lake Park 🕼 (27) Haley/Morrow Cres. Parkette 🕼 🚗 (28) Karen Court Park 29 Maywood Park 🕼 吞 (30) Mill Street Park 🕾 P (31) Railway Parkette 开 (32) Ridgewood Park (1) (32) 33 Tweedy Parkette 🕼 吞 34) Village Green Park 🥼 吞 (35) Walsh Crescent Park 🕼 开





		1000	Meters
0	250	500	1,000

LEGEND

- 1 Alder Parklands
- 2 Idyllwilde Park
- 3 Rotary Park
- (4) Fendley Park
- 5 Harvey Curry/Every Kids Park
- 6 Kay Cee Gardens
- 7 Orangeville Lions Club Sports Park

(32)

(13)

7

(20)

(17)

(22)

(33)

(1)

(10)

(24)

4

(27)

- (8) Murray's Mountain Park
- 9 Off-leash Dog Park
- (10) Princess of Wales Park Springbrook
- (11) Park
- (12) Erindale Park
- (13) Kin Family Park
- (14) Mother Teresa Park
- 15 Myr Morrow Park
- 16 Rebecca Hills Park
- 17 Ryan Meadows Park
- 18 Dragonfly Park
- (19) Island Court Parkette
- 20 Young Court Parkette
- (21) PH 9/10 Park
- (22) Parkinson Park
- 23 Alexandra Park
- 24) Bennett Street Park
- 25 Cedarstone Park
- (26) Credit Lake Park
- (27) Haley/Morrow Cres. Parkette
- (28) Karen Court Park
- 29 Maywood Park
- (30) Mill Street Park
- (31) Railway Parkette
- 32) Ridgewood Park
- (33) Tweedy Parkette
- 34) Village Green Park
- 35 Walsh Crescent Park



General Park Considerations

- Considerations that are applicable to all, or multiple (depending on suitability) parks include accessibility, naturalization, tree canopy coverage, native edible plants and trees, community gardens, outdoor programming at parks, and pop-up park equipment.
- Parks need to be upgraded over time to address accessibility and AODA requirements regarding: safe and accessible paths of travel through parks, with connections to amenities, seating, playground equipment and safety surface, pavement surface/path of travel, and adequate shade.
- Naturalization is an important strategy for improving ecosystem health, and in turn, building climate change resilience. Some residents interpret naturalized landscapes as messy and unkempt. Establishing naturalized spaces can require more staff resources in the early stages, however, over time they require less maintenance and resources than mowed fields.
- The Town is taking action to increase the tree canopy to 40% by 2040, (from a current estimated 30%), as outlined in the recently adopted Municipal Tree Canopy Policy. During consultations, comments were received requesting the Town to protect mature trees, and not remove them for park redesigns/upgrades.
- Providing and/or supporting edible plantings (Figure Ex-14) and community gardens helps improve food security and community wellbeing, and is in-line with directions from the Orangeville SNAP. Potential partners for these projects include the food bank, County Public Health, School Boards, and other community groups.
- It is recommended in the Programs section to move programs outdoors when possible. In order to host programs, a park should have at minimum, adequate parking, shade, water source, washrooms, and seating.
- Pop-up parks (Figure Ex-15) are gaining in popularity, as a way to bring new activities and play equipment to residents around the community, rather than committing it to one location. Popup park equipment can also enable outdoor programming initiatives.



Figure Ex-14: Planter in Strathcona County



Figure Ex-15: Calgary Mobile Adventure Playground

Summary

 Meet minimum AODA accessibility standards for all new Town parks and major park renovations.
 Develop a strategy and begin to implement improvements to existing parks to achieve AODA compliance by the end of the term of this Plan (2030).
 Implement naturalization grooming practices in parks and open space areas.
 Select new sites, and implement naturalization. Site selection and design should be done in consultation with parks maintenance staff and the community.
 Protect mature trees when possible when upgrading and maintaining existing parks
 Continue to work towards Municipal Tree Canopy target of 40%.
 Pilot edible gardens by replacing already existing Town-owned and maintained annual ornamental gardens with vegetable gardens.
 Support the planting of fruit and nut trees on municipal land by community groups.
 Investigate the suitability of developing community gardens at Alder and Tony Rose to facilitate food-related programs.
 Work with Sustainable Orangeville, the Orangeville Food Bank, and Dufferin County to expand community gardens in Orangeville.
- Work with programming staff to assess the suitability of parks for hosting outdoor programs.
 If it is determined to be necessary, improve and/or expand park amenities required to support outdoor programming.
 Consider the potential to establish agreements with relevant school boards for access to indoor amenities to support programs at adjacent park sites.
 Introduce mobile play equipment at parks and other locations.

Existing Parks

The following pages review existing parks to be updated, improved, and/or re-designed.

Rebecca Hills Park

Rebecca Hills Park (Figure Ex-16) is located in the Rolling Hills neighbourhood, which is separated from the rest of the Town by both Highway 10 and Highway 9. It is a neighbourhood of approximately 700 – 1,000 people, served primarily by this park. The park includes a playground, a half-court paved surface with one basketball net, benches, trees, and an open field.

Residents in the Rolling Hills neighbourhood need to drive to access other parks in the Town, and the distance to these and major streets bounding the neighbourhood precludes their children from walking or cycling to other parks. Given their reliance on Rebecca Hills Park, therefore, the Town should consider expanding and improving its amenities to better serve the local population





Figure Ex-16: Backstop and basketball net at Rebecca Hills Park

Myr Morrow Park

Myr Morrow Park is located in the southeast area of Orangeville. It is bounded on all sides by houses, and is accessible through footpaths in between houses on the north and south ends. The park has a large open field, a playground, and a full sized basketball court with two nets. However, this court is in very poor shape (see Figure Ex-17).

The basketball court at Myr Morrow Park is in disrepair, and community consultations indicated interest in upgrading the court to facilitate use by residents and Orangeville Hawks Basketball.



Figure Ex-17: Basketball court at Myr Morrow Park

Rotary/Idyllwilde Park

Rotary and Idyllwilde Parks are a focal point in the Town, and many of those consulted think changes and improvements are needed. Ideas for improvements or redesign ranged from upgrading amenities such as washrooms, spectator seating, and the pavilion; adding fields or diamonds to facilitate tournament play; or removing sport fields altogether and transforming the park to a Town hub with outdoor event space, a splash pad, and a skating trail throughout (Figure Ex-18).




Figure Ex-18: Proposed skating trail in Rotary Park. Phase 1 (top) and Phase 2 (bottom).

LEGEND

- (1 EXISTING BASEBALL DIAMONDS
- PROPOSED SKATING
- (3 EXISTING TRAIL
- PAVED SKATE TRAIL
 ENTRANCE
- 5 SHELTER
- 6 EXISTING PARKING
- C EXISTING SOCCER

Lions Club Sports Park

The Lions Club Sports Park has a playground, three soccer fields (2 minor and 1 major), and a multi-sport court that converts to a skating rink in winter. Consultations indicated a desire for improved and expanded playground equipment including preschool structures, and baby swings (Figure Ex-19).





Figure Ex-19: Minor soccer fields (top) and play structure (fenced off due to COVID-19, bottom) at Lions Club Sports Park

Tony Rose Precinct

The facilities section recommends options for repurposing the Tony Rose facility and surrounding lands (Figure Ex-20; Murray's Mountain, Princess Elizabeth Public School and Orangeville District Secondary School, in partnership with the school board), as a Town lacrosse and recreation hub.

In addition, this location would be ideal to pilot a Town-provided and operated edible garden and/or additional community garden site, as many residents already visit the location to attend programs at Tony Rose.



Figure Ex-20: Proposed Tony Rose Precinct

Alexandra Park

Alexandra Park is located downtown directly behind Town Hall on 2nd Street. The park has a Cenotaph, Veterans Memorial, mature trees, a gazebo, and is often used to host events, such as the Blues and Jazz Festival. However, it is not ideally suited for this purpose due to:

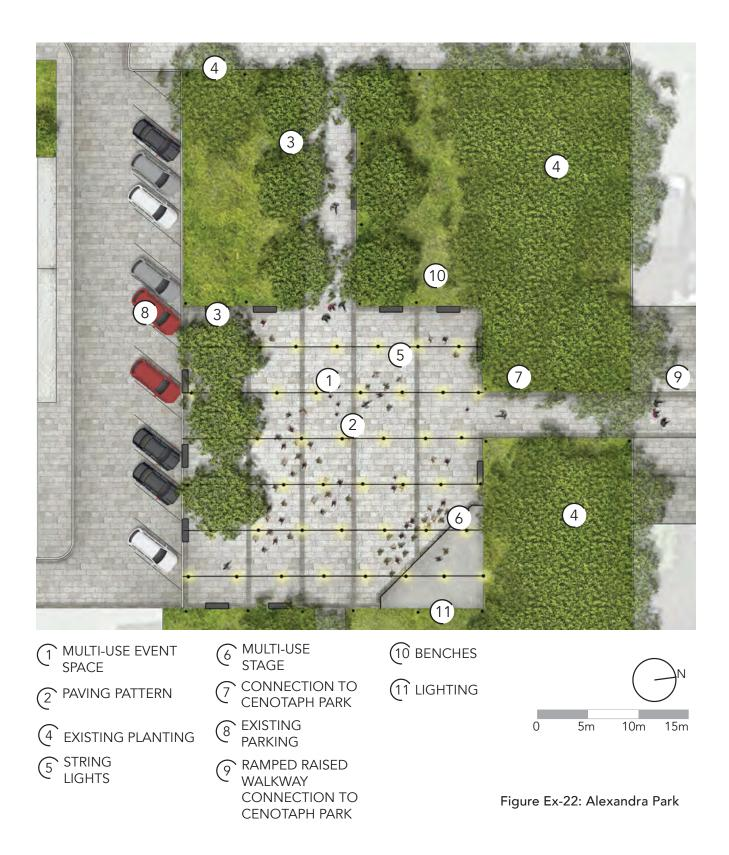
- soil compaction and subsequent grass death due to heavy foot traffic
- limited space/capacity for events
- some residents expressed concern that holding these large events around the war memorial is disrespectful. Staff also need to erect pylons and barricades

around the cenotaph during events, creating additional work and further reducing the usable space of the park

Proposed changes are shown Ex-21 and 22.



Figure Ex-21: Conceptual view of Alexandra Park as an event space



Existing Parks

- In consultation with neighbourhood residents, redesign and upgrade Rebecca Hills Park.
- In consultation with neighbourhood residents, and Orangeville Hawks Basketball, upgrade the basketball court and associated amenities at Myr Morrow Park.
- Upgrade the washrooms, pavilion, and spectator seating to support tournament play at Rotary/ Idyllwilde.
- Undertake a full design process including community consultation to assess feasibility of a skate trail throughout Rotary park.
- Undertake a full design process, including community consultation, to assess the suitability of adding new features to Lions Park.
- Implement a Town-provided and operated edible garden pilot project and/or additional community garden plots on the Tony Rose site.
- Develop a plan and transform Alexandra Park into a civic space for hosting gatherings and special events, as part of the Downtown Event Precinct.

New Parks

The following pages provide an overview of proposed new parks in Orangeville.

Downtown Event Precinct

Figures Ex-23, 24, and 25 show concept designs of an event precinct in the downtown. It has three main sites (Multi-use Parking/Event Space/Farmers' Market, Alexandra Park, and Cenotaph Park), all of which are connected by special paving to delineate the event precinct area. Each site can be used alone or, for larger events, Broadway and 2nd Street can be closed to create a single contiguous space. Together, they work on a gradient from busier, louder uses (at the Event Space), to quiet, restful uses (at the new Cenotaph Park), with Alexandra Park being a transition space connecting the two. This design is a suggested concept only, and further assessment and community consultation should be undertaken to plan the event precinct and its components. Figure Ex-23 shows the event space layout from above during a farmers market, Ex-24 shows the space being used for parking, and Ex-25 shows the entire proposed Event Precinct.





Figure Ex-23: Event Space - Farmers Market

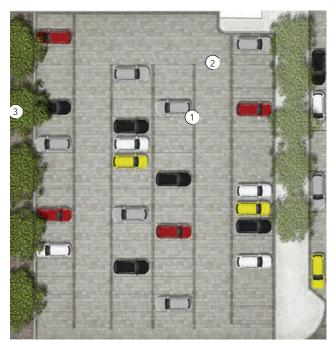


Figure Ex-24: Event Space - used for parking outside of event times



Figure Ex-25: Downtown Event Precinct



Multi-Use Parking and Event Space

As discussed previously, there is currently a lack of flexible space for hosting special events and festivals in the Town (concerts, farmers markets, celebrations, etc.). The existing municipal parking lot on the south side of Broadway (0.35 ha, 120 spaces) is the ideal site for an event space due to its central downtown location across from Town Hall. Figure Ex-26 shows the space as it could look during a farmer's market.





Figure Ex-26: Conceptual view of multi-use parking and event space

Cenotaph Park

The Town owns an underdeveloped parcel of land (approximately 0.1 ha) on the north side of Alexandra Park, on First Avenue. This parcel could be developed as a dedicated space for visitor to pay their respects to veterans and fallen soldiers, with the relocation of the cenotaph, Veterans' Memorial and other artifacts and interpretive features (Figure Ex-27). The park design should be developed in consultation with the community and veterans' groups. The Cenotaph Park will provide a connection to Alexandra Park and form part of a larger precinct plan for the area, with the Cenotaph Park acting as a quiet, contemplative space (Figure Ex-28). As part of the greater precinct plan, the park would be an integrated piece of the area, using similar style and materials.





Figure Ex-27: Conceptual view of new Cenotaph Park



Figure Ex-28: Cenotaph Park concept plan (top) and elevation (bottom)





Downtown Streetscape

Given the lack of space for new parks in Town, enhancements to the downtown streetscape can be made such that the public realm acts like a park, or public space. This can be achieved along Broadway by adding enhanced planting, seating, lighting, and other gathering spaces (Figures Ex-29, 30, 31). In addition, the medians along Broadway can be designed to address some challenges identified in the previous Downtown Destination Assessment by Roger Brooks, and at the same time add to the public realm by:

- Removing existing trees in the east and west medians, to improve sightlines across Broadway and visibility of businesses, and addressing tree health issues due to limited soil availability for mature trees
- Introducing additional perennial planting of greater variety for seasonal interest
- Improving pedestrian safety, comfort and space on the medians





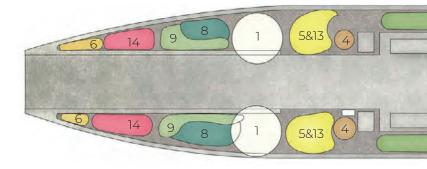




Figure Ex-29: Elevation of existing median planting



Figure Ex-30: Elevation of proposed median planting

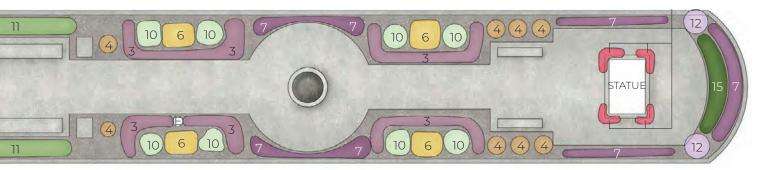


Figure Ex-31: Proposed median planting plan

Storm Water Management Ponds (SWM Ponds)

Many municipalities combine SWM ponds with parkland. For example, Lake Aquitaine in Mississauga is a very large pond integrated into a park and trail system. It has a dock for fishing, and a playground, splash pad and community centre on its banks.

An inventory and assessment of stormwater ponds in Orangeville is beyond the scope of the Master Plan. However, an opportunity to explore the possibility of further developing a park around two stormwater ponds exists in the Spencer-Sandringham area. This area was noted in consultations as being in need of a park, and the map in Figure Ex-13 demonstrates that portions of the neighbourhood are beyond a 400-metre walk to a park.

The pond on Buckingham street is within a very large naturalized area that is fenced from Althorp Drive to Northampton Street, with no public access (Figure Ex-32).

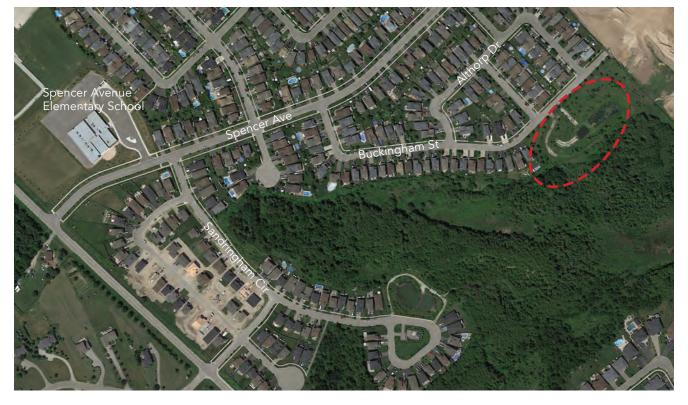


Figure Ex-32: Buckingham Street storm water management pond

Off-Leash Dog Park #2

There is a growing expectation in municipalities by both dog owners and non-dog owners that leash free areas be provided to allow safe areas for people to run their dogs without conflict with other park uses. This was reflected in the consultations for this Plan, as many suggested the need for a second off-leash dog park. The location of a second off-leash dog park should be determined in consultation with the community. Key features to consider in the development of off-leash areas include:

- Proper surfacing with sub drainage to balance maintenance requirements with user experience
- Double gated entry
- Adequate fence height
- Small dog area
- Dog drinking fountain
- Seating
- Shade

The Town could consider partnering with other public/private landholders to locate a second dog park (Figure Ex-33), or assess spaces at Town parks (Figure Ex-34).



Figure Ex-33: Orangeville Hydro open field for potential off-leash dog park



Figure Ex-34: Potential off-leash dog park area at Princess of Wales Park

The Humberlands

The Humberlands are a Town-owned parcel of undeveloped land in the northwest portion of Town, on the border of the Township of Amaranth. The site is ideal for the development of a naturalized linear park along the ravine with walking trails, benches, signage and a playground, that connects the surrounding neighbourhoods. There is an existing pond and trail (Figure Ex-35), but the proposed park would expand on this, extending from Hansen Boulevard and County Road 16 in the south, to Ridgewoods Park in the North, with a connection to Kin Family Park/Credit Meadows Elementary School to the east.



Figure Ex-35: Existing pond and trail in the Humberlands.

New Parks

- Create a new Cenotaph Park on First Avenue, with the cenotaph, Veterans' Memorial, and other artifacts and interpretive features transferred from Alexandra Park.
- Create a Multi-purpose Event Space on the north half of the municipal parking lot on Broadway, across from Town Hall. The space should have specialty paving that integrates it with the greater precinct plan, and suitable lighting and power connections to host a variety of events. When not hosting events, the space can be used for parking.
- Develop the south half of the Multi-purpose Event Space site as a mixed-use building with underground parking.
- Undertake a design process and develop the downtown streetscape, public realm and Broadway median enhancements.
- Explore the possibility of developing one of the stormwater management ponds in the Spencer Ave. and Sandringham Circle area as a park with playground and other suitable amenities.
- Undertake a comprehensive study and community consultation to determine the need for, and location of, a second off-leash dog park.
- Consider partnering with public and/or private land holders in industrial areas, who may have land available for an off-leash dog park.
- Consider incorporating dog off leash areas in new park developments or revitalization of existing parks, including both fenced and time based off-leash areas
- Plan for a naturalized park in the Humberlands that extends from Hansen Boulevard and County Road 16 in the south, to Ridgewoods Park in the North, with a connection to Kin Family Park/ Credit Meadows Elementary School to the east. The park should include a buffer on both sides of the ravine, trails, benches, signage and a playground at minimum.

Park Development, Improvements and Maintenance

- To achieve higher levels of maintenance standards in playing fields and ball diamonds, and increased trail clearing, additional staff resources will be required. A new park complaint process/method should be established that ensures detailed information is recorded, with a streamlined path between complaint submittal (via form, social media, email etc.) and park staff.
- Summary

Recommendations

- There are many opportunities for partnering with community groups, agencies, sports clubs, non-profits, business, etc. for park provision, including for: playing field improvements and maintenance; park improvements; community gardens/edible gardens/fruit/nut trees; naturalization and tree planting; and dog parks.
- The Town should take the lead in pursuing partnerships, and developing formal programs and policies, in consultation with potential partners, to guide these relationships.
- Hire at least one more full-time parks maintenance staff person to support implementation of parks and trails maintenance requirements identified in the Master Plan and other related plans and policies.
- Consider new methods, including social media, for receiving park maintenance comments and complaints that will capture more detailed information, and relay the information more quickly to maintenance staff.
- Work with sports groups and relevant school boards to develop partnerships for joint improvements and maintenance of selected fields and diamonds.
- Collaborate with community groups and service clubs that wish to make contributions to park improvements, and take the lead in these initiatives.
- Approach the Orangeville Food Bank, Dufferin County and interested community groups to partner in expanding community gardens, edible gardens, fruit/nut tree cultivation, naturalization and tree planting initiatives.
- Put a call out to businesses, institutions, and non-profits in Orangeville interested in partnering in/contributing to community gardens, edible gardens, and fruit/nut trees.
- Approach the CVC, Dufferin County and community groups to partner in naturalization and tree planting initiatives.
- Develop a formal park volunteer program for individuals and community groups.
- Include the Orangeville and Area Dog Owners group in consultations on, and operations of, a new dog park.

Park Policies

- The Urban Forestry Policy provides guidelines for the planting and maintenance of trees in the Town. The directives of the policy are outlined under four main categories: Boulevard Trees, Natural Areas, Parks and Open Spaces, and Site Plan and Subdivisions. The plicy supports enhancing and preserving the urban forest; maintaining a pleasant residential setting; promoting sustainability, health, quality of life, and parks/trail-based recreation; and increasing the forest cover.
- The Parkland Dedication By-Law may need to be updated/replaced if the Town opts into the new Community Benefits Charge (CBC), per the More Homes, More Choices Act, 2019. Unlike section 42, the new CBC introduces a cap on the amount of CBC that can be charged. This policy change could reduce the amount of funds or land the Parks Department receives.
- The Community Matching Fund Parks Improvement Program allows the Town to support community groups interested in enhancing neighbourhood parks, by matching contributions for community-based projects up to \$5000. Projects should build a sense of community, and make parks more welcoming, fun, and safe. This policy should be amended to clarity the inclusion of projects to improve sports fields, and ongoing projects such as community gardens.
- The Land Sale and Purchase Policy sets out the procedure and stipulations for the sale or disposition of municipal land. It states that Council may declare land surplus by by-law or resolution and does not detail any factors that Council should consider in their decision.
- Many municipalities have a Park By-law that outlines acceptable/prohibited activities, and information on permits, enforcement and penalties. Orangeville does not currently have such a By-law.
- If the Town is interested in developing some of their SWM ponds as parks, and/or providing this
 as an option in new developments, it would be beneficial to have a policy and design guidelines
 in place to support it, and guide the appropriate development of SWM pond parks for public
 use.
- A Commemorative Tree and Bench Policy is designed to encourage citizens to commemorate people or events through donations that 'purchase' parks- based amenities (such as park benches, trees, bike racks, picnic tables, sun shelters, sports equipment, playground structures etc.), some of which are eligible for charitable tax receipts.
- The Town should develop a Fruit/nut Tree Policy and Agreement to direct and support such projects by community groups. The policy can include specifications such as approved locations for planting, acceptable species, design recommendations, community consultation requirements, maintenance expectations, and the roles and responsibilities of each party and anything else pertinent to the Town.

 Update the Parkland Dedication By-law or replace with a new policy for the collection of Community Benefits, and include stipulations for the inclusion/exclusion of stormwater management ponds in parks in the calculations of community benefits.
 Update the Community Matching Fund Parks Improvement Program to accommodate a broader range of projects, including projects related to sports fields, projects on non-municipal land that are for public use and enjoyment, and projects that include ongoing partnerships.
 Update the Commemorations Policy to add further details on types of acceptable amenities, and approval criteria.
 Update the Land Sale and Purchase Policy to include considerations for protecting land required for community services, parks, and recreation.
 Consider developing a policy and associated design guidelines for integrating stormwater management ponds with parks and trails.
 Develop a general Park By-law outlining acceptable and prohibited activities in parks.

 Develop a Fruit/nut Tree Policy and Agreement to direct and support such projects by community groups.

Recommendations

6.0 Service Delivery

The delivery system comprises the network of organizations, and their respective roles and day-to-day work in providing parks and recreation services to Orangeville residents. The municipality is the primary providers of services, both directly and indirectly: directly through staff delivered programs in municipal facilities and spaces, and indirectly by supporting other organizations in providing their programs using municipal facilities, support services, and financial assistance. This section considers the Town's role in providing recreation services to the community, and its relationship to other service providers. It addresses opportunities to improve and enhance the Town's position within the community-wide delivery system, and the policies, partnerships, and human resources to strengthen this role. In addition to considering service delivery at the Town level, it looks at the potential for a regional approach to providing facilities and programs. The following summarizes the service delivery assessments and recommendations.

Orangeville's Role in Recreation Service Provision

- Although municipalities in Ontario are autonomous in prescribing their roles in recreation relative to their capacity to provide these services, historically the emphasis has been sports.
- Municipalities now typically provide recreation services on a continuum comprising three elements: sport, physical activity (PA) and non-sport/PA experiences, and the focus now is to improve the provision of programs/activities outside the area of sport to better balance the whole.
- The policy-based Canadian Sport for Life (CS4L) sees municipal recreation as responsible for 'Physical Literacy' and 'Active for Life' components of its development model.
- Physical Literacy' and 'Active for Life' components of its development model.
 The areas of focus that the CS4L model assigns to municipalities are in keeping with the notion of 'community recreation services', which are largely funded through taxes paid by all residents. They are locally based, designed for/open to all regardless of skill level/ability, comprise introductory experiences/basic instruction in a wide variety of activities, and promote fun and

social interaction.

Recommendations

Summary

 The Town of Orangeville has a strong sports community, with a network of well-established organizations that are supported by the municipality. While continuing its commitment to the sports community, further development in PA and non-sport/PA programming is required. In all three areas, however, the Town's role in community recreation should be framed by the CP4L's

suggestion for a municipal focus on: Active Start, FUNdamentals, Learn to Train, and Active for Life.

- Develop an overarching policy that defines the meaning of community parks and recreation and articulates the role of the Town in providing these services.
- Position this policy in relation to others related to providing competitive sports [see Section 4] facilities and other relevant municipal departments.

Policy Development and Updates

Summary	 Existing policies should be reviewed and updated, and new policies developed, to support Master Plan recommendations in service development and delivery. 					
	 The current focus on sports groups and sports facility allocation in existing facilities should be broadened to include other areas of recreation while addressing any areas of overlap between Community Services and Economic Development and Culture. 					
Su	 While additional policy needs may arise during the term of the Master Plan, areas that should be addressed include: events/festivals; user fees; access to recreation; community financial support. 					
ions	 Review and update existing policies including Registered Minor Sport Groups Fee Reduction Policy; Facility and Venue Allocation Policy. 					
ndati	 Develop new policies for Events/Festivals; User Fees; Access to Recreation; Community Financial Support. 					
Recommendations	 Address additional policy needs as they emerge. 					

Partnerships and Agreements

- Partnerships are defined as working collaborations in which each party commits resources and assumes some risk in a proposed venture. As such, partnerships should be supported by formal agreements that identify each party's position in relation to resource commitments and risks.
- Existing agreements should be reviewed and updated, and new agreements developed, to support Master Plan recommendations in service development and delivery.
- The potential for new agreements in terms of type, complexity and partners will depend on the service development options chosen by the Town.
- Facility operating agreements with non-municipal agencies present both advantages and disadvantages, and their suitability depends on a variety of locally specific factors and should be investigated as part of facility feasibility/business plans for future facility development.
- An agreement with the OHMBA for advertising rights at Springbrook Park should be put in place, with the understanding that the Association will assist the Town with financing required capital improvements to the facilities they use for their programs at this location.
- Existing agreements with Le Conseil Scolaire Viamonde, and the Orangeville Tennis Club, should be reviewed and updated as part of facility expansion or improvement plans to ensure municipal capital investment will benefit the Town's community recreation objectives.
- Agreements for the provision of pickleball courts as part of a tennis court expansion will depend on the existence of an organized pickleball group, and the relationship between this group and the tennis club in any shared facility use at the site. An agreement with a pickleball group should be modeled on that recommended for the Tennis Club.
- If the Tony Rose site, Murray's Mountain Park, ODSS, and Princess Elizabeth Public School are jointly developed as a community lacrosse hub, the Town and the UGDSS should proceed on the basis of a joint development and use agreement.
- If access to the football field at Westside Secondary School is needed for community use, or it is redesigned to also accommodate lacrosse, the Town and the UGDSS should enter the appropriate agreements.

Regional Collaboration in Service Planning and Provision

- Although current use levels of Orangeville facilities include non-residents, the capacity for the Town to continue accommodating use related to regional population growth will be increasingly limited. - At the same time, individual municipalities in the regional market will not be in a position to develop the major recreation facilities that will be needed. Where demand for regional serving facilities is confirmed, this presents an opportunity to take a collaborative approach to provision. - Similarly, program demand could be supported by a collaborative approach to provision, involving the Town, other area municipalities, and other service providers such as the County and not-for-profit/volunteer organizations. - As the primary recreation services provider in the area, it is reasonable for the Town of Orangeville to take the lead in extend a formal 'invite' to all area municipalities to begin the process of creating, and committing to, standing collaborative models for facility and program provision and facilitating their implementation over time. - Develop an internal strategy with dedicated staff time for developing standing collaborative models for facility and program provision and implementing them on an ongoing basis. - Formally investigate the interest of municipalities in the regional market in creating, and committing to, a collaborative approach. - With interested municipalities, collectively design and implement a workable model and process for ongoing collaborative facility planning. - With interested municipalities, collectively design and implement a workable model and process for ongoing collaborative program provision, including ongoing data collection on participant needs and interests, and establishing guiding policies and agreements. - Consider establishing a single regional sports council to align with the regional model for facility provision. - Activate the models as part of operating procedures to establish facility and programming needs and, as required, to jointly develop and operate facilities and programs.
- Summary

Human Resources

 In addition to ensuring sufficient staff resources to support continued growth in existing areas of programming, the Master Plan's recommendations will require the Town to commit staff to additional work in a number of areas to support Town-based recommendations as well as regional planning initiatives.
 In the long-term, the Town may determine additional staff is required to carry on these tasks (and may seek to share these costs with other municipalities in terms of any collaborative work).
 In the short-term, there may be opportunities to redeploy current staff to initiate this work, particularly if it is introduced in phases and it is supported primarily through facilitation and partnerships. This work is part of the current responsibilities of staff in Community Services.
 Town-based volunteer sports groups that participated in the consultation program for the Master Plan expressed interest in reinstating a sports council, which would provide an opportunity to more formally engage providers in assisting the Town with service provision.
 Program and service development of arts, culture and heritage are supported by the Dufferin Arts Council and the Town's Cultural Plan Task Force. The scope of local or regional involvement in future cultural facilities will depend on the option chosen at the outset of the study process.
 Recognizing the need to continue growing existing programs/services, formulate work plan to implement Master Plan recommendations, and assign tasks to staff according to their sequencing.
- Reinstitute Town-based Sports Council as a collaborative municipal-community working group.
 As appropriate, the Town's Culture Plan Task Force should work with Dufferin Arts Council in planning/developing a cultural centre.

Recommendations

Summary

7.0 Implementation

The implementation strategy for the Recreation and Parks Master Plan organizes the plan's 142 recommendations into the following six groups:

- Community Programs (24)
- Parks (36)
- Recreation Hubs (15)
- Events and Tourism (12)
- Collaboration (24)
- Administration (31)

For a more complete explanation of each recommendation, please refer to the corresponding analyses in the preceding sections.

Of these 142 recommendations, 83 of these can be considered Operations/Administration /Strategy based. These recommendations can for the most part be undertaken by staff by using existing resources. In some cases, however, the Town may choose to hire outside specialists (e.g., complex policy development) to support internal work. These initiatives can start in the short term and be implemented throughout the duration of the plan.

Of the remaining 59 recommendations, these are organized into 16 projects:

- 1. Accessibility/AODA improvements
- 2. Parks Maintenance
- 3. Alder Street and Tony Rose Recreation Centre
- 4. New Off-Leash Dog Parks
- 5. Park Programming
- 6. Ball Field Supply Improvements
- 7. Playing Field Supply Improvements

- 8. Rotary / Idyllwilde Park Improvements
- 9. Downtown Festival Precinct
- 10. Rebecca Hills Park Improvements
- 11. Myr Morrow Park Improvements
- 12. Lions Park Improvements
- 13. Stormwater Management Ponds as Parks
- 14. Naturalization
- 15. Edible Gardens/Fruit Trees
- 16. Cultural Facilities

Each of these projects has associated planning/ design costs, capital costs or both associated with them, and an estimated budget value has been applied to each task. This information is provided in Table Ex-4.

Implementation Forecast Table

	Year Number	1	2	3	4	5
	Anticipated Year	2021	2022	2023	2024	2025
	Project					
1	Accessibility / AODA Improvements	\$50,000	\$100,000	\$100,000	\$100,000	\$100,000
2	Parks Maintenance	\$60,000	\$60,000	\$60,000	\$60,000	\$60,000
3	Alder Street Recreation Centre		\$1,250,000	\$11,400,000	\$14,900,000	\$5,250,000
4	New Off-Leash Dog Parks	\$60,000				
5	Park Programming	\$75,000	\$515,000	\$100,000		
6	Ball Field Supply Improvements	\$12,000	\$830,000			
7	Playing Field Supply Improvements					
8	Rotary / Idyllwilde Park Improvements	\$25,000				
9	Downtown Festival Precinct					
10	Rebecca Hills Park Improvements	\$37,500	\$250,000			
11	Myr Morrow Park Improvements					
12	Lions Park Improvements					
13	Stormwater Management Ponds as Parks					
14	Naturalization					
15	Edible Gardens/Fruit Trees					
16	Cultural Facilities					
-	Total Budget Each Year	\$319,500	\$3,005,000	\$11,660,000	\$15,060,000	\$5,410,000

6	7	8	9	10	Beyond	
2026	2027	2028	2029	2030		Total
\$100,000	\$100,000	\$100,000	\$100,000			\$850,000
\$60,000	\$60,000	\$60,000	\$60,000	\$60,000		\$600,000
\$50,000	\$365,000					\$33,215,000
						\$60,000
						\$690,000
						\$842,000
\$25,000	\$260,000	\$3,700,000				\$3,985,000
\$265,000	\$2,450,000					\$2,740,000
\$495,000	\$2,120,000	\$2,000,000	\$1,500,000			\$6,115,000
						\$287,500
			\$37,500	\$250,000		\$287,500
			\$75,000	\$500,000		\$575,000
			\$37,500	\$250,000		\$287,500
				\$165,000	\$1,100,000	\$1,265,000
				\$35,000	\$250,000	\$285,000
				\$75,000	\$100,000	\$175,000
\$995,000	\$5,355,000	\$5,860,000	\$1,810,000	\$1,335,000	\$1,450,000	\$52,259,500

Table Ex-4:Implementation forecast - 59 of this Plans 142 recommendations have been organized into
the projects listed here for costing purposes.

Introduction



1.0 Introduction

1.1 Purpose of Plan

Objective

The objective of the Recreation and Parks Master Plan is to make recommendations for the Plan's ten-year time frame. Recommendations are based on the community's current situation in terms of demographic characteristics, the supply and use of recreation services, and trends that will be relevant to service development over the next ten years. The Plan provides a prioritized implementation strategy for the development and improvement of parks, recreation facilities and programming services, and how these are delivered to the community.

Vision

This spirit of collaboration is integral to the recommendations in this Plan, as several Town departments have roles to play in overlapping objectives. The recommendations in the Plan will work in concert with other Town plans, such as the Cycling and Trails Master Plan, Official Plan, Sustainable Neighbourhood Action Plan, Climate Change and Tree Canopy Policies, Age-Friendly Action Plan, and culture and tourism plans and initiatives (among others). The Plan considers these documents in order to build on them and help move shared interests forward. It also looks at the potential for collaboration on a regional scale in providing future services. Council and staff were asked for phrases and ideas to describe a 10-year vision for recreation and parks in Orangeville, and their responses are summarized in the graphic on the facing page (Figure 1-1).

These ideas have been integrated with the community feedback received to create the following vision statement for the Town of Orangeville's recreation, facilities and parks services for the next 10 years:

Orangeville's parks and recreation services are progressive and responsive to the community, and engage both with internal and external partners to deliver high-quality parks, facilities and programs, that form the foundation of an inclusive, active and healthy community and environment.

Planning Process

The development of this Plan included a review and assessment of the Town's parks, facilities, recreation programs, and service delivery system. Background research established the Orangeville context, including a community demographic profile, a review of plans, studies and policies, a comparative analysis of parks

BORA⁻ ΙΔ CONNECTIVIT **BETWEEN** NEIGHBOURHOODS Υ CE S ORD/ ADAPTABLE FACILITIES **RESPONSIVE TO DEMOGRAPHIC CHANGES** 0 M M U N I T Y ₹ G TERM VISION 11 1.1 RKS & HIGH Q DS EL ON OF RECREATION FFIN Δ

Figure 1-1: Phrases and ideas representing the 10-year vision for recreation and parks in Orangeville

and facilities in other municipalities, and consideration of trends in parks and recreation service delivery.

A multi-faceted community and stakeholder engagement process included surveys of residents and volunteer organizations, focus groups, two public open houses, and interviews with Town Council and staff, and various agencies.

The information gathered during the inventory and consultation stages was used in analyses to develop a series of recommendations under the following topics:

- Programs & Events
- Facilities
- Parks
- Service Delivery

The capital and operating costs (where possible) of recommendations were estimated for future budgeting purposes, and placed in a forecasting schedule for implementation.

Community Consultation

Community consultation was conducted in the fall of 2019 and winter of 2020 and consisted of:

- Twelve interviews with municipal representatives including the Mayor, Councilors and senior Town staff;
- A workshop with Town staff to update and relate recommendations from previous plans to the Master Plan;

- Two focus groups with staff: one with Parks and Facilities (7 participants), and one with Recreation Programming (8 participants);
- Three focus groups with external stakeholders: one with community agencies (14 participants), one with volunteer service organizations (7 participants), and one with volunteer sports groups (19 participants);
- A random telephone survey of 400 Orangeville households;
- An online version of the telephone survey to allow full community participation, and completed by 407 resident and 141 non-resident households;
- An invitational survey of 42 volunteer sports and recreation groups, to which 24 responded;
- Two public open houses: one to introduce the study (22 signed-in), and one to update the community on findings and preliminary directions, and solicit feedback (16 signed-in)

A third open house, to present the draft Master Plan to the public, was canceled due to the COVID-19 pandemic and associated restrictions on community gatherings. As an alternative, the draft Plan was posted online for community review and comment.

The Community Consultation report in Appendix A contains more detailed descriptions of consultation methods and participants, and summaries of the results. Community feedback and survey results form the basis of the assessments and are discussed in each section of the Plan.

Implications of COVID-19

The preparation of the Master Plan straddled the pre-COVID-19 and COVID-19 time periods. Community consultation and the majority of research was completed before the onset of the pandemic and was based on the status quo at the time. The Plan's finalization and implementation, at least in the short-term, will occur in an altered environment and will need to accommodate these changes. The Plan's recommendations, however, remain valid responses to the needs identified by the community.

Background & Community Context



2.0 Background & Community Context

2.1 Community Context

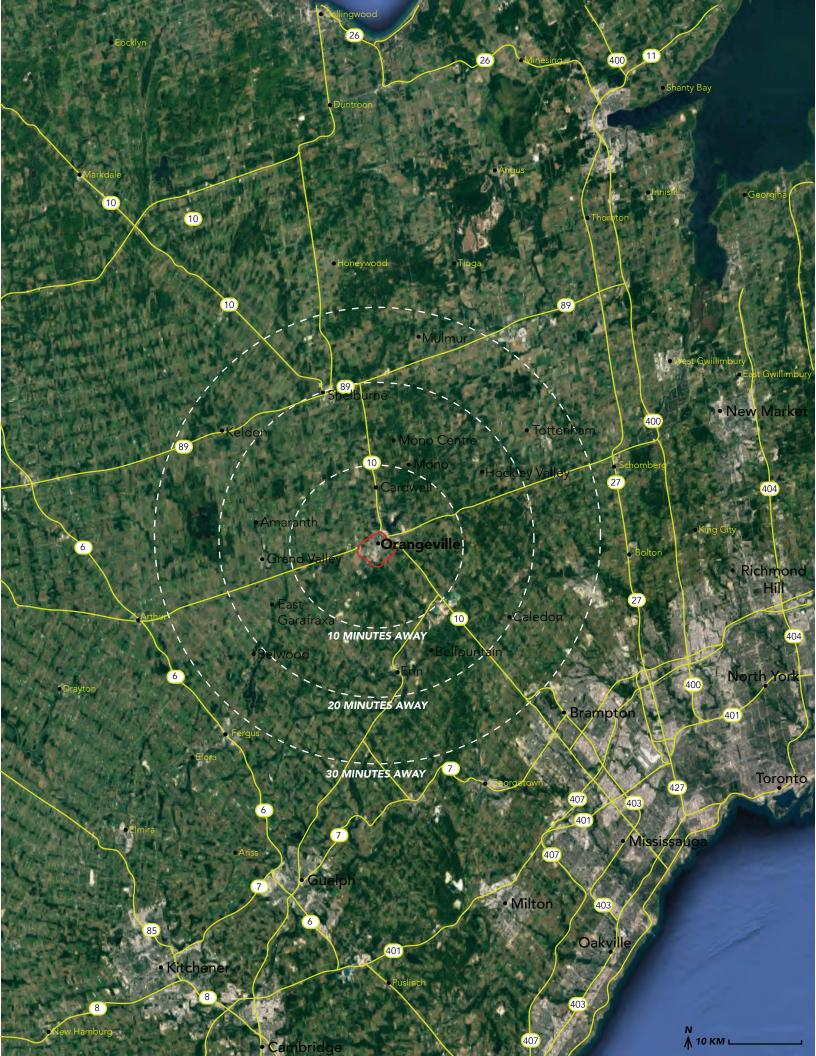
Orangeville is located in southern Dufferin County. There are eight municipalities in the County, including the Towns of Orangeville, Shelburne, Mono, Grand Valley, and Townships of Amaranth, East Garafraxa, Melancthon and Mulmur. Orangeville shares its borders with Amaranth, East Garafraxa, Mono, Erin (in Wellington County) and Caledon (in the Region of Peel).

In comparison to its neighbours, Orangeville is densely populated and geographically small at 15.6 square kilometres. Orangeville is also distinct in that its land uses are primarily residential, with pockets of commercial and employment uses, and scattered open space and institutional areas. There are no rural land uses within the Town boundaries, in contrast to the surrounding municipalities which are largely rural. Shelburne is the exception, being more densely developed like Orangeville, only it is considerably smaller in population and offers fewer services in terms of recreation. Orangeville, therefore, is a de facto urban centre for Dufferin County, while also serving residents of Erin, and potentially northern Caledon.

As of the most recent Census in 2016, Orangeville had a population of 28,900 and Dufferin County had a population of 61,735. The age distribution (Table 2-1) shows a relatively even distribution across all age categories, with the greatest concentration of population occupying the 40 to 54 year age cohorts. At the same time, the median age in Orangeville in 2016 was 35.4 years - younger than the provincial median of 39 years. There are also many families with children in the Town, and children and teens (0-19 years of age) together make up over a quarter of the population (7,535).

Orangeville's population is anticipated to reach approximately 34,100 by 2030, and 35,360 by buildout, resulting in an increase of approximately 4,880 and 6,140 persons, respectively, over the 10-year and buildout forecast periods (Orangeville Development Charges background Study, 2019) (Table 2-2). On a regional scale, the population of Dufferin County is expected to reach 86,500 by 2031.

Figure 2-1: (facing page) Orangeville's regional context



2.2 Orangeville Specific Considerations

Age category	Year: 2016	% of total
0-4 years of age	1770	6.1
5-9 years of age	1910	6.6
10-14 years of age	1815	6.2
15-19 years of age	2040	7.0
20-24 years of age	1790	6.2
25-29 years of age	1810	6.3
30-34 years of age	1900	6.6
35-39 years of age	1940	6.7
40-44 years of age	2070	7.2
45-49 years of age	2220	7.7
50-54 years of age	2345	8.1
55-59 years of age	1795	6.2
60-64 years of age	1450	5.0
65 years of age and older	4050	14.0
Total	28,900	100

	Table 2-1:	Orangeville Age Distribution
--	------------	------------------------------

Year	Orangeville	Dufferin County	
2020	29,220	71,000 (2021)	
2025 ¹	32,855	75,500	
2030	36,490 (2031)	80,000 (2031)	
Table 2-2:Population Projections to 2030			

Service Centre for Regional Market

This Plan assumes the Town of Orangeville will continue to function as the recreation service centre for a regional market. As the largest population base and closest urban centre to surrounding municipalities, Orangeville will continue to provide the bulk of major recreation facilities in the area. Its market includes all Town residents, and those in surrounding municipalities that are within a reasonable driving distance of Orangeville.

As shown in Figure 2-1, rough approximation of a 20 to 30-minute drive to Orangeville from the surrounding area extends to Shelburne in the north; Grand Valley in the west; Erin, Caledon and Bolton in the south: and Tottenham in the east. Communities to the south and east of Orangeville are about equidistant between the Town and fringe municipalities of the GTA (e.g., Brampton, Newmarket). Residents in the Caledon, Bolton and Tottenham areas likely also (or exclusively) travel to these municipalities for recreation services. Communities to the north and west of Orangeville, however, are closer to the Town than any other urban area. They likely rely almost exclusively on Orangeville for recreation services. This is supported by responses to the volunteer sport/recreation group survey, which indicated most non-resident participants in their programs come from within the above-noted 'radius': Mono, Shelburne, Amaranth, East Garafraxa, Grand Valley, Erin, and Caledon.

¹ Calculated using 2020 and 2031 numbers, assuming equal average annual growth over each year,

Population Aging

Population forecasts for Dufferin County were used as proxy indicators for the future age structure of Orangeville's regional market. While provincial forecasts indicate a relatively young population for the County, the general trend is in keeping with the broader aging of the population. Figure 2-2 shows that by 2030, the proportions of County residents in age cohorts over 59 years will exceed their shares of the population in 2016. Conversely, there will be lower proportions in the child, youth and young adult age cohorts.

"Government of Ontario forecasts to 2046 anticipate Dufferin County will be one of 13 Census divisions in the highest percentage growth category (over 30%) and in the smallest proportion of senior residents (less than 25%)"¹

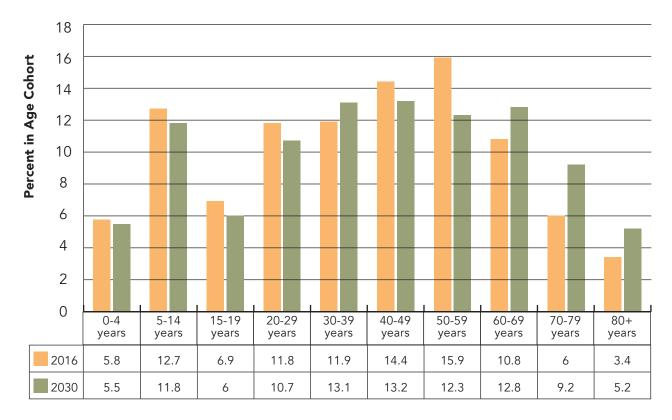


Figure 2-2: Population Aging Dufferin County 2016-2030

Land Base Limitations

Orangeville has a limited land base, with remaining green fields already planned for various residential, institutional and commercial developments. With the exception of the Humberlands (discussed in Section 5.0 Parks), there are no large undeveloped parcels within Town boundaries that could be acquired for recreation or park purposes. Future development of parks and recreation facilities, therefore, will be through re-development and infill, unless the Town accesses land along its border from a neighbouring municipality.

2.3 Trends in Recreation Service Provision

Trends in recreation service provision are influenced by many factors including legislated requirements, demographic shifts, technological developments, the evolution of lifestyles, and other spheres of society such as politics and the economy. This section briefly identifies some key trends that should be considered in developing new (and rejuvenating existing) programs, parks, and facilities, including providing accessible infrastructure, inclusion and serving populations at-risk, affordability, promoting healthy active living and age-friendliness.

Accessibility

While certain aspects of accessibility are legislated 'trends' and so are required, opportunities to exceed minimum standards should be considered wherever feasible. Supporting accessibility means:

"Removing the barriers faced by individuals with a variety of disabilities (including, but not limited to: physical, sensory, cognitive, learning, mental health) and the various barriers (including attitudinal and systemic) that impede an individual's ability to participate in social, cultural, political, and economic life. Disabilities can be temporary or permanent. As we age our abilities change and therefore an accessible society is one designed to include everybody; both people with disabilities and people who self-identify as non-disabled."²

The ultimate goal of advocating and legislating measures to ensure accessibility and inclusion is to make it the new social norm. It is an incremental process, however, that is often contingent on other initiatives. Legislated AODA improvements, for example, are implemented as public facilities and spaces are newly built or significantly renovated. These are often major capital projects that can only be undertaken infrequently. As such, there is justification to go beyond the minimum, technically prescribed standards and integrate other approaches to improving facilities and outdoor spaces that optimize inclusivity for the widest range of ages and abilities, and make the environment work to support safety to the greatest extent possible, to avoid having to upgrade again if minimum standards change.

Ronald L. Mace (1941-1998), an American architect, lawyer and founder of the NCSU Center for Universal Design, coined the term 'universal design' in the early 1990s. Universal Design is:

"...a design concept that recognizes, respects, values and attempts to accommodate the broadest possible spectrum of human ability in the design of all products, environments and information systems. It requires sensitivity to and knowledge about people of all ages and abilities. Sometimes referred to as "lifespan design" or "transgenerational design", universal design encompasses and goes beyond the accessible, adaptable and barrierfree concepts of the past. It helps eliminate the need for special features and spaces, which for some people, are often stigmatizing, embarrassing, different looking and usually more expensive" (The Center for Universal Design NCSU).

The ability to create accessible and inclusive spaces without special features is appealing to municipalities, as it simplifies spaces and can reduce capital investments. Many municipalities are using universal design in their public spaces.

Inclusion and Populations At-risk

The Community Foundations of Canada 2016 report "Vital Signs: Sport and Belonging" (p. 9-13) identifies a number of population groups that are at risk for exclusion in community sports/physical activity. Planning and providing inclusive recreation services, therefore, requires awareness of these potential, and possibly invisible, needs to ensure that they are considered.

Population groups at risk for exclusion include:

- At-risk youth, who face many challenges such as struggling with mental health issues, and dropping out of school
- Teen girls, who opt out of sport and physical activity at a much faster rate than teen boys
- 3 to 21-year-olds in Canada with severe developmental disabilities, about one third of whom play team sports. Substantial progress has been made in developing programs for kids ages 0 to 6 years; far fewer options exist for children, youth and adults
- Children from low-income households: In 2010, 60% were active in sport, compared to 85% from families with incomes over \$80,000
- Adults from low-income households: In 2010, there was a 33% sport participation rate in higher income households compared to a 7% participation rate reported in homes with incomes of less than \$20,000. Low

income Canadians are less likely to volunteer for sport, particularly where certification or travel is required

- Older adults/seniors who are not active, among whom "lack of interest" is the main reason for opting out (27%), followed by age and health/injury (20%)
- LGBTQ people: While a recent international survey shows Canadians as being the most positive about accepting LGBTQ people, 81% reported witnessing or experiencing homophobia in sport. 70% believe youth team sports are not welcoming or safe for LGBTQ people. One in four gay men did not play youth team sports - 45% state negative experiences in school turned them off team sport, while 34% say they feared rejection because of their sexuality
- Newcomers: Despite their eagerness to try new sports, volunteer and have their children participate, newcomers face a number of barriers such as cost, time, lack of familiarity with the structured sports system, and lack of information on where and how to register
- Rural residents: 75% of Canadians living in rural areas and Atlantic Canada agree, "My city/town doesn't have enough to offer for young people." One in five Canadians lived in rural areas of less than 1,000 population in 2011

Ethnic Diversity and Newcomers

Orangeville has not seen the same increase in ethnic diversity and newcomers as nearby communities (e.g. Shelburne, Caledon, Brampton). However, this demographic change is likely to continue and reach Orangeville as Canada's immigration policies continue to welcome migrants from around the world. Providing services for an increasingly diverse population is likely to become more important during the during the 10-year span of this Plan. In addition, since Orangeville is anticipated to continue serving the regional market, it should be responsive to increasing diversity in the region. For example, any plans for a future major park to accommodate athletic fields should consider the long term need for different facilities that may be required as the community changes (e.g. cricket pitches). Similarly, the design of indoor facilities such as pools should anticipate the requirements of users who need separate areas within the larger space.

As of the 2016 Census, Orangeville's population was composed of 12% immigrants, and 7% visible minorities, so there is reason for Orangeville to ensure all residents are consulted, and included in recreation services, especially given the ability of recreation to build a sense of cohesiveness, belonging, and community. The Town can begin by:

- incorporating cultural sensitivity materials in training
- considering diverse populations in program development, execution and evaluation

- developing internal staff committees to support diversity
- actively pursuing feedback and input from diverse members of the community
- offering diverse program types
- working to ensure staff and volunteers reflect populations served

Affordability

The affordability of programs is an important factor in making programs accessible and inclusive. This is the focus of Every One Plays, the Affordable Access to Recreation for Ontarians Policy Framework released by Parks and Recreation Ontario.

Living with low incomes creates barriers to participating in recreation programs for reasons such as: to the cost of the program, the cost of getting to the program, the cost of childcare for a parent to attend a class, or not having enough time outside of work (or any combination of these). Conversely, recreation can help mitigate the some of the disadvantages of living with a low income:

- programs can foster life skills, increase self-esteem, and foster positive relationships
- programs involving skill building can help build resilience towards highs and lows experienced in school and the workplace
- programs involving physical activity can improve physical and mental health,

reducing the incidence of povertyrelated illness and obesity³

Therefore, investing in affordable recreation options for the community is beneficial from the perspectives of improved health, economic standing, and in turn, decreased pressure on public health and social services.

Healthy Active Living

A broad definition of healthy active living encompasses two aspects. The first focuses on individual lifestyle choices that contribute to health, such as increasing physical activity, eating healthier foods, and/or spending more time outdoors and away from screens. The second focuses on providing a healthier physical environment for all, and involves initiatives that contribute to, for example, cleaner air and water, providing infrastructure for active transportation, and restoring, protecting and/or enhancing natural ecosystems. This second approach has emerged in more recent years, and aligns with global imperatives around environmental sustainability.

A Framework for Recreation in Canada: Pathways to Wellbeing (2015) provides an approach to addressing healthy active living - in its fullest sense - in parks and recreation services. The Framework includes five goals and priorities, all of which are of interest to municipal parks and recreation providers: foster active living, increase inclusion and access, connect people and nature, provide supportive physical and social environments, and sustain capacity in the recreation sector.

Age-Friendly Communities

Age-friendly community plans in Ontario are being prepared with reference to the World Health Organization's (WHO) eight dimensions of an age-friendly community (Figure 2-3).

Recreation services influence and/or are influenced by six of the eight dimensions (Figure 2-4) as follows:

- "Outdoor spaces and public buildings"accessing facilities and programs
- "Transportation" accessing facility, program and service locations
- "Social participation", and 'respect and social inclusion', - participation in recreation
- "Civic participation and employment"volunteerism and/or paid work in recreation, and participation in recreation
- "Communication and information"awareness or knowledge about availability of recreation services
- "Community support and health services"- services aimed at meeting physical, social, emotional, and mental health needs via recreation

Recreation service provision, therefore, can enhance the community's age-friendliness (and inclusion more generally) by considering these factors in service planning, design and delivery.

³ https://www.prontario.org/public/policy/ RecAccessPolicyFinal.pdf page 5



Figure 2-3: Age Friendly Communities¹

1 https://www.who.int/ageing/publications/Global_age_friendly_cities_Guide_English.pdf

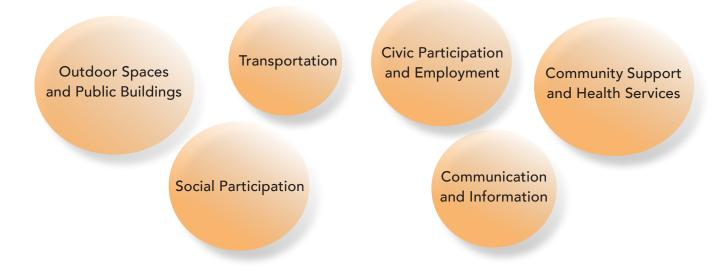


Figure 2-4: World Health Organization's dimensions of an age-friendly community that influence, or are influenced by recreation

2.4 Summary of Relevant Plans and Studies

This section provides an overview of relevant plans and studies that were considered in preparing the Recreation and Parks Master Plan. The plans and studies reviewed include:

- Dufferin County Official Plan 2014
- Town of Orangeville Official Plan 2013 (under review)
- Cycling and Trails Master Plan 2019
- Sustainable Neighbourhood Action Plan 2019
- Age-Friendly Community Action Plan 2016-2019
- Parks and Recreation Strategic Plan 2010-2020
- Parks Master Plan 2015
- Cultural Advantage Plan 2014
- Destination Assessment 2019
- Indoor Facility Assessment Study 2014
- Land Needs Assessment Study 2016

As part of consultations undertaken in developing the Master Plan, a workshop was held with Town staff to identify actions from these plans that: have been completed, are underway, are not yet started, or are no longer relevant. Below is a brief summary of each plan or study followed by key concepts or findings considered in the Plan's assessments and recommendations.

Town of Orangeville Official Plan

The Official Plan contains high level policies for the provision of open space for recreation. It directs the Town to maximize opportunities presented by existing facilities and open spaces, and to work towards an integrated off-road trail system throughout the Town and connecting to Island Lake Conservation Area. The Plan also lays out park conveyance policies and park location and design considerations. The Plan is currently under review.

Key considerations for the Master Plan:

- support for enhancing and preserving the urban forest; maintaining a pleasant residential setting; promoting sustainability, health, quality of life, and parks/trail-based recreation; and increasing the forest cover through native species plantings on private lands as the community develops
- the plan contained the following park provision targets: Neighbourhood parks
 1.0 hectare per 1,000 population; Community parks - 0.8 hectares per 1,000 population; and total 1.8 hectares parkland per 1,000 population
- direction to work with Credit Valley
 Conservation (CVC) to enhance 'quality and accessibility' in Island Lake. This has been ongoing with the creation of

the floating stage and the upcoming addition of shade structures by CVC

 neighbourhood design policies that include: developing parks with as much street frontage as possible, promoting walking by providing convenient and safe routes to community facilities and parks, and planting street trees to foster canopied streets

Cycling and Trails Master Plan

The Cycling and Trails Master Plan was completed in the spring of 2019. The Town has begun considering priority actions for implementation. The goals and objectives of the plan include building capacity in the network by creating multi-use trails that connect places throughout Orangeville, filling in gaps in the existing network, improving accessibility, and addressing specific concerns that may prevent people from using on and offroad facilities.

Key considerations for the Master Plan:

- recommendations for increased maintenance and snow removal on trails
- partnerships and programs to support resident efforts for active transportation and increased use of trails
- recommendation for cycling programs geared to seniors, women, and children; including facilitating use of trails for active transportation to school



ORANGEVILLE CYCLING & TRAILS MASTER PLAN



Figure 2-5: Orangeville's Cycling and Trails Master Plan (2019)

Sustainable Neighbourhood Action Plan

The Orangeville Sustainable Neighbourhood Action Plan (SNAP) was also completed in the summer of 2019. The plan was developed by a Town Steering Committee and involved extensive consultation with the community. The plan focuses on 7 themes (with associated goals): Energy and Climate Change; Corporate and Fiscal Sustainability, Economic Development and Culture, Land Use and Planning; Natural Resources and Environment; Social Well-being; and Transportation System. Key considerations for the Master Plan:

- maintain and increase natural buffers to protect and connect wetlands, water courses, water bodies, forests, and woodlands
- expand and promote arts, culture and heritage offerings to grow Orangeville's tourism economy, with a focus on public art, vibrant outdoor spaces and thriving performing arts and festivals
- explore a permanent year-round location for the Orangeville Farmer's Market

Sustainable Neighbourhood JUNE 2019 Action Plan




Figure 2-6: Orangeville's Sustainable Neighbourhood Action Plan (2019)

- pursue partnerships for the continued development and maintenance of community gardens
- include native and edible plants and trees in Town landscaping

Age-Friendly Community Action Plan

The Orangeville Seniors/Age-Friendly Community Committee created this Plan, and is pursuing age-friendly accreditation for the Town. The plan has strategic themes that address key issues including reducing social isolation, cross-departmental planning, accessibility, building awareness and support in the private sector, and addressing ageism.

Key considerations for the Master Plan:

- continue and expand on technology and Facebook classes for seniors currently being offered through the Public Library
- addressing age-friendliness in open spaces and public places: rest areas, importance of green spaces, safe pedestrian crossings and accessible buildings and walkways
- improve accessibility and signage in public washrooms and multi-use trails




Figure 2-7: Orangeville's Age-Friendly Community Action Plan (2016)

Parks and Recreation Strategic Plan

The Parks and Recreation Strategic Plan was prepared in 2010. The purpose of the strategy was to create a new vision and identify the needs and priorities related to parks and recreation services and facilities. Given that we are near the end of the plan's term, many of the actions and recommendations from the Strategic Plan have been implemented.

Key considerations:

- encourage walking to school and other active transportation initiatives: The Town and Upper Grand District School Board currently have a plan in process for a 'walk to school' program
- establish partnerships with various agencies to increase opportunities for children and youth with disabilities: Town has a number of current partnerships that have been fruitful, and indicated a need to continue advancing in this regard
- improve accessibility and remove barriers: All playground updates and building renovations will be accessible, and many have already been completed
- improve marketing and promotion of events and recreation facilities
- review and revise the rates and fees structure particularly regarding nonresident premiums, and subsidies for youth and people with disabilities

Parks Master Plan

Since the 2015 plan, two new parks have been built (Young Court and Parkinson Crescent), and Morrow Crescent open space has been formalized as a naturalized area. There are three new development sites that may have some type of parkland (a trail, naturalized area or playground most likely); however, these plans have not been confirmed.

Key considerations for the Master Plan:

- recreation trends include increased participation in female sports, growth in soccer, increased interest in extreme sports and year-round sports, continued growth in baseball, and potential interest in cricket.
- community interest exists in developing a large sports complex to accommodate tournaments. With large parcels of undeveloped land being scarce in Orangeville, the plan suggested that a long-term Town-wide strategy be in place to address this and other sports needs.
- the plan presented a parkland classification system, which the Town has indicated it will be adopting as part of the Official Plan review. We have used this system in the present Plan: Major Parks, Community Parks, Neighbourhood Parks, Urban Greens, Natural Areas, and Trails.

the plan recommended developing a number of policies, including: service delivery policies that recognize community organizations; policies for partnerships; policy to coordinate parkland acquisition with school sites; policies to require dedication of land for future trails and pathways; and policies to address accessibility requirements of AODA




Figure 2-8: Orangeville's Parks Master Plan (2015)

The Cultural Advantage Plan

The Cultural Advantage Plan was prepared in 2014, and the Town has made progress on many of the recommendations. For example, the Town has supported many musical and culinary events, advanced inter-departmental work to promote culture, and worked with community partners to improve marketing and promotion of cultural events. The plan identified four strategic themes through consultation: Leading and Connecting (Town taking a leadership role and connecting with community partners); Capacity and Place (accessible and affordable, protect heritage assets); Identity and Innovation (build the Orangeville brand and identity on the foundation of its heritage and cultural strengths, develop supporting policies); and Creative Growth and Investment (invest in and support cultural programs).

Key considerations for:

- integrate culture throughout all departments and branches, including Recreation and Facilties & Parks
- take advantage of municipal sites (including recreation facilities and parks) to enhance access and availability of cultural programs
- the Town has plans to initiate a Cultural Centre Feasibility Study, if funding can be accessed including considering the second floor of the visitor centre. The target was to have a dedicated culture centre built within 10 years (by 2024)

 promote the Library as a cultural hub and a place for youth, including a maker space, 3D printing, music recording studio, or other equipment




Figure 2-9: Orangeville's Cultural Advantage (2014)

Destination Assessment

In November 2018 an assessment was conducted, using 'secret shoppers', with Orangeville as a destination; its ability to draw visitors, its key attractions, and the quality of the Downtown core. The report identified strengths and areas for improvement, and provided specific suggested actions.

Key considerations for the Master Plan:

- they were very impressed by the sports facilities in Town (specifically mentioned were: Rotary Park, Alder Community Centre, Murray's Mountain, and tennis courts) and suggested that Orangeville work to market itself to be known for its sports facilities
- the art sculptures around Town were considered one of its greatest assets. These are already somewhat integrated into recreation facilities (e.g. wooden carvings in front of Tony Rose and Alder), and could be considered something to continue/expand in recreation facilities and parks
- the assessment also included suggestions for creating programmable public space in the downtown: one option is closing off a street (their choice was Mill street, if a new retail mix could be introduced) to create a pedestrian only street that is ideally compatible with events and festivals
- a second option is to create a plaza that is programmed with activities such as: music, vendors, food trucks,



Assessment Findings and Suggestions Report Orangeville, Ontario January, 2019

ROGER BROOKS



climbing walls, portable games and play structures

Indoor Facility Assessment

The Indoor Facility Assessment study was completed in 2014, and the Town is due to update this assessment.

Key considerations for the Master Plan:

- review ice pad usage and operating costs and make a determination for retaining/removing/replacing the ice rinks at Tony Rose
- the assessment suggested exploring space to provide a wider range of fitness studio programs. Since then, the Town developed the Saputo Centre to fill that gap
- continue to work with school boards for use of gymnasiums

- provide spaces for youth and older adults. The Town has made efforts to provide youth spaces (e.g. Alder lobby, Saputo Centre), with mixed results
- develop strategies to increase nonprime time ice usage

Land Needs Assessment Study 2016

The Land Needs Assessment Study was completed in 2016, and indicated that the Town could only achieve the intensification target set by the Province of 1,800 units by approving densities that are not appropriate for the Town. The study suggested that the Town ask the Province to reduce the intensification target, or to redelineate the built boundary to include developments in the Greenfields. The analysts did not use the maximum allowable residential densities in their calculations considering that new residential developments would dedicate some land to roads and parks. It is not clear from the text, but presumably parkland dedication numbers were used to estimate how much land would be set aside for parks (which would translate to either Community Parks, Neighbourhood Parks or Urban Greens, and most likely not a Major Park that occupies a large area). The study also indicated that compared to similar municipalities, Orangeville has fewer employment lands.

Key considerations for the Master Plan:

 this study highlights the scarcity of land in Orangeville. Conversion/use of land for new parks, recreation facilities or public spaces must consider the impact on residential and employment development

 the study suggests that for the Humberlands, Orangeville's only large municipally-owned undeveloped land, the north-east corner should be reserved as a major open space that connects with environmentally sensitive lands to the east. The rest of the parcel would include a mix of residential geared to seniors, special care facilities, institutional lands, and/or prestige industrial lands.

Dufferin County Official Plan

The County Official Plan provides high level direction to lower-tier municipalities, including Orangeville, on the provision of parks and recreation services.

Key considerations for Master Plan:

- Orangeville is identified as a growth centre and urban settlement area
- municipalities are encouraged to acquire new parks, improve existing parks and facilities and address existing park deficiencies
- municipalities should provide opportunities for active, passive and programmed community recreation and leisure, and contribute to the conservation and protection of open space and the natural environment

- municipalities are encouraged to work cooperatively with partners including the private sector, government ministries, resource agencies, and nongovernmental organizations
- the County Plan places an emphasis on conservation of open spaces and natural environments, as well as promoting natural resource-based recreational opportunities
- encourages the development of connected trail and linear park systems, including retaining land where necessary

Programs + Events





3.0 Programs & Events

3.1 Introduction

Orangeville offers a range of programs and events for all ages, from infant to senior, including sport, physical activity, non-sport, learning, and culture programs. This section provides an overview of the supply of programs (and events), community interest in programs based on consultations and surveys, and recommendations for future programming and events, under the following headings:

- Preschool and Parent and Tot
- Children and Teens
- Adult
- Seniors
- Families / All-ages
- Non-sport programming
- Events

The section also discusses current and potential partnerships, and policies for review and development.

Regional Considerations

As noted throughout this Plan, Orangeville provides recreation services to many residents of neighbouring municipalities. As such, program provision should consider current and future demand from outside of Orangeville, as well as from Orangeville residents. Orangeville's role as a regional recreation provider, and what this means for programs and events, is discussed further in Section 6, Service Delivery.

3.2 Assessment

Preschool and Parent and Tot

Preschool programs can fall into two broad categories: those with parent participation ('parent and tot'), and those in which the child (up to age 5) participates independently.

Supply: Parent and Tot

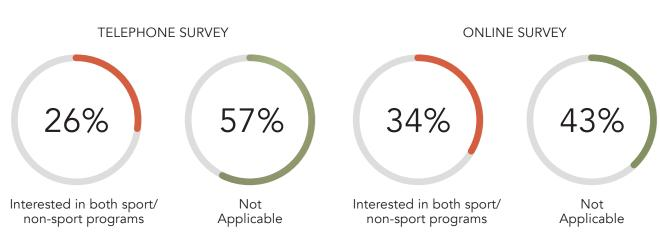
The Town provides five parent and tot classes: baby & me aquafit, family yoga (all ages), strollercise, parent & tot dance, and parent & child skating lessons. All are required registration, and all are located at Alder Street Recreation Centre, except for parent & tot dance, which is also offered at Tony Rose. The library also provides various drop-in reading and art programs for parents and children including Club Art, Early Child Ready to Read, Free Build Lego, Family Movies and Paws to Read. Parents can also attend the EarlyON Orangeville Centre (located at the W. & M. Edelbrock Centre), which is a drop-in centre with free play, singing circles, storytimes, crafts and other activities.

Supply: Preschool (0-5 years)

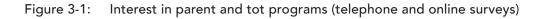
In terms of independent programming for the 0 to 5-year age range, the Town currently offers three dance classes (ballet, hip hop, jazz) and three sport classes (soccer, multi-sport, skating). Of the sport organizations surveyed for this Plan, two (out of 24) offer programs for children 0 to 5 years old.

Interest: Parent and Tot

The telephone survey revealed somewhat conflicting responses regarding demand for parent and tot programming. When asked if there is a group most in need of programs, 50% replied yes, and of that 50%, 29% indicated 'parent and tot' programs are needed (the third highest selection of all responses). However, when asked which programs/age groups the respondents' household would be interested in, 'parent and tot' was near the bottom of the list with 26% indicating interest in 'parent and tot' programs, and 57% indicating not applicable. Interest in 'parent and tot' programs was slightly higher in the online survey, with 34% indicating members of their household would be interested in programming for parents and tots, and 43% indicating not applicable (Figure 3-1).

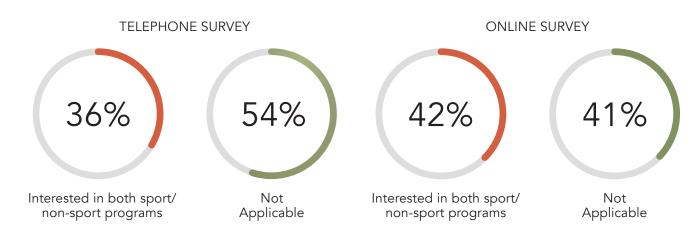


Household Interest:



Interest: Preschool 0-5

Fifty-two percent of telephone (and online) survey respondents indicated there is a need for more preschool programs, and of that, 36% indicated their household would be interested in programs for children 0 to 5 years old, and 54% indicated it was not applicable to their household. The number of households interested was slightly higher in the online survey at 42%, with 41% indicating not applicable (Figure 3-2).



Household Interest:

Figure 3-2: Interest in preschool programs (telephone and online surveys)

Assessment and Recommendations

For children, participation in physically active and social recreation is a preventive approach to potential lifelong health issues such as obesity and diabetes, and establishes a lifetime 'personal culture' of activity and connectivity with others. The International Physical Literacy Association (May 2014) defines physical literacy as "the motivation, confidence, physical competence, knowledge and understanding to value and take responsibility for engagement in physical activities."¹

Physical and Health Education Canada's definition (2010) notes, "Individuals who are physically literate move with competence and confidence in a wide variety of physical activities in multiple environments that benefit the healthy development of the whole person."² It advocates age-appropriate, progressive learning and engagement in physical activity, starting at an early age, to ensure life-long, active lifestyles. The Canadian 24-hour Movement Guidelines for the early years³ recommends 180 minutes per day of physical activity (along with sufficient sleep and quality sedentary behaviours) for children aged 0 to 4 years for healthy growth and development.

Evidence on the detrimental effects of a tendency toward indoor, isolated and screenbased activity continues to emerge. From a medical perspective, a relatively recent study from the CNIB and the University of Waterloo suggests that "the eyesight of Canadian kids' is worsening with more children getting diagnosed with nearsightedness as early as six years old - much sooner than in previous generations. The prevalence of nearsightedness in kids of all age groups is steadily rising,"⁴ and this trend is occurring around the world. In Canada, 76% of 3-4-yearolds are getting more than the recommended screen time.⁵

Traditionally, myopia starts at 12 or 13 years of age and worsens until the age of 21 when eye shape changes stop. While there is no definitive cause of the current trend, it is speculated that "too much screen time or less time spent outdoors" could be contributing factors. The article describes eyes as "muscles that need to be flexed,"⁶ and that too much 'close work' with screens and not enough 'distance work' outdoors may be shaping the trend towards myopia. Canadian research has found that the risk of nearsightedness is 15% less among children who spend more time outdoors.

⁴ http://globalnews.ca/news/3026756/hereswhy-more-6-year-old-kids-are-developing-eyeproblems/: October 26, 2016

⁵ https://participaction.cdn.prismic.io/ participaction%2Fe9f5d24a-2519-4991b476-44a750004d91_participaction-24hourguidelines-early-years-0-4_en.pdf

⁶ http://globalnews.ca/news/3026756/hereswhy-more-6-year-old-kids-are-developing-eyeproblems/: October 26, 2016



"Access to active play in nature and outdoors - with its risks - is essential for healthy child development. We recommend increasing children's opportunities for self-directed play outdoors in all settings - at home, at school, in childcare, the community and nature."⁷

Parent and Tot

Given the relatively limited demand evident from the surveys, and the numerous offerings currently available in Town, there does not appear to be a need for more or expanded 'parent and tot' programming. Additionally, programs and events that are 'all-ages/family' would also serve preschool children and their caregivers. These programs are discussed later in this section.

Preschool

The analysis of programs in other municipalities revealed a great number and variety of programs for ages 0 to 5 years in comparable municipalities. Orillia for example, has a number of learning-based, independent, programs for 0 to 5 year-olds such as Super Hero or Fairytale-themed sessions focused on literacy and crafts, science programs. Other learning programs include 'creepy crawlers' and 'animal antics' where each week children learn about a new insect/animal and do related crafts. There is also a broader range of sport/ physical programs for this age group including cross-fit and martial arts among others.

Looking at the demand stated in the surveys for programming for children aged 0 to 5 years (independent of parents), and those is provided in other municipalities, Town programming should be expanded. The Town offers programs for 0-5-year-olds only in one or two time slots per week. Increasing the number of slots for activities may satisfy the demand seen in the surveys. Currently, a number of the programs have a Saturday morning slot and a weeknight evening slot. However they all begin at 5 p.m. or later, which for commuting parents is likely too early, putting increased demand on the Saturday morning slot. If possible, aligning children's programming with start and finish times of adult programming can facilitate participation (of both children and parents) by allowing parents to drop their children off at a program while they attend their own. Determining the best time - not too early but also not too late for children's bed times - may take additional consultations with parents. Based on the variety of programs seen in other municipalities, and the lack of programming by private providers for this age group, the Town should try to offer a wider range of programs for 0 to 5-year-olds, particularly non-sport programs such as learning and arts (Figure 3-3).



Figure 3-3: Surveys indicated a need and interest in expanded programming for preschoolers

 Participation in physically active and social recreation, particularly outdoors, is a preventive approach to potential lifelong health issues.
 The Town provides five parent and tot classes, and in addition, the library and EarlyON centre also provide parent and tot activities and programs. In the resident surveys, a large proportion of respondents indicated that there is a need for more parent and tot programs, but a considerably lower proportion indicated interest in parent and tot programs.
 The Town provides six classes for preschool (aged 0-5) children (independent of caregiver), with additional programs (dance, music etc.) offered by private providers in Town. Surveys indicated a need and interest in expanded programming for preschoolers. Comparable municipalities offer a larger number and variety of programs for this age group.
 Consider adding time slots for popular preschool classes
 Expand non-sport and sport preschool programs, with a particular emphasis on non-sport programs.
 Aim to align preschool program timing with adult programs on the weekend and evenings after 6:00 pm
 Monitor enrollment and waitlists to identify increases in demand for new/more 'parent and tot' programs

Figure 3-4: Preschool and parent and tot summary and recommendations

Children and Teens

Supply: Children and Teens

Orangeville has a number of non-municipal providers for both non-sport/cultural and sport programming for children and teens. Cultural programs include a variety of visual arts, dance, drama and music lessons. The Town offers a small number of arts programs for children (ballet, hip hop/breakdance, Jazz, cooking and visual art), but does not offer this type of programming for teens over 13 years old.

The Library offers three programs for tweens and teens: Tween Club, Teen Advisory Group, and Battle of the Books. Limited teen programming by the Town is perhaps reflects low demand (as indicated in the surveys only 19% (telephone) and 36% (online) are interested in programs for teens). However, as discussed earlier, teens (in particular teen girls), are considered at-risk populations that would benefit from the mental and physical support of recreation programming.

A number of the 24 sports organizations that responded to the Master Plan survey serve children and teens, including Twisters Gymnastics, Orangeville & Headwaters Minor Baseball, Orangeville Otters (swimming), Junior B Northmen (lacrosse), Orangeville Tigers (girls hockey), Orangeville Wolves (boys hockey), and Orangeville Hawks (basketball).

Most of the organizations reported stable or growing membership over the past three years. Orangeville Otters saw the most growth with an 80% increase in enrollment over the past three years. Twisters Gymnastics Club and Orangeville Minor Hockey were the only two organizations to report decreases (4.5% and 6.3% respectively), however their organizations still have the largest number of participants out of all groups that responded (2,000 and 987, respectively). Other organizations serving a large population of children and teens include Minor Lacrosse (750 participants, growth of 15% over the past 3 years), and Orangeville & Headwaters Minor Baseball (OHMBA) (900 participants, 12.5% growth).

All of the organizations indicated they anticipate their participation to remain stable or increase over the next 5 years. The three most reported factors contributing to stability or growth in their programs included interest in the activity (75%), cost of participation (50%), and population growth or available facility time (both 42%). Success of Canadian sports (e.g. recently tennis and basketball) also plays a role in increasing enrollment. OHMBA and the Otters both indicated they would be able to grow their programs if there were more facility space/time available. Facility considerations are discussed in Section 4.0 Facilities.



Figure 3-5: Children and teen participation in recreation in Orangeville appears to be stable or growing

Outside of Orangeville

Teen Ranch is a facility in Caledon, a 10-minute drive from downtown Orangeville, that offers programs year-round for children and teens including camps, horse riding, hockey, BMX riding and retreats. It is run by the non-profit Christian Camp & Conference Association, although the programs are non-denominational and open to those of all faiths.

Youth Space

The Door is a youth centre located in downtown Orangeville and is run by the charity Highlands Youth for Christ. It is a safe space where youth can play video games, pool, other games, and just hang out. Consultations with community groups revealed there is a need for more unstructured, casual space for teens to gather.

Aquatics

Swimming lessons are Orangeville's most indemand program, and are offered for most age groups (including parent and tot and preschool). Discussion on aquatics programs is relevant for all ages, but they are most popular with the child and teen age groups. Lessons fill up quickly, and run close to or at capacity. Swim lessons are also popular with non-residents from surrounding communities, and who make up a substantial portion of registrants. In addition to Town lessons, the Orangeville Otters Swim Club offers competitive swim programs, and operates out of Town facilities.

Small numbers of residents mentioned improving/increasing swimming in the online and telephone surveys (less than 3%). Attendees at the first open house felt very strongly that both pools (Tony Rose and Alder) remain open to accommodate aquatics programs (swimming lessons as well as aquafit and lifeguarding etc.), as they are very well attended, and some noted that the Alder pool is overcrowded during lessons. Considerations for increasing pool programming are necessarily linked to the provision of pools, and is discussed further in the Facilities section.

Interest: Children

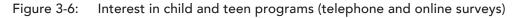
Children (ages 6 to 13 years) were identified in the telephone survey as a group interested in more/expanded sport and non-sport programming (29%). At the same time, the majority of respondents selected 'not applicable' for children (51%), indicating there are no children in their household (Figure 3-6).

In the online survey, 70% indicated interest in expanded programming for children, and only 8% responded not applicable (Figure 3-6). The discrepancy here in numbers between telephone and online findings is likely due to sample bias in the online survey. Typically, those who self-select to participate in open surveys have a particular interest in recreation, and are more likely already service users.

Interest: Teens

Teenagers (ages 14 to 17 years) were also identified in both surveys as a group interested in more/expanded sport and non-sport programming. As with children, the majority of respondents to telephone survey selected 'not applicable' for teens (65%), indicating there are no teens in their household, and 19% indicated interest in expanded programming (Figure 3-6). In the online survey, almost equal proportions demonstrated interest in more programs for teens (36%), and not applicable (40%) (Figure 3-6). Household Interest:





Assessment and Recommendations

The importance of recreation on child development, as discussed above in the preschool section, is equally relevant for children of all ages, and through the teen years. As children enter their teens, many begin to experience mental health struggles due to hormonal changes, social problems, school pressures, etc.

"In the latest results of a longrunning landmark survey of Ontario Grade 7 to 12 students, 46 per cent of girls and 23 per cent of boys indicated high levels of psychological distress, including feeling nervous, hopeless or worthless. Two-thirds of Ontario college and university students experienced overwhelming anxiety in the last year while 45 per cent were so depressed it was difficult to function. For youth ages 15 to 24, suicide is the No. 2 cause of death, behind motor vehicles... Fully 75 per cent of mental health issues begin prior to age 25."8

As such, the physical and mental benefits of recreation can play an important role in the health and wellbeing of teens. This is not to suggest that recreation can or should replace medical treatment for clinical mental health issues. It has a key role to play in both prevention and recovery, however, through the positive effects of physical activity and social connection on mental health.

Not only does physical activity positively impact emotional health, a growing body of evidence indicates that physical activity is essential for a healthy brain, leading to improved:

- thinking and learning
- emotional regulation and self-control
- problem-solving ability
- memory
- brain plasticity the growth of new brain tissue
- stress management
- ability to cope with anxiety and depressive symptoms
- self-esteem and self-worth
- attention and focus⁹

Despite the importance of physical activity, according to ParticipACTION's 2018 physical activity report card, only 39% of 5 to17year-olds are reaching the recommended movement guidelines for their age group.

In addition, 51% of 5 to 17-year-olds are engaging in more screen time than is recommended by the Canadian 24-Hour Movement Guidelines for recreational screenbased sedentary behaviours.¹⁰

"For better brain health, all children and youth should be physically active on a regular basis. In addition to physical health benefits, physical activity also improves cognition, brain function and mental health." - Expert Statement on Physical Activity and Brain Health in Children and Youth¹¹ The following indicators are those that are particularly relevant to providing youth recreation services in the area of health and wellness: 6% are experiencing anxiety and/ or depression, 33% are experiencing elevated psychological distress, and 10% had serious thoughts about suicide in the past year.

As discussed earlier, recreation can play an important role in improving wellbeing. For example, Mood Walks (http://www.moodwalks. ca) is a province-wide initiative that promotes physical activity in nature, or "green exercise," as a way to improve both physical and mental health. Led by the Canadian Mental Health Association, Ontario, in partnership with Hike Ontario and Conservation Ontario, Mood Walks provides training and support for community mental health agencies, social service organizations and other community partners to launch educational hiking programs, connect with local resources, and explore nearby trails and green spaces. In 2016, the Mood Walks for Youth in Transition project supported 41 organizations across Ontario to launch new hiking groups for youth who are at risk of, or experiencing, mental health issues. Programs like Mood Walks also align with getting active outdoors in nature, which is the experiential link necessary to developing an appreciation for the natural environment and a conservationminded perspective, which appeals to youth today.

Children 6-13

With culture/non-sport and sport programming for children, the Town should continue to expand programs at the introductory level in visual arts, cooking, music and dance. Consultations indicated there is sufficient demand to increase these programs and, as introductory level activities, should not compete with small business in the Town offering more advanced or specialized programs. Town programs should be designed to introduce children to different activities, and teaching the fundamentals. Participation beyond this level should be deferred to a private provider.

In addition, the Town should look for opportunities to design new outdoor programs and/or move existing programs outdoors if suitable. In doing so, program participants will receive both the mental and physical benefits of the program activity, plus the time spent outdoors. The Town already partners with the Credit Valley Conservation Authority (CVC) to run summer camps Island Lake Park. The camps are very popular, and this year the CVC has plans to increase amenities to support campers, such as picnic shelters. In many cases, programming outdoors is no more complicated than running the same program indoors, provided there is shade, water, and washroom facilities available. Suitable parks for these purposes will be discussed further in the Parks section.



Programming during COVID-19

At the time of this writing, some municipalities are beginning to plan how to re-commence recreational programs, particularly camps, as we enter the summer. Research and understanding of how COVID-19 is transmitted is constantly evolving, but at this time it is generally agreed that the risk of contracting COVID-19 is much lower when outdoors.^{12,13} Along with other safety measures (such as smaller group numbers, personal protective equipment, reduced sharing of equipment etc.), moving programs outdoors when possible will help participants maintain distance between themselves, and reduce the risk of transmission, offering some comfort to parents who need or wish to enroll their children in camp or other activities. Fitness programs for adults that require minimal equipment, such as Zumba and yoga, can also be moved outdoors with relative ease. Moving programs outdoors will improve the safety of programs as the Town re-opens. The Parks section discusses what parks need to host programs, and which parks currently have the required amenities.


Teens

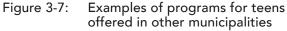
Engaging teens in recreation is not an easy task and many communities struggle with the parallel issues of an apparent deficit in meaningful leisure time pursuits for teens, and not being able to 'hit' on solutions that will excite and attract high levels of participation by this age group.

In addition to nature-based activities like Mood Walks, the trend to programming that is physically challenging is one that may be particularly attractive to youth who are interested in 'competition' against themselves or others as individuals. These activities are fun and energizing, while building skills and social community. While this type of programming can require fairly sophisticated equipment, along with indoors venues to provide, there may be opportunities to create outdoor challenges in Orangeville with the direct involvement of youth, and sponsors in the community.

Orangeville should consult with teens directly to learn more about their interests before implementing new programs. Ways to engage teens in program development include surveys, the Library's Teen Advisory Group, and/or other focus groups organized for this purpose. The Town could also partner with the school boards to improve the reach of their engagement efforts.

Examples of programs being implemented for teens in other municipalities include teen only fitness (e.g. yoga, weight training etc.), STEAM (coding, robotics etc.), and educational programs that can help build teens' resumes





(such as entrepreneurship, or leadership courses) (Figue 3-7). Recognizing the difficulties in attracting teen participation, programs that offer something tangible upon completion (such as resume building), may increase involvement. These types of programs, along with non-programmed, teen social space (discussed more in section 4.0 Facilities) may help satisfy the gap in teen programming.

Regarding aquatics, while residents perceive a lack of available lesson times and crowded pools as the main issues to address in aquatics, consultations with staff revealed their main challenge is staffing. There is difficulty finding instructors and lifeguards, and this was identified as the primary challenge in being able to provide more lessons. Staff identified the increase in the minimum wage as a key obstacle to hiring in aquatics. The job is demanding, with significant investment required in training, and the pay is no longer competitive. The situation is not unique to Orangeville, with similar staff shortages and rationales being echoed across many North American municipalities¹⁴ in recent years.

The factors attributed to the shortage include:

- extensive training, and significant investment of time and money, for what is a part-time job for most
- more students taking on extra course work or jobs in their field
- at the same time, demand for swimming lessons is increasing

While other municipalities are still struggling with this, some strategies being implemented include:

14 https://www.cbc.ca/news/canada/ ottawa/ottawa-lifeguard-shortage-poolhours-1.5221284

> https://www.stcatharinesstandard.ca/newsstory/9803164-lifeguard-shortage-a-concernfor-niagara-municipalities/

https://lfpress.com/2015/08/07/lack-oflifeguards-in-london-and-region-baffling/wcm/ cf9b9520-d467-bef7-6d7f-75aee58e7277/

https://www.mcall.com/news/local/mcnws-high-heat-closed-pools-no-lifeguards-20180702-story.html

- an accelerated training/certification program for pre-teens/teens with an extensive swim background
- financial aid that can be applied to cover training courses, and/or reducing the cost of courses
- being proactive about recruiting at high schools

In addition, it may be that the job market is evolving and it is time to shift the focus from lifeguarding/instructing as a student job, to other populations who often seeking steady part-time work, such as retirees and stay-athome parents, or to newcomers who may be eager to obtain quality, Canadian work experience.

Summary	 Sport, non-sport, and culture programs are offered for children and teens by the Town, private providers, and a number of sport clubs (e.g. dance, music, swimming, baseball, lacrosse, soccer, etc.)
	 The majority of respondents to the telephone surveys selected 'not-applicable' when asked about interest in expanded programs for children and teens. However, in the online survey, a large majority indicated interest in expanded programs for children 6-13, and interest/non- interest for teens was almost equal in proportions.
	 Regarding aquatics, while residents perceive a lack of available lesson times and crowded pools as the main issues to address, consultations with staff revealed their main challenge is recruiting and retaining instructors and lifeguards.
	 Physical and social recreation continue to play an important part in children' and teens wellbeing, particularly with the added social and educational pressures as children age. Outdoor recreation is proven to have additional benefits in this regard.
	 Consult with teens (surveys, focus groups, Teen Advisory Group etc.) before developing teen- oriented programming and spaces.
	- Partner with school boards in consultation and engagement activities directed to teens.
Recommendations	 Offer programs or volunteer opportunities to teens where they can build their resume or obtain high school volunteer hours.
Ida	 Expand teen non-sport and sport programming offerings at the introductory levels.
ner	 Evaluate options to incentivize lifeguarding/instructing positions.
L L	 Expand targeted aquatics recruitment efforts beyond students.
Reco	 Expand children's programming at the introductory level in sports, physical games and activities, etc.
	 Look for opportunities to develop new, or move existing, programs to outdoor locations for all ages.

Figure 3-8: Children and teens summary and recommendations

Adults

Supply

Orangeville is well served by a number of private gyms, fitness centres, and martial arts centres.¹⁵ Residents who are members have access to fitness programming held at these establishments, and it is assumed if a resident is a member at one of these clubs, they would not attend similar fitness classes provided by the Town. Generally, municipal fitness offerings are a more affordable choice for those who forgo potentially expensive memberships at private gyms.

In addition to these fitness centres, a number of organizations offer team sports for adults including Orangeville Ladies 3-Pitch, Men's Slo-Pitch, Oldtimers Hockey, and Orangeville Tennis Club among others.

In reviewing the Town's program supply, there are fitness programs offered each weekday. Some require registration (ball room dance, early morning spin, early morning group training), but most are drop-in: Zumba, bootcamp, spin, yogalates, pound, yoga, step (and more). Drop-ins are scheduled from 5:15 pm onwards, with the last class starting at 7:45 pm, meaning there are suitable options, timing-wise, for commuters.

Interest

A large proportion of respondents to the online survey (48%) indicated that adults aged 25 to 54 years are one of the groups most interested in non-sport programming. Similarly, 36% of telephone survey respondents indicated they are most interested in attending new or expanded programming geared to adults 25 to 54 years of age. Interest for young adults (18-24) was slightly lower in both surveys; 25% in the telephone, and 29% in the online survey (Figure 3-9).

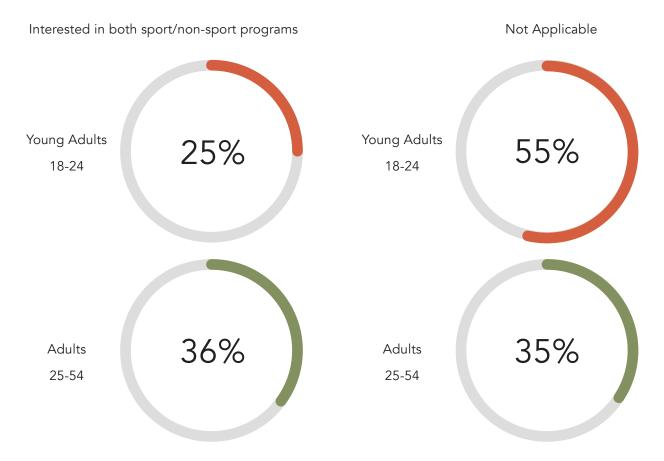


Figure 3-9: Interest in young adult and adult programs (telephone survey)

Assessment and Recommendations

Adults aged 18 to 64 years should accumulate a minimum of 150 minutes of moderate to vigorous physical activity each week, according to Canadian physical activity guidelines.¹⁶ According to Statistics Canada, only 18% of adults are meeting this quotient.¹⁷ The 2018 Pulse Report by ParticipACTION and Mountain Equipment Co-op, a study looking at physical activity in Canadian adults, found that 83% of Canadian adults think that physical inactivity is a serious health issue, and that 82% think that it is up to the individual to address this (e.g. by changing their habits). Just over half (56%) think that the 'daily grind' (working, commuting etc.) gets in the way of being active. These findings are reflected in the results of Master Plan consultations in Orangeville: despite the reported interest in programs by residents, consultations with Town staff indicated that adult group fitness programs are not well attended, and that there is difficulty attracting adults in the younger range (25 to 40-year-olds) to these programs.

In trying to understand the gap between interest and actual activity, the Pulse Report points to societal stigmas about inactivity that may discourage people from making the effort to be active:

"Both physically active and physically inactive people are perceived as being busy but somehow only physically inactive people are also tagged with being lazy and lacking a strong will. We need to address the way we describe individuals who are physically active and physically inactive and make our language more inclusive and encouraging. These descriptions encompass the accepted social value and stigma of active and inactive people, respectively. Active people are seen as dedicated and motivated, armed with the will and determination necessary to lead a healthy, balanced life. Inactive people, on the other hand, are seen as lacking in motivation and drive, with either too little willpower or not enough grit to lead a healthier, more balanced life. It's possible that the negative stigma and stereotypes surrounding physical inactivity could be the reason people are hesitant to even try to be active. If we change the narrative describing individuals who are active and inactive, physical activity may not seem out of reach for those wishing to make a change."18

Other potential explanations for low attendance, despite stated interest include:

- private providers in Town may meet the community's needs better in terms of class time, amenities and instructor quality (real or perceived), or may attract participants through better branding
- drop-in only options do not incentivize repeat visits, as opposed to registered programs where money is paid upfront, or private gyms where membership fees are paid regularly
- consultations indicated that some community members are not willing to pay for a monthly recreation membership with the Town due to the absence of a fitness centre, where they can exercise independently, on their own time
- weeknight classes may not be feasible for the 25 to 40-year age range who may commute for work, and also have young children to tend to. Weekend classes may prove more popular with this cohort
- expressed interest in participation does not necessarily reflect or predict actual participation

Considering these factors, the Town should review branding and advertising materials for adult programs to include encouraging and inclusive messaging to reach those who may be intimidated to join. When implementing a new program, the Town should pilot it as a registered program (as opposed to drop-in or membership fees) to incentivize repeat visits and attempt to solidify attendance. In order to facilitate participation by adults who wish to participate but are restricted by work hours, commuting, and/or children, the Town should expand weekend classes, and where possible, align adult class times with child class times to enable parents to drop their children off at a program while they attend their own.

Currently the Town does not offer many cultural programming options for adults, and private providers in the Town may also not be filling potential demand. The Town offers two dance options (line dancing, and Friday night dances at Tony Rose, which is geared to seniors), but no arts, language, or general interest classes beyond book clubs and speakers series offered by the library. Non-sport/culture programs provided by the Town, which are currently limited, may offer greater potential to attract new participants than sport and fitness programs, for which there are more non-municipal providers. Figure 3-10 presents examples of adult programs provided on other municipalities.

CITY OF ORILLIA

- fiddle
- drama
- ukulele
- paint
- climbing
- taekwondo
 antiquing
 essential oils
 gardening
 - soccer – dodge ball
 - archery
 - triathlon



CITY OF WOODSTOCK

podcasts

– open craft

- knitting/
- crochet - woodshop
- writers
- circle
- trivia night
- water colours

– bingo

- bowling

- cards
- badminton
- archery

Figure 3-10: Adult programming in Orillia and Woodstock

Short duration programs (e.g. a workshop completed in a few hours, a day or a weekend) are a growing trend, and are ideal for culture/ general interest programs. They are also easier to fit in to busy schedules, and do not require an extensive investment of time and money. All these factors make short duration programming ideal for engaging adults.

It is also easier to explore the many different topics/activities that intrigue people (see graphic for ideas, e.g. essential oils, podcasts, gardening etc.), and so allow providers to serve a broader market. For some, this could be the first step to engaging in a program or activity that captures their interest. One model for this type of programming has been established by the Dovercourt Recreation Association in Ottawa and called the Westboro Brainery.¹⁹ The website describes this program model:

"Westboro Brainery offers affordable, enriching single-session classes in food, art and DIY. Taught by quasi-experts, passionate enthusiasts, and seasoned pros, Westboro Brainery is community-driven and made possible by Dovercourt Recreation Centre.

Classes are brief (usually no more than 3 hours) and inexpensive (averaging \$15 - \$60). Because the Brainery is a citizen-led affair, classes are largely determined by YOU, the public. You come up with your idea, and provided it meets the basic criteria, you have yourself a class. If you have little or no teaching experience, no biggie. We just ask that your first class be pro-bono and we'll give you access to a free class of your choosing by another instructor as compensation for your time. After that first class is under your belt, and provided the class in generally well-received, you will be compensated for all future classes you teach at a rate of \$25 per hour. We also compensate you for any material supplies needed for the class.

And it helps if you're comfortable in front of an audience and understand the importance [of] having a class outline before you enter the classroom. :-)" 20

This approach fits with many of the topics discussed above including non-sport, general interest programs (visual arts, dance, crafts, heritage, environmental, etc.), and busy schedules. This model is also suitable for programs directed at seniors, which are discussed further below.

20 http://www.westborobrainery.ca/about/

	 Sport and non-sport programming options for adults are provided by the Town, as well as by a number of private providers including gyms and fitness centres.
Summary	 Interest/non-interest in new programs for adults (25-54) was almost evenly split in the telephone survey, but interest was much higher in the online survey. For young adults (18-24), both telephone and online survey responses were 'not applicable' for the majority. In relation to other age groups, new programs for adults has high support.
	 There are fewer culture/non-sport/general interest programs available to adults than fitness options, and this is an area to consider expanding.
	 Adult programming can face challenges in attendance due to, for example: competition with private providers (which is to be avoided), user fee/membership options that are unfavourable, little spare time, and intimidation of trying new activities/exercises
Recommendations	 Improve branding and advertisement of adult programs, and include encouraging and inclusive messaging.
	 When implementing a new adult program, pilot it as a registered program as opposed to drop- in.
	 Expand both sport and non-sport weekend programming for adults.
	 Attempt to align children's programming times with adult programs to facilitate participation of parents and caregivers.
	 Expand non-sport programming for adults.
	 Pilot new adult programs using short-duration, and workshop-style lessons.
	The new dealt programs dang short duration, and workshop style resons.

Figure 3-11: Adults Summary and Recommendations

Seniors

Supply

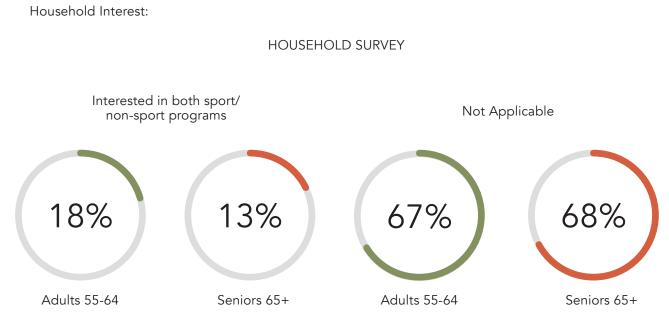
The Orangeville and District Seniors Centre is the primary provider of seniors-only programs in Orangeville. The building is located downtown, owned by the Town of Orangeville, and run by the Orangeville and District Seniors Centre charitable organization. The Centre runs approximately 30 programs, including physical activities (fitness, yoga, pole walking, line dancing, Zumba etc.), social events (Tuesday lunches, book club, card games, bingo etc.), general interest classes (painting, knitting/crochet, woodcarving etc.), as well as large annual events such as the Seniors Health and Wellness Expo, which includes speakers, vendors and food. Membership at the Centre can be purchased for \$30/year, and many programs are free, while some have an additional nominal fee. During consultation, Seniors Centre administrators indicated that the programs are very well attended and that they are looking at renting additional facilities to hold programs, or adding another floor to their building to accommodate the demand for programs.

The Town provides several seniors programs including fitness classes, seniors luncheons, and 'sneakers and speakers' which features listening to a guest speaker, walking, and socializing. The drop-in fitness classes geared to seniors are offered morning to midday at Tony Rose and include body circuit, Zumba gold, gentle yoga, line dancing, chair stretch and more. Aquafit at Tony Rose is a popular class, with regular attendees. Aquafit is also offered at Alder, although the configuration of the parking lot/building makes walking the distance to the pool difficult for some. Seniors also noted that the Alder changerooms are more crowded, which also dissuades them from attending the program. As a busier facility, options to accommodating seniors specific needs at Alder Street should be considered. Program scheduling, for example, may allow for separating seniors from other users in the change rooms before and after programs. Facility considerations are discussed further in the Section 4.0.

The library also provides a number of programs for adults and seniors including tech help, Orange Threads (knit, crochet, cross stitch and books), Coffee Conversation and Books held at local coffee shops, a Storytelling Series, and the 100% Certainty Project, a book club centred on conversations about death.

Interest

The success of the Seniors Centre, Town and library programs was reflected in community consultations, as seniors were not in the top three groups in need of programming in either survey, or at the open house. In the telephone survey, 13% indicated interest in new/expanded programs for seniors 65+, and 68% indicated not applicable (Figure 3-12). Interest for adults 55-64 was slightly higher at 18%, and selection of not applicable was almost equal at 67% (Figure 3-12). Numbers in the online survey were slightly higher with 27% indicating an interest in programs for seniors, and 52% indicating not applicable. Additionally, the "family/all ages" category (which can include seniors) was indicated in the top three population groups in need of programs in the online survey, (56%) and at the open house (9 votes), and 46% of respondents in the telephone survey, indicated they are most interested in programs geared to families/ all-ages. Family/all-ages programming is discussed in the following section.





Assessment and Recommendations

Physical activity targets remain the same for adults as they age beyond 65 (150 minutes per week²¹), and physical activity becomes even more important to healthy aging as it helps strengthen bones, reduces the incidence of falls and the severity of injury from falls, and slows cognitive decline.²² Seniors are also at heightened risk²³ for loneliness and isolation, and recreation programs (both sport and nonsport) play an important role in combating that risk by providing social interaction.

Certainly, some family/all-ages programs would be truly suitable for all ages - from small children to adults over 65 years old - such as outdoor concerts or special events. It is not clear from consultations, however, if seniors are interested in programming that involves teens or children. Despite the potential benefits of intergenerational programming (e.g. by strengthening social and family networks and reducing loneliness and isolation), providing intergenerational programs may not prove popular. For example, a Town staff member mentioned in consultations that attendees of the seniors "sneakers and speakers" series,

- 21 https://www.participaction.com/en-ca/ benefits-and-guidelines/adults-65-plus
- 22 https://participaction.cdn.prismic.io/ participaction/ab4a4d1a-35a3-40f1-9220-7b033ae21490_2019_ParticipACTION_ Report_Card_on_Physical_Activity_for_Adults. pdf
- 23 https://participaction.cdn.prismic.io/ participaction/ab4a4d1a-35a3-40f1-9220-7b033ae21490_2019_ParticipACTION_ Report_Card_on_Physical_Activity_for_Adults. pdf

did not support a proposal to engage youth speakers. Given the extent and success of the programming provided by the 'seniors-only' Seniors Centre, and their interest in expanding their services, an appropriate role for the Town may be a more formal partnership, in which the municipality provides space for the Centre to operate its programs.

Household Interest:

HOUSEHOLD SURVEY

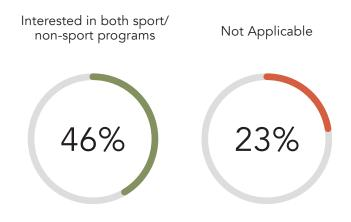


Figure 3-13: Telephone survey results of interest in programs for families/all ages

ry	 Seniors are well served by the Orangeville Seniors Centre, which offers approximately 30 programs including, sport, learning and social programs. In addition, the Town and Library offer a number of programs geared to seniors.
Summary	 The Seniors Centre programs are running at capacity and the Centre is looking to expand its space, or find new space to accommodate the demand
Su	 Interest in seniors programs was low in the telephone and online surveys, relative to other population groups, which could reflect the already substantial offerings available.
	 Family/all-ages programming should be designed with seniors in mind
suc	 The Town should partner with the Seniors Centre to support seniors programming, using available space in Town facilities and administered and organized by the Seniors Centre.
ndatio	 Continue to provide aquafit classes and facilitate participation by making necessary changes to program schedules/facilities to improve age-friendliness
Recommendations	- Ensure that "family/all-ages" events and programs are accessible and inclusive of seniors
Reco	

Figure 3-14: Seniors summary and recommendations

Families/All Ages

Supply

Programming for families/all-ages in Orangeville is fairly limited. The Town currently offers one family yoga program. Families can also participate in activities together at Town events such as the Canada Day and Family Day events, and movie nights, which are discussed below.

There are also many opportunities in Town for families to engage in sport or non-sport recreation independently, for example, playing sports at Town parks and outdoor facilities (when they are not booked), ice skating, cycling, picnicking, family swims, visiting the library, etc.

Interest

There was very strong support (Figure 3-15) for family programs in the surveys, with 46% indicating interest in the telephone survey, and 55% in the online survey. Both had relatively low percentages indicating 'not applicable'; 23% in the telephone, and 21.5% in the online survey.

Assessment and Recommendations

The comparative analysis of 11 municipalities revealed that 7 (including Orangeville), offer programming for family participation. Programs include yoga, Zumba, taekwondo, art, cooking, and swimming. Additional suggestions for family/all-ages programming are discussed in the "non-sport programming" section to follow. Offering family/all-ages programs, particularly if they are low-cost or free, would address many of the recreation trends discussed previously, including:

- providing opportunities for physical activity that parents can participate in with their children, eliminating the need to find, and pay for, child care
- expanding options to participate in community programs for populations at risk such as teen girls, low income families, seniors, and people with developmental disabilities.
- allowing family members to act as support people for their children, parents, brother, sisters, etc. who require assistance to participate
- promoting and supporting time spent outdoors and/or being active (for events that are outdoor and/or involve physical activity)
- facilitating age-friendliness through intergenerational interaction

Benefits of family leisure have been recorded extensively in research, including family cohesion, marital stability, overall satisfaction with family life, and as an important vehicle for child development.²⁴ Experts on family leisure provide the following tips on successfully executing programs for full-family participation, including for those with differing abilities:

²⁴ https://pdfs.semanticscholar.org/1d7c/4d c6012238d34986b3f316005bd2649ae189. pdf



Figure 3-15: Interest in expanded families/all-ages programs is high in Orangeville

- offering a variety of programs that include physical activities, arts, social activities, special events etc.
- designing programs to accommodate a wide range of family compositions, including members of different ages, skill levels, and abilities
- training staff to support the active involvement of families who may have varying support needs.
- hiring therapeutic recreation specialists to collaboratively plan and implement programs for families.²⁵

 being mindful that less is more: too much information can overwhelm and distract for a family audience; keep content simple and clear²⁶

26 https://engagefamilies.org/create-content/ less-is-more/

²⁵ https://pdfs.semanticscholar.org/1d7c/4d c6012238d34986b3f316005bd2649ae189. pdf

Figure 3-16: Families and all-ages summary and recommendations

Non-Sport Programming

Supply

As mentioned previously, the Town provides some non-sport programming for the preschool and child age groups including cooking, crafts, babysitting safety courses, and hang-outs or socials for children/teens ages 6 to 14 years, with different themes and activities. The Library provides additional literacy focused programs for preschoolers and families including Ready to Read, Lego Building, Family Movie Matinee, Paws to Read, TD Summer Reading Club, and Club Art. The library also offers programs for tweens and teens including Teen Advisory Group, Tween club and Battle of the Books, and for adults and seniors, including various book clubs, Orange Threads, and Tech Help.

There is a range of art, music and dance programming provided by private entities in Town that serve all ages. For example, Theatre Orangeville is an established theatre company that typically produces 6 shows per year, and also runs after-school and summer programs for children. Almost all private providers offer programs for children and teens, with fewer offering programs for adults and preschoolers.

Interest

As discussed throughout this chapter, respondents to both telephone and online surveys indicated strong interest for nonsport programming for all age groups, where non-sport programming includes activities such as visual arts, music, culture, crafts, skills development, education, social activities, food and nutrition, etc.

Interest in non-sport programs (as indicated when respondents selected "both sport and non-sport programming")²⁷ was highest for the same age groups in both telephone and online surveys: preschool (0-5 years; 36% and 42% respectively), children (6-13 years; 29%, 70%), adults (25-54 years; 36%, 48%), and family/all ages (46%, 55%) (Table 3-1).

Assessment and Recommendations

Arts, culture and heritage programming has sometimes been overshadowed by the prevailing focus on the physical activity aspects of recreation for health. A Framework for Recreation, however, includes these interests as part of its renewed definition of recreation. Moreover, despite a relatively low profile, community recreation has traditionally included arts, culture and heritage services. This area of programming is quite broad and includes both participants and spectators in the performing and visual arts. Culture and heritage programming comprises that which can be of interest to both local residents and visitors. The potential range of programming in this area is essentially limitless, providing appropriate facilities and resources are available to operate them.

A rapidly growing programming area focuses on food: gardening, cooking and nutrition skills. Programs can range from workshops and demonstrations to recurring community kitchens that work intensively with a group of participants to build skills over time. Programs featuring various ethic cuisines and targeted to adults, children, seniors and youth are delivered in a balanced way to encourage food and nutrition education for all. As lifestyles in general have trended increasingly to compromised nutrition and a decline in meal preparation, most people can benefit from improved food literacy.

A review of non-sport programming in comparable municipalities revealed a wide variety of programs for all ages, particularly for teens, adults and seniors, including a number that would be both new and potentially suitable for Orangeville (see Table 3-2).

These programs can be provided as short duration or weekly sessions. To test new programs, the Town could pilot a series of onetime work-sessions on various topics to assess interest, using registrations and post-workshop questionnaires to gauge participants interest in continuing with similar programs, and/or in new topic areas. Some program ideas (offered in comparable municipalities) for the target age groups from the surveys include:

 Preschool and children: learning (e.g. little doctors, little chemists, little botanists, little ecologists, little paleontologists); introductory music and dance lessons; makerspace/STEAM

Age	Non-Sport % (telephone)	Both Sport and Non-Sport % (telephone)	Non-Sport % (online)	Both Sport and Non-Sport % (online)
Preschool (0-5)	5%	36%	-	42%
Child (6-13)	5%	29%	-	70%
Teen (14-17)	4%	19%	-	36%
Adult (25-54)	11%	36%	8%	48%
Senior (65+)	10%	13%	6%	27%
Parent and Tot	8%	26%	9%	34%
Families/All Ages	16%	46%	6%	55%

Table 3-1: Interest in non-sport programming

- Adults: adult-geared learning (e.g. essential oils 101, cooking, woodworking, visual art, language, canning and food preservation, cheesemaking, chocolate making, photography, etc.)
- Family/all ages: gardening, art, music, learning, etc.
- Teens: while teens were not mentioned as a key group with interest in new non-sport programming, it may be worthwhile to try engaging teens in recreation programs such as teenoriented learning (entrepreneurship, leadership, other resume-building courses, etc.), fashion/sewing, gardening, games and video games, etc.

Considering that the types of programs offered are essentially limitless, provided there are suitable spaces and instructors available, the Town should pursue partnerships with individuals, community groups/organizations, and businesses that are interested in implementing these types of programs. Arrangements may involve, for example, the partner providing a facility to host a program (e.g., a commercial kitchen), and/or their expertise in the subject matter (e.g. art, music, etc.), and the Town can provide space, and/or other types of assistance (e.g. administrative, promotion, registration, etc.).

Non-sport programs offered in comparable municipalities	Target Populations	Provided in Orangeville
Visual Arts (water colours)	All	Y
Drama	All	
Music	6 and up	
Language	Adult	
Learning	Preschool, Child	
Luncheon	Senior	Y
Woodshop	Adult, Senior	
Reading and writing	Preschool, Child, Teen	Y
Antiquing	Adult, Senior	
Essentials 101	Adult, Senior	
Gardening	Teen, Adult, Senior	
Games (video games, trivia, bingo, etc)	Teen, Senior	
Cooking, baking	All	
STEAM	Preschool, Child, Teen	
Tech help	Senior	
Entrepreneurship	Teen/Adult	
Photography	Teen, Adult, Senior	
Sewing	Teen, Adult, Senior	
Canning, food preservation	Adult, Senior	
Fashion	Teen	
Cheesemaking	Adult, Senior	
Card making	Senior	
Chocolate making workshop	Adult, Senior	

 Table 3-2:
 Sample of non-sport programs offered in other municipalities

	 The Town provides some non-sport programming for the preschool, children, and teen age groups. The Library provides additional literacy-focused programs for preschoolers and families, and there is a range of art, music and dance programming provided by private entities in Town that serve all ages.
Summary	 Survey respondents indicated interest in more non-sport programming, particularly for the following age groups: preschool, children, adults, and family/all-ages.
Sum	 Non-sport programming options include, drama, visual arts, general interest/hobbies, gardening, cooking, baking, learning, etc.
	 These programs can be provided as short duration (e.g., 3-hour weekend) or weekly sessions. To test new programs, the Town could pilot a series of one-time sessions in various topics to assess interest, using registrations and post-workshop questionnaires to gauge participants interest in continuing with similar programs, and/or in new topic areas
su	 Pilot new non-sport programming (particularly for adults, seniors, and family/all-ages) using a short duration model
Recommendations	 Actively pursue partnership opportunities with community organizations and businesses to develop and implement non-sport programming

Figure 3-17: Non-sport programming summary and recommendations

Events

Supply

Events can play an important role in addressing the evident needs for non-sport, free/low-cost and all-ages/family programming. All current Town-organized events are geared to all-ages/ family and are non-sport-based, and all events are free to attend, except for the Blues and Jazz Festival, which has a fee of \$5 per person, with children aged 12 and under free. Townorganized events include:

- Christmas in the Park
- Blues and Jazz Festival
- Santa Claus Parade
- Rib Fest
- Canada Day
- Family Day
- Movie nights

Interest

Reflecting the importance of these events to the community, both telephone and online surveys reported high attendance at the events: Christmas in the Park (73% telephone; 81% online), Blues and Jazz Festival (69%; 71%), Santa Claus Parade (68%; 69%), Rib fest (58%; 63%), Canada Day (35%; 38%), Family Day (26%; 23%). Movie nights were not included the survey, but consultation with Town staff indicated they are also well-attended.

Volunteer groups consulted agreed that Town events have been successful, and think that the number of events organized by the Town is sufficient. They agreed the Town should not focus its efforts on expanding event offerings, to avoid competing with non-municipal providers. Council and staff consulted generally concurred with the view that the Town puts considerable effort into events, and should not expand offerings, but rather focus on further enhancing existing events. If the Town decides to develop new events in future, some Council and staff felt that they should be tourismgenerating.

Assessment and Recommendations

There is no hard line between community and tourist/visitor-oriented events in terms of who attends/participates, although events can be geared one way or the other. Indeed, any event - if effectively promoted - has potential to attract visitors from outside the community. The primary distinction between a tourismgenerating versus a community-geared event, is the objective or purpose of providing the event. Is the intent to draw visitors/generate revenue, or to build a sense of community? Local events are important to community building and offer opportunities for residents in different areas of the Town to come together. For visitor-directed events, in particular, satisfying the expectations of tourists needs to be considered - particularly as word-of-mouth is a reliable source of promotion.

The purpose of the event determines the involvement of providers at various levels to develop, finance, and deliver the event (e.g., neighbourhood or Town-serving volunteer group, the Town, the County, commercial sector, etc.). Therefore, the Town should collaborate with the County and/ or neighbouring municipalities to determine future directions for tourism-generating events, based on:

- identifying specific objectives related to tourism vs. local event development and criteria to determine when a local event takes on a tourism-orientation and, therefore, requires additional support from the other parties (e.g. County, non-profit, volunteer group etc.)
- choosing appropriate, locally-specific themes, and/or popular established events to focus and build on
- evaluating the current situation in terms of themes, participation trends, access to appropriate facilities, availability of supporting amenities, service duplications, etc.
- opportunities to coordinate and/or
 'piggy-back' smaller events with other recreation initiatives

Tourism/visitor initiatives should be pursued with the County's involvement and support, to ensure available funding is directed to local efforts that benefit larger tourism objectives, and to integrate a regional perspective in planning, promoting and delivering these experiences. In this vein, Dufferin County has recently ended a long-term partnership with the non-profit marketing organization, Hills of Headwaters Tourism Association, and has indicated interest in partnering directly with the Town of Orangeville on tourism initiatives going forward.²⁸

Orangeville has limited accommodations for overnight visitors but additional services are located nearby in Mono and Caledon, including many picturesque bed and breakfasts, with additional hotels/motels available in Brampton. "Visitor packages" might be arranged with nearby motels/hotels and bed and breakfasts outside the Town that include the cost of visits to destinations/events/experiences like those described here. Nevertheless, the lack of overnight accommodations should not be a major deterrent to potential visitors, as Orangeville is within a 1 to 1.5 hour drive of much of the GTA, making it an attractive and easy location for day trips.

Ideally, tourism initiatives should focus on several themes that can be built and promoted as Orangeville-specific. The first step, therefore, is to identify existing events/themes that are unique to Orangeville and amenable to tourism objectives. For example, Orangeville already attracts out of Town visitors (and residents) to shows at Theatre Orangeville, the Blues and Jazz Festival and the Rotary Ribfest. Taste of Orangeville is a newer, smaller event that nonetheless has potential to grow due to Orangeville's many quality restaurants, and opportunities to piggy-back or partner with other attractions (such as 'dinner and a show' with Theatre Orangeville for example). An added benefit of a Taste of Orangeville/ Theatre Orangeville collaboration is that it can

²⁸ https://www.orangeville.com/newsstory/9610395-dufferin-county-caledon-saygoodbye-to-headwaters-tourism/

occur in the winter months, expanding tourist interest year-round. Christmas in the Park is another winter attraction that is popular with residents that could be combined in a package with other experiences. Another unique feature of Orangeville is the series of wood sculptures around Town by local artists. The Town has offered bus tours around Orangeville to view the sculptures in the past, which could be another attraction to feature in a visitor package, and that could hold year-round relevance, while also serving to support and promote local arts and culture.

Historic places and buildings also have great potential for interpretative programs via plaques and signage along travel routes and at individual properties/structures. Taking advantage of the fact that many of its historic buildings are located in the downtown, along Broadway,²⁹ Orangeville provides maps for selfdirected historic walking tours. The Orangeville Theatre and downtown library branch are also located in historic buildings, creating an opportunity to combine heritage tourism interests in a visitor package. In addition to interpretative signs of heritage buildings and historic interest points, effective wayfinding signage in general is essential to a positive visitor experience.

		 Events can play an important role in addressing needs for non-sport, free/low cost and all-ages/ family programming.
Ŋ	 All current Town-organized events are geared to all-ages/family, are non-sport-based, and most are free to attend 	
Cimmo		 Town events are well-attended. Council and staff agreed there is not a need to expand the number of events, but rather focus on further enhancing the existing events. If the Town decides to develop new events in future, some Council and staff felt that they should be tourism- generating.
		 Tourism/visitor initiatives should be pursued with the County's involvement and support, to ensure available funding is directed to local efforts that benefit larger tourism objectives, and to integrate a regional perspective in planning, promoting and delivering these experiences
Recommendations	<u>0</u>	 Continue to work with the Dufferin County, and neighbouring municipalities and other partners to strategize, plan, and offer visitor-directed events.
		 The Town should take the lead in determining, along with Dufferin County, Orangeville's tourism objectives with relevant public agencies, local volunteer groups, interested commercial operators, etc.
		 Work with the Town's Economic Development and Culture Division and support efforts to create a variety of visitor packages.
Reco		 Work with the Town's Economic Development and Culture Division to improve/expand marketing of Town events.

Figure 3-18: Events summary and recommendations

3.3 Program Delivery

Program delivery is one component of the larger recreation delivery system, which is discussed in detail in Section 6. This discussion considers aspects of service delivery specific to programs, such as programming partnerships and program planning and evaluation. Other considerations that encompass not only programming, but parks and facilities (e.g. inclusivity, accessibility, affordability, regional collaboration etc.) are discussed in Section 6.

Partnerships

Partnerships are becoming increasingly important and prevalent in municipal recreation programming. Partnerships allow for greater efficiency by sharing resources and optimizing use of existing facilities/programming capacity, and reducing service duplication and costs. In addition, partnerships are an opportunity for continual community engagement, to receive feedback and respond accordingly, and a way for the Town to maintain 'ears on the street'. Orangeville currently works with a number of community partners in different capacities to deliver recreation programming:

- Orangeville and District Seniors
 Centre: As discussed previously, the organization operates, maintains and programs the Senior Centre, which is owned by Town.
- Dufferin Child and Family Services: offers inclusion help in camps, and subsidizes swim passes for people with special needs. In previous years inclusion help consisted of 1:1 staffing

for participants with special needs. In 2019, this model was reduced to 1:3 staffing support, which reportedly led to increasing challenges in delivering assistance.

- Credit Valley Conservation Authority (CVC): works with the Town to deliver various programs at Island Lake Conservation Area, such as summer day camps in August, Canada Day celebrations (free parking and access to park, space for fireworks), free park membership passes at the library, allowing residents on foot or bike to enter the park free (through Home Hardware parking lot), the floating stage (constructed two years ago, through a partnership with Theatre Orangeville and funding by the Rotary Club) used by Blues and Jazz Festival, Canada Day concert, the Midsummer Night's Dream performance, etc. CVC is looking to expand shelter areas to provide more space for Town use (e.g. for camps), and to improve accessibility of trails.
- Theatre Orangeville: The Opera House, connected to Town Hall, is owned by the Town (and part of the building is occupied by municipal offices). The Theatre Company runs the Opera House portion.
- Orangeville BIA: Would like to work on some projects with the Town in the downtown core (e.g. movie nights downtown), and is interested in being

more actively is involved with Town initiatives in the downtown

Other potential programming partners in the Town include:

- Salvation Army, Compass Community Church, Athletes Institute and Teen Ranch: all have space and programs that could be leveraged through a partnership with the Town
- Dufferin County Cultural Resource Circle (DCCRC): The DCCRC works to support the culture of Orangeville/Dufferin County's Indigenous population. They recently partnered with the Town to create the medicine wheel garden adjacent to Bravery Park. They indicated an interest in partnering with the Town to apply for Federal/Provincial grants open to Indigenous peoples to expand

recreation and event facilities in Town to help serve the Indigenous population.

 Special Olympics Ontario via the Dufferin County chapter

Volunteer organizations and sports clubs agreed that where they are willing to contribute funding for facility upgrades (through their own user fees or fundraising initiatives). They are of the opinion that the Town should take the lead in planning and executing improvement projects. The funding provided by community groups should not be considered replacement for funding from the Town, but as an addition.

Summary	 Partnerships allow for greater efficiency, less duplication, reduced costs, and continual community engagement by increasing the lines of communication between the Town, the community partners, and participants in programs. The Town currently partners with a number of organizations including Dufferin County, the
Ē	Seniors Centre, CVC, Theatre Orangeville, sports clubs and others to deliver programs
Su	- Existing partners/potential partners feel the Town should take a leadership role in partnerships
ions	 Continue to actively seek out partnership opportunities with community businesses, organizations, and agencies interested in contributing to recreation programming
Recommendations	 The Town should take the lead in pursuing, formalizing, and managing programming partnerships.



Program Planning and Evaluation

The following highlights key considerations specific to program planning and evaluation, many of which the Town includes in its current practices.

- monitor program registrations, participation levels and wait lists to determine program popularity;
- conduct pre and post-program surveys to compare expectations to resulting experiences, and to identify specific improvements to be made in design and delivery, including promotion and advertising;
- provide on-site (e.g. suggestion boxes) or online (e.g. Facebook, Town website) for immediate feedback during program season;

- hold periodic focus groups/meetings with residents (participants and nonparticipants) to determine new/revised program requirements, including solicited input from key target groups such as newcomers, low-income residents, at-risk residents, girls and women, teens, people with special needs etc.
- establish recurring individual or group meetings with programming partners to ensure that communication and consultation is occurring regularly
- conduct ongoing research to identify and integrate relevant, evidence-based trends in programming; in design and delivery

Summary	 The Town should monitor registration levels, wait lists, and attendance, as well as offering multiple opportunities for participants to provide feedback/evaluation Solicit feedback from key groups such as newcomers, low-income residents, at-risk residents, girls and women, teens, people with special needs etc. Conduct ongoing research and meetings with community programming partners to address concerns and integrate relevant changes to programming
Recommendations	 Expand program evaluation and development practices to include focus groups with target populations (e.g. newcomers, low-income residents, at-risk residents, girls and women, teens, people with special needs etc.)



Facilities





4.0 Facilities

4.1 Approach to the Assessment

Strategic Directions

The facilities assessment comprises a comprehensive, strategic approach to meeting current and future community needs. It treats both Alder Recreation Centre and Tony Rose Memorial Sports Centre as the primary indoor/ outdoor community recreation hubs that will contribute to diversifying sport, and recreation, arts and culture. This dual-hub approach is particularly attractive, given: a) the historic importance of Tony Rose to the community, and b) the potential to integrate adjacent secondary school facilities as part of these hubs through partnerships with the Upper Grand District School Board. These two primary hubs, and facilities in other locations throughout the Town, will play complementary roles in service provision.

Scope of the Assessment

In keeping with the Town's role in recreation service provision, as discussed in the delivery system (see Section 6.0), the assessment focuses on meeting the need for facilities to accommodate and support community-based activity. Decisions to surpass this level of provision and accommodate high calibre sport tourism events should be based on formal policy that includes economic development goals, and is supported by business plans developed by proponents to justify the additional capital investment and ongoing operating costs.

Confirming Actual Demand

The assessments are based on current levels of use and reasonable assumptions about the future. As such, they are valid indicators of future facility requirements. At the same time, there are factors that available information cannot provide, and potential changes in the market that will affect actual demand. Monitoring and confirming unmet demand for facilities throughout the term of the Plan, therefore, will be necessary to aligning final decisions for provision with actual need.

4.2 Potential Redevelopment of Alder Street Recreation Centre & Tony Rose Memorial Sports Centre

Background

The Town's major indoor recreation facilities are currently housed and duplicated in two facilities: Alder Street Recreation Centre and Tony Rose Memorial Sports Centre. As the much older of the two facilities, and documented in the 2014 Indoor Facility Assessment Study¹, the arenas and pool at Tony Rose are at the end of their lifecycles and decisions on their future are required. The 2014 Study came to the following conclusions:

- After completing a five-year arena monitoring exercise, undertake a comprehensive engineering review of the Tony Rose Rink B in 2019 to determine the feasibility and cost of lifecycle investments required to either retain the ice pad for arena use or repurpose Rink B to a warm-use facility.
- Consider repurposing the aquatics centre at the Tony Rose Memorial Sports Centre to provide space for a wide range of floor-based recreational activities geared to all age groups and interests (with priority possibly assigned to youth and/or older adults). However, if the Town decides to retain the aquatic centre at Tony Rose Memorial Centre,

the rationale for doing so should be on the basis that:

- Attendance, program participation and utilization rates continue to grow based upon sound aquatics scheduling practices at both municipal aquatic centres;
- It is the intention of the Town to achieve an over-supply of facilities to increase recreational objectives by providing surplus programming capacity and geographic coverage despite there being sufficient capacity at the newer Alder Recreation Centre pool tanks;
- It recognizes there will be an inability at the current location to address growing demands for warmwater uses unless undertaking a capitally intensive expansion;
- The financial investment associated with \$800,000 in basic capital improvements along with the average annual operating deficit of \$200,000 is appropriate to provide the benefit associated with the aforementioned over-supply;
- Aquatics is deemed to be a higher priority community need at Tony Rose (Figure 4-1) than other possible uses such as spaces for general purpose activities, older adult and youth programming, studio-based fitness, and/or administrative use.

In the years since the above-noted 2014 study, the challenges associated with continued use of the arenas and pools at Tony Rose have increased. The report indicated the need for \$800,000 in basic capital improvements. Of particular concern now is the HVAC system, which is no longer able to clear noxious gases from the water surface.

For the Town's arenas, a review of use and revenues from 2014/15 to 2018/19 reveals an overall 8% increase in hours of ice use. At the same time, total revenues decreased by almost 12% for the same period, due to the loss of Jr. A hockey and lower paying uses replacing higher paying renters. With less revenue available to offset the increasing costs of operating two separate recreation centres, consolidating and co-locating all major facilities at Alder Street is more feasible. Table 4-1 summarizes household survey results for the Master Plan on current use of, and opinions on additional need for, aquatic and arena facilities at both Alder Street and Tony Rose Recreation Centres.

It is important to note that, in both surveys, the total numbers of responses (R) indicating facility use are noticeably less for Tony Rose than for Alder Street (Figure 4-2). In both surveys, between 13% and 18% of responses indicated the need for more aquatic facilities and/or arenas, with total responses from the online survey almost double that of the random sample survey.

Consultation also revealed that residents in general, and users in particular, are very attached to the Tony Rose Memorial Sports



Figure 4-1: Lane pool at Tony Rose

Facility	Currently Use			Need for Additional Facilities		
	Telep	hone	On	Online		Online (R=635)
	Alder	Tony	Alder	Tony Rose		
	(R=579)	Rose (R=369)	(R=1,763)	(R=1,084)		
Pools					18%	13%
leisure	49%	-	49%	-		
lap	33%	46%	39%	38%		
Arena (ice-in)	38%	40%	60%	42%	14%	15%
Arena (ice- out)	16%	16%	23%	18%		

 Table 4-1:
 Survey results on use of/need for arenas and aquatic facilities

* R represents number of responses since participants were able to select more than one

Centre, and so are concerned about its potential loss. The fact the Centre continues to be used is deemed by some as evidence it must be retained, and that to close or repurpose it would result in an undersupply of aquatic facilities and indoor ice pads. At the same time, requested improvements to facilities at Tony Rose B Rink reinforce the fact that considerable investment is needed to satisfy users. Several groups reported the need for larger dressing rooms and more spectator seating/viewing area, and clocks, sound system and lighting improvements are needed.

Regardless of the levels of use of the pool and arenas at Tony Rose, the facilities are at the end of their lifecycles. Consequently, costs to continue to repair, maintain and operate will escalate without significantly improving their functionality. Health and safety issues, in particular, present significant costs to address. While community attachment to the Centre is understandable, the investment that is - and will continue to be - required to maintain a 48-year-old facility is not the best use of municipal resources.

The future of the Tony Rose Memorial Sports Centre is directly tied to proposed facility development/redevelopment at Alder Street Recreation Centre - particularly in relation to maintaining a comparable supply of indoor ice and aquatic facilities. The following analyses consider individual facility components currently in place at both Centres, as well as potential additional, repurposed and/or improved facilities for each location, as part of a coordinated strategy to optimizing the future service of both Centres to the community. In



Figure 4-2: Current facility use - Online survey data

each section, information on relevant proposed facility changes at both Alder Street Recreation Centre and Tony Rose Memorial Sports Centre are identified at the outset of the discussion.

Arenas

The following relates proposed arena facility changes at Alder and Tony Rose.

Facility Changes at Alder Street Recreation Centre	Facility Changes at Tony Rose Memorial Sports Centre		
 add a third 185' x 85' ice pad 	– remove B rink		
 add a 85' x 85' mini training/leisure pad 	 assess repurposing A rink 		
Table 4-2: Facility changes at Alder and Tony			

Rose

As noted above, there is concern in the community that the loss of indoor ice at Tony Rose will result in an overall shortage of facilities in the Town. It was also suggested this deficiency would be exacerbated in the future, as the population in the regional market increases.

The proposed facility changes identified here show there will be no loss in the total number of ice pads in Orangeville (Table 4-2). Two new pads will be added to the Alder Street Recreation Centre, for a total of four at that location. One of the two new proposed pads is a multi-use facility for programs and activities that do not require a regulation pad.

The assessment of need for additional ice pads during the term of the Master Plan is discussed under the following main headings:

- current and projected future ice use
- current and projected future floor use

- future facility requirements
- comparative supply
- summary and recommendations

Current and Projected Future Ice Use

Current Ice Use

Table 4-3 on the following page summarizes scheduled use of the four ice pads from 2019/20 Town data, and total prime time use of pads at each location, as reported by the user groups that responded to the survey.

These data illustrate several points:

- All four pads are used at or near capacity throughout the week during prime time, which comprises 53 hours per week per pad.
- In relation to total weekly operating hours scheduled, both pads at Tony Rose are noticeably less well used than those at Alder Street.
- Tony Rose B Rink is the least used of all four pads both in terms of total weekly hours and prime time.
- Among user groups responding to the survey, prime time use by youth hockey alone accounts for a total of 153.5 hours (78.5 + 75) or 2.9 prime time 'pad equivalents' (153.5/53).
- All prime time use for hockey equates to 3.1 prime time pad equivalents (164.5/53).
- Current demand is being met by available facilities.

Collectively, these findings suggest that aside from prime time use, the pads at Tony Rose are not the first choice among user groups when scheduling ice. At the same time, total weekly prime time use now requires four pads. The addition of a third 'traditional' (185' x 85') ice pad at Alder Street will meet a portion of existing demand, largely as a simple lateral transfer. One adult group reported interest in scheduling 1 additional hour of weekly use, and Orangeville Girls' Hockey indicated the transfer of up to 2 hours of use outside Town to local arenas. Potential additional prime time use by responding groups for more than 3 pads, therefore, would total 8.3 hours per week (0.1 of 53 hours + 3 additional hours).

Redistribution of Current Ice Use

The addition of an 85' x 85' mini training/ leisure pad as the fourth ice surface at Alder Street Recreation Centre will reduce prime time demand for the three 'traditional' pads. This will improve capacity to accommodate increased use in both the short and long terms. This training/leisure pad will accommodate:

- non-hockey related programming such as public skate, figure skating, learn-toskate, etc.
- introductory hockey programs/activities for entry level players
- training/cross-training programs such as power skating

This facility will allow current and future use of the four existing pads to be redistributed in a manner that better matches use/activity to

		Alder		Tony	Tony Rose	
		Red Rink	Green Rink	A Rink	B Rink	
se	Total Hours Scheduled 2019/20**	88.5	88.5	79.5	64	
ed U	% Total Hours Used 2019/20**	72%	72%	65%	52%	
Scheduled Use	% Prime Time Used 2018/19***					
Sc	Weekdays	100%	98%	100%	98%	
	Weekends	100%	91%	96%	89%	
	Reported Total Youth Hockey Group Prime Time Use	78.5	hours	75 ho	ours	
	Reported Total Hockey Group Prime Time Use	87.5 hours		77 ho	ours	
	Reported Need for Additional Prime Time Use		3 hours	3		
Tabla	4-3. Scheduled and Reported Week					

Table 4-3:Scheduled and Reported Weekly Ice Use

* includes ice maintenance

**Operating hours: 6 am - 11:30 pm every day = 122.5 operating hours per pad per week

***Prime time: M-F: 5-10 pm + Weekends: 8 am - 10 pm = 53 hours per pad per week

Youth Hockey groups reporting: Orangeville Minor Hockey, Orangeville Girls Hockey.

Adult Hockey groups reporting: Orangeville Wolves, Orangeville Oldtimers Hockey League, Lou's Crew,

Eichhorn Hockey, Chuck and the Boys, Orangeville Oldtimers Hockey

the ice pad. A review of the 2019/20 schedule shows the following total weekly hours for programs/activities that could be candidates for relocation to the multi-purpose pad.

- open skates (public, adult, family, tiny tots): 23.5 hours
- learn to skate: 18.5 hours
- hockey skills: 3 hours
- private power skate: 3 hours
- figure skating: 7 hours
- shinny (supervised, ages 5 -13): 4 hours

Hours for these programs/activities total 59, of which 17.5 hours (30%) are scheduled during prime time. These figures do not include hours for entry-level minor boys and girls hockey, the time allocations for which cannot be determined from block bookings for these organizations. However, shifting the relevant activities that occupy prime time on existing pads to the multi-purpose pad would increase the prime time available for older age group hockey programs.

Using the current definition and use of prime time at the four existing pads, and adding reported demand for additional prime time (from Table 4-3), represents a total of 207 hours per week of prime time use that needs to be accommodated now (204 of 212 hours + 3 hours additional time needed).² Removing the above 17.5 hours of prime time from this total and allocating it to the training/pleasure pad leaves 189.5 hours of prime time to be accommodated on the remaining three pads at Alder Street or 63.2 hours per pad (189.5 hours/3 pads). This is 10.2 hours per pad or 30.6 total in excess of currently available prime time at 53 hours per week per pad.

Future Demand for Ice

The following estimates of future demand use 189.5 (the hours of prime time to be accommodated now on three traditional pads) as the basis for per capita supply. These hours include demand generated by non-residents.




Figure 4-3: 2020 - 2030 future demand for ice

This figure illustrates the future demand for 4.1 traditional ice pads, including existing facilities

² percentage of weekday and weekend use per pad = 204 hours; 212 is all total prime time (4 x 53)

- The Town of Orangeville's 2020 population is 29,220.³ Current demand for prime-time ice of 189.5 hours per week represents a .006 per capita supply ratio of prime time.
- Applying this ratio to the Town's projected 2030 population of 36,490 produces weekly demand for 219 hours of prime time or 4.1 traditional ice pads (219 hours/53 hours/pad), which is 1.1 pad more than will be available at Alder Street (Figure 4-3)

This calculation assumes consistent levels of participation in ice activities and proportions of non-resident representation in ice users throughout the term of the Plan. Population aging, however, will likely contribute to declining participation in ice sports. Figure 2-2 in section 2 shows that by 2030, the proportions of County residents in age cohorts over 59 years will exceed their shares of the population in 2016. Conversely, there will be lower proportions in the child, youth and young adult age cohorts - i.e., those most likely to comprise the majority of ice users. While it is not possible to calculate a resulting hourly reduction in demand for ice use that this degree of aging will produce, it does not support inflating demand beyond one additional ice pad during the Plan's term.

Current and Projected Future Floor Use

Table 4-4 below summarizes total prime time use of arena floors during ice-out at each location, as reported by the user groups that responded to the survey. One hundred and sixteen (116) hours per week represents 2.2 arena floors at 53 hours per week of prime time.

Minor lacrosse indicated interest in transferring 20 hours from outside Orangeville to Town facilities. At the current levels of

	Alder	Tony Rose
Orangeville Jr. B Northmen Lacrosse	8	(4*)
Orangeville Minor Ball Hockey League	10	10
Minor Lacrosse	38	50
Total Both Centre	56	64
Total Both Centres	1	16

User Group

Prime Time Hours Used

*only in mid March to early April before ice comes out at Alder Arena; not included in weekly total

Table 4-4: Reported weekly prime time floor use

^{3 2019} DC Background Study. For the purposes of the facilities analyses, the most recent population data were used over the 2016 Census.

use, however, it would appear this transfer could be accommodated both now and at a redeveloped Alder Street Recreation Centre with three traditional pads. Reported interest in additional prime time was non-specific (e.g., uncertain/don't know; would use lots of additional prime time). Total current and transferred use, at 136 hours per week, represents 2.5 arena floors during ice-out season. Using the same 53 hours of weekly prime time results in 23 hours per week of unused floor time at three pads (53 x 3 - 136).

Total current use of 136 hours represents 0.005 hours per capita (136/29,220). At this level of supply, population growth to the end of the Master Plan's term will generate demand for 182.5 hours of floor time for ball hockey, lacrosse, etc. While this exceeds prime time based on the current 53 hours per week definition (by 0.4 'floors'), as with ice use, actual demand will likely be less than this estimate due to an aging population. The three pads at Alder Street, therefore, will meet these needs. As discussed below, intensifying facility use will accommodate additional floor activity due to future population growth locally and in the regional market.

Minor lacrosse indicated that Tony Rose B Rink is their favourite facility and that it should be retained (Figure 4-4). At the same time, several groups noted the need for improvements, including larger change rooms and more spectator seating. When designing the new arena at Alder Street, therefore, organized floor users at Tony Rose should be consulted to optimize replacement facilities and amenities.



Figure 4-4: Tony Rose B Rink

Interest in a year round floor facility was indicated, particularly to support tournament activity. This consideration is addressed in relation to repurposing A Rink at Tony Rose.

Future Facility Requirements

The foregoing assessment points to the need for one additional 'traditional' ice pad during the term of the Master Plan to serve the Town of Orangeville, bringing the total to four. This assumes that prime time remains at 53 hours per week. The need for arena floor use during the ice-out season can be met with the three pads that will be provided at Alder Street.

One new pad could accommodate Town needs and a portion of non-resident demand [see page 158 on regional serving facilities]. Providing a fourth 'traditional' pad in the short or medium terms, however, is not warranted for the following reasons:

- There is potential to intensify the use of the existing ice pads before considering adding another to supply.
- Actual demand for a fourth pad will be a combination of the outcomes of redistributing ice uses at the two new pads at Alder Street and growth in subsequent demand.

Intensifying the use of existing pads: Prime time is a reflection of peak demand for ice use, which has changed in recent years. Fifty-three hours of weekly prime time is a narrow 'definition.' Historically, prime time was generally assumed to be at least 65 hours per week, and included more hours in the mornings and evenings.

Within current operating hours at Orangeville's four pads, there is a total of 42.5 hours available for booking in the mornings between 6 am and 8 am, and 45 hours after the latest bookings to 11:30 pm. Shifting the programs that serve older age groups to later hours in the evenings could free up earlier prime time for children and youth. Holding more early morning practices, and related training programs would free up time for late afternoon and evening use. Currently there are 5 hours of ice use that occur before 8 am: 3 hours for hockey skills and 2 hours for figure skating. Intensifying the use of the three 'traditional' pads at Alder Street, therefore, could likely accommodate the above-noted 30.6 total weekly hours in excess of currently available prime time.

Resistance from users to early morning ice time has become typical in recent years, although it was previously a common practice. While it may not be desirable, it presents a rational means of increasing ice time for programs that need it. Maximizing use of available time is essential to guarding against oversupply of facilities in the long-term, maximizing operating efficiencies, and meeting municipal fiscal responsibilities to control expenditures.

Confirming actual demand: As noted above, the number of hours for entry-level minor boys and girls hockey that could be shifted to the 85' x 85' mini training/leisure pad cannot be determined from available information but could, if moved, free up additional time on the existing 'traditional' pads. Actual demand for providing a fourth traditional pad in the long-term, therefore, will require ongoing monitoring to establish the true extent of unmet need for an additional pad.

Comparative Supply

Appendix C compares the supply of recreation facilities in Orangeville to that of 11 other Ontario municipalities, which were selected in consultation with the Town as being reasonably similar to Orangeville. Comparisons are made on the basis of municipal 2016 population per one facility, and revealed that Orangeville is the best supplied with traditional indoor ice pads among the communities considered. Population based supply across the 12 municipalities ranged from a high of 1 pad per 7,225 population (1:7,225) in Orangeville to a low of 1:18,403 in Clarington. Stratford and Halton Hills were the second and third highest provision levels, at 1:7,866 and 1:8,737, respectively. All other communities provide indoor ice pads within a range of approximately 1:10,000 to 1:16,000.

In keeping with the foregoing assessment, removing one pad from total supply in Orangeville results in a current ratio of 1:9,740. At this level of supply, the Town is still at the upper end of the comparative range - and is surpassed only by Halton Hills and Stratford.

 At 53 hours per week of prime time, all four ice pads in Orangeville are currently used to capacity. 					
 The addition of a third 'traditional' pad and an 85' x 85' mini training/leisure pad to Alder 9 Recreation Centre, along with the redistribution of use across the four pads at this location accommodate the majority of current demand. 					
- The three pads at Alder Street will accommodate demand for floor use during ice-out season.					
 New facilities at Alder Street provide an opportunity to optimize amenities currently lacking at Tony Rose for both ice and floor uses. 					
 With three pads and at a population-based provision level, Orangeville will continue to be well supplied relative to reasonably comparable Ontario communities. 					
 Population growth in Orangeville, along with population aging, indicate the possible need for one additional 'traditional' ice pad during the term of the Master Plan. 					
 There is potential to intensify the use of the existing ice pads before considering adding a fourth to supply. 					
 Actual demand for a fourth pad beyond 2030 will be a combination of the outcomes of redistributing ice uses at the two new pads at Alder Street and growth in subsequent demand. 					
 Add the two new pads to Alder Street Recreation Centre and keep the existing four pads operating until use at Tony Rose can be relocated and redistributed to the Alder Street pads. When designing the new arena at Alder Street consult with organized users at Tony Rose to optimize replacement facilities and amenities for both floor and ice uses. 					
 Remove B Rink at Tony Rose Memorial Sports Centre. 					
 Monitor use and confirm unmet demand for ice and floor time at all pads. 					

Figure 4-5: Arenas summary and recommendations

Aquatic Facilities

The following relates proposed aquatic facility changes at Alder and Tony Rose (Table 4-5).As with the arena, the community views the Tony Rose pool as essential to meeting the need for aquatic facilities in Orangeville both now and in the future. Seniors, who represent a key group of this pool's users, are also concerned about losing the proximity of parking to the pool. Alder Street is a considerably larger complex and, given its current layout, requires a much longer walk from the parking area to the pool.

The assessment of need for aquatic facilities during the term of the Master Plan is discussed under the following main headings:

- comparative supply
- current and projected future use of pools
- future facility requirements
- summary and recommendations

Facility Changes at Alder Street Recreation Centre

- expand existing 6-lane lap pool to an 8 lane facility
- replace existing single wet slide with indoor aquatic play space (e.g., spray pad and water play features)
- add therapeutic pool
- replace existing cold walking track with warm/ cold walking path throughout entire second floor

Table 4-5: Aquatic facility changes

Comparative Supply

The comparative facility supply (Appendix C) separates indoor lane pools and leisure pools. In both cases, the Town of Orangeville is extremely well supplied relative to other municipalities. With two lanes pools, its population based supply is 1:14,500, representing the highest level among the 12 municipalities. All others with lane pools ranged from approximately 1:20,400 to 1:92,000. For leisure pools, Orangeville's 1:28,900 is the second best supplied among the communities surveyed. All others ranged from approximately 1:31,460 to 1:97,500. Two communities do not currently have lane pools, two have no leisure pools, and one has no pools.

Facility Changes at Tony Rose Memorial Sports Centre

- remove 6-lane pool

Current and Projected Future Use of Pools

Town Programs

Available information shows that the lane pool at Alder Recreation Centre is programmed for 150 hours per week. The lane pool at Tony Rose is programmed for 54 hours per week. Together, both pools are programmed for 204 hours per week, of which the proportionate share is 73.5% and 26.5% for Alder Street and Tony Rose, respectively. Viewed in terms of a potential use level comparable to Alder Street pool, Tony Rose is operating at about 36% (54/150 hours) of possible capacity. In determining the feasibility of need for a new indoor pool, 36% use would be insufficient to justify a facility. As a much older and smaller facility, however, it is probably reasonable to suggest that the Tony Rose pool could not be expected to approach the same level of use as the Alder Street facility. At the same time, 54 hours per week represents an average of 7.7 hours per day, which is considerably less than optimal for any indoor pool in relation operating and maintenance costs.

Table 4-6 contains data on numbers of Town program users. Figures include participants in recreational swim (lane and public swim), fitness swim, learn to swim (lessons and advanced), and specialty and first aid courses. This information shows that between 2014 and 2018, over three-quarters of total use occurred at the Alder Street facility, and this proportion was highest in more recent years. Over the fiveyear period, total numbers of program users increased by 45% at Alder Street and 19% at Tony Rose (Figure 4-6).

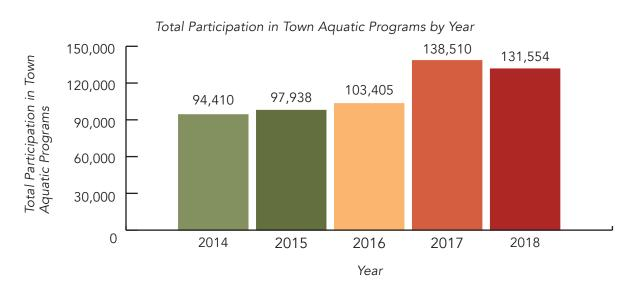
Organized Community Activity

Two groups regularly use Town pools for their programs: the Orangeville Otters and Teamworks Dufferin. As shown in Table 4-7 on the following page, the Otters are major users of the Town's aquatic facilities, with 70% (32 hours) of total weekly use occurring at Alder Street, and the remaining 13.5 hours (30%) held at Tony Rose. Teamworks use a total of 2.5 hours of pool time per week.

While neither group reported potential transfers of use from outside Orangeville to facilities in Town, the Otters reported the need for additional pool space and 10 to 15 more hours per week for training. The group's interest in competitive facilities is addressed elsewhere in this section. This discussion focuses on facility needs for a community pool.

These findings suggest Tony Rose pool is largely supplementary to the aquatic facilities at Alder Street. This generates considerably below-capacity use of Tony Rose, the level of which is insufficient to warrant its retention from a use perspective. The above-noted health and safety concerns make it a less attractive option for some users, unless necessary.

The proposal to increase the lane pool at Alder Street from 6 to 8 lanes will provide sufficient capacity to transfer Town programming that currently occurs at the Tony Rose pool. Similarly, additional lanes will enhance the ability of organized user groups to consolidate



Overall Increase Participation in Town Aquatic Programs



Figure 4-6: Participation in town aquatic programs by pool 2014-2018

	2014 # (% total)	2015 # (% total)	2016 # (% total)	2017 # (% total)	2018 # (% total)	# (%) increase
Alder Street Recreation	75,266 (80%)	77,848 (79%)	82,256 (80%)	117,201 (85%)	108,810 (83%)	33,544 (45%)
Centre Tony Rose Memorial Recreation	19,144 (20%)	20,090 (21%)	21,149 (20%)	21,309 (15%)	22,744 (17%)	3,600 (19%)
Centre Total	94,410	97,938	103,405	138,510	131,554	

 Table 4-6:
 Participation in town aquatic programs by pool 2014-2018

User Group		Weekly Hours Orang		
		Alder	Tony Rose	Totals
Orangeville	a. Mon. to Fri. mornings	8.5	-	8.5
Otters	b. Mon. to Fri. noon to 5 pm	7.5	3	10.5
	c. Mon. to Fri. after 5 pm	11.5	9	20.5
	d. Saturday & Sunday	4.5	1.5	6.0
	Totals	32.0	13.5	45.5
Teamworks Dufferin*	a. Mon. to Fri. mornings	-	-	-
	b. Mon. to Fri. noon to 5 pm	1.5	-	1.5
	c. Mon. to Fri. after 5 pm	-	1	1.0
	d. Saturday & Sunday	-	-	-
	Totals	33.5	14.5	48.0

Table 4-7: Reported weekly pool use

* During March break and summer camp use pool during public swim

hours at a single facility. However, the potential to provide additional time of up to 15 hours per week for the Orangeville Otters will depend on the approach to scheduling the larger pool for the club's training program. Once all use is consolidated at Alder Street, it is anticipated that the 8-lane pool will be at capacity. This equates to a populationbased ratio of 1 community pool for 29,220 population. At this level of supply, the Town is still at the upper end of the comparative range. It is surpassed only by Halton Hills and Lindsay with provision ratios of 1:20,387 and 1:20,713, respectively.

Applying the ratio of 1:29,220 to the Town's projected 2030 population of 36,490 suggests the need for 1.2 lane pools or 0.2 more to the end of the Plan's term. This level of unmet demand, however, would be insufficient to support a second lane pool.

Population Aging

Aquatic programs and activities are popular among all age groups and, although the balance in participation by age group may shift as the population ages, there is no reason to anticipate overall levels of engagement to decrease in future.

At the same time, an aging population makes the addition of a small therapeutic/spa pool a beneficial amenity to incorporate in the redevelopment plan. In addition to better accommodating seniors and infant programs, a warm water pool can be used for therapeutic and adapted programming. Therapeutic programming addresses age-related chronic diseases such as arthritis, and also provides facilities to support injury and illness recovery for people of all ages. This pool could also free up time in the main pool for use for other programs that do not require warm water. It would also allow for simple relaxation. A webbased search did not identify the availability of a therapeutic pool in Orangeville. If pool time is available beyond Town program requirements therefore, there may be opportunities to rent it to medical/therapy professionals for their client sessions.

Future Facility Requirements

A new 8-lane lap pool at Alder Street Recreation Centre will meet community programming requirements to 2030, including time for both the Orangeville Otters and Teamworks Dufferin.

The pool at Tony Rose, therefore, is not required to accommodate community aquatic

activity from a use perspective. The existing shallow, leisure tank at Alder Street will remain. The water slide will be removed and the area expanded/reconfigured to accommodate the therapy pool and an aquatic play area.

Collectively, the aquatic centre will feature three bodies of water: a 3,660 square foot 8-lane pool, a 1,970 square foot instructional/ shallow pool, and a 250 to 300 square foot therapy/spa pool. The splash/waterplay structure will comprise the fourth feature.

Programmatically, the lane pool can be used for competitive training, lap, advance instruction, and water sport swimmers of all ages. The shallower water can be used for older adult fitness, infant to younger children learn to swim, and larger programmed therapy fitness classes. The warm water therapeutic pool will accommodate more specialized uses. Facility design can address need for space or program scheduling to accommodate gendersegregated facility use. Interest in providing seniors with time or space for age-segregated use should also be considered.

As noted above, seniors are the primary users of the Tony Rose pool and are concerned about moving to the Alder Street facility, given the distance from the parking lot to the pool (Figure 4-7). The Centre's redevelopment includes plans to provide a second, new entrance with parking at the poolside of the facility. This would make the aquatic facilities readily accessible to seniors and others who need to park close to the pool entrance. In addition to a new therapeutic pool, the redevelopment plans for Alder Street include other features that will improve seniors' access to a variety of recreation services in one location. The existing indoor cold walking track will be replaced with a warm/cold walking path throughout the entire second floor of the Centre.

The space vacated by Humber College in 2021 will be reconfigured to provide various large and small multi-purpose spaces. The Town's proposed new main library will total up to 16,000 square feet, and include program space, on the ground floor at Alder Street. On balance, therefore, the co-location of a range of activity/program opportunities under one roof with comparable access to a new pool will prove more beneficial to the Town's senior population. An enhanced one-stop recreation hub will be particularly attractive during the fall and winter months when colder temperatures, snow and ice can make travel more difficult.

Once all use is consolidated at Alder Street, it is anticipated that the pool will be at capacity. It not anticipated that there will be sufficient Town-based demand to warrant providing a second indoor facility during the term of the Master Plan. Facility needs on a regional level are discussed elsewhere in the Plan.



Figure 4-7: Alder Recreation Centre Parking Lot



Figure 4-8: An expanded lane pool will support individual fitness and team training

	 The Tony Rose pool is largely supplementary to the aquatic facilities at Alder Street. This generates considerable below capacity use of Tony Rose, the level of which is insufficient to warrant its retention from a use perspective.
	 An expanded, 8-lane lap pool at Alder Street will provide sufficient capacity to transfer Town programming that currently occurs at the Tony Rose pool.
nary	 Organized community use by the Orangeville Otters and Dufferin Teamworks can also be accommodated at the new facility. The potential to provide additional pool time for the Orangeville Otters will depend on the approach to scheduling the club's training program.
Summary	 In addition to the lane pool, Alder Street aquatic facilities will include a reconfiguration/ expansion to retain the shallow leisure tank, and add a new therapeutic pool, and a splash/ waterplay area. These four components will meet requirements for a full range in community aquatic programs and activities with state-of-the-art facilities (Figure 4-8).
	 The Alder Street aquatic facilities will be sufficient to meet community needs to the end of the Plan's term.
	 With one community pool and at a population-based provision level, Orangeville will continue to be well supplied relative to reasonably comparable Ontario communities.
Recommendations	 Expand the existing 6-lane lap pool at Alder Street Recreation Centre to an 8-lane facility. Remove the waterslide and reconfigure/expand this area to retain the existing leisure tank, and accommodate the therapy pool and aquatic play area. When designing the new aquatic facilities consult with organized users to optimize potential use of the new lane pool.
me	 Remove the 6-lane pool from the Tony Rose Memorial Sports Complex.
ion	 Monitor use and confirm unmet demand for pool time.
Red	



Dedicated and Multi-Purpose Program Spaces

Table 4-8 relates the proposed dedicated and multi-purpose facilities at Alder and Tony Rose.

Table 4-9 on the following page summarizes household survey results for the Master Plan on current use of, and opinions on additional need for, various types of community and/or program/activity space.

The survey results indicate that, collectively, there is considerable use of multi-purpose spaces, with the possible exception of that Saputo Centre. Reported need for additional facilities focused on gym/fitness space.

As shown in Table 4-9, sports and recreation groups use time in both gyms and multipurpose spaces, and reported interest in transferred or expanded gym time.

Orangeville Hawks Youth Basketball accounted for 82% of total gym use reported. Half of this

time could be transferred from elementary schools to a regulation municipal gym if provided, in additional to 30 more hours of prime time (Table 4-10). Minor baseball's transfer would depend on whether or not a field house was provided (new or repurposed Tony Rose).

Current use of multi-purpose space reported totaled 72 hours, 64 of which included three weekends of meeting room use by Twisters (Table 4-10). Teamworks Dufferin noted only random use of multi-purpose space during summer camp and that they are in the process of moving more programs to Orangeville parks.

Community groups (sports clubs, service clubs, non-profits, and community agencies) indicated need for permanent space for their use, such as offices, meeting rooms, dedicated space for Indigenous groups etc., for which they are willing to pay rent.

The assessment of need for dedicated and multi-purpose program spaces during the

Facility Changes at Tony Rose Memorial Sports Centre

Facility Changes at Alder Street Recreation
Centre

 add a third 185' x 85' ice pad 	– remove B Rink
 add a 85' x 85' mini training/leisure pad 	- assess repurposing A Rink and redevelop
 consolidate library on main floor with 14,000 to 16,000 square feet, including program space 	
 re-purpose vacated Humber College space (2021) for programming, large banquet, meeting, office and other multipurpose uses 	

Table 4-8: Dedicated and multi-purpose facilities at Alder and Tony Rose

4.0 Facilities 167

term of the Master Plan is discussed under the following main headings:

- comparative supply
- repurposing Tony Rose A Rink
- consolidating the Library
- repurposing vacated Humber College space
- dedicated community arts space
- summary and recommendations

Comparative Supply

Multi-purpose spaces vary widely in their size and function and the way they are defined or categorized by different municipalities. Comparisons between municipalities, therefore, are less reliable than are those for more standard facilities like ice pads and swimming pools. Among the municipalities selected for comparisons to Orangeville, most have one gym, about half have a fitness centre, and three have dance/fitness studios. All municipalities have multi-purpose rooms (includes meeting/board rooms), with numbers ranging from two to 26. Seven have one library, two have two libraries, and others have more locations. Nine have one or more banquet halls, and two have no facilities of this type.

Repurposing Tony Rose A Rink

Major indoor facilities for sports and recreation in Orangeville are currently limited to arenas and pools. Community interest and trends in recreation indicate the need for diversification in opportunities to participate year round in structured and unstructured activity. Repurposing Tony Rose A Rink as a dry floor field house could make use of the existing structure to provide year round access to facilities for various pursuits. A combination of sprung wood, poured in place urethane, and/or turf could provide space to accommodate:

- sports such as box lacrosse, field hockey, indoor soccer, basketball, volleyball, badminton, tennis, pickleball, etc.
- active non-sport programming such as dance, martial arts, group fitness, etc.
- large community events such as markets, exhibits, holiday celebrations, presentations, etc.

These types of fieldhouses, which go beyond field provision/programming, can comprise a range of amenities to meet community-specific needs. Hastings Field House in Trent Hills, for example, features a 200m track, sports court, and an indoor sports field. It can accommodate golf, tennis, soccer, pickleball and basketball. It is also used for fitness programming, and houses fitness equipment.⁴

Converting A Rink into this type of multipurpose space could provide a facility to diversify programming. Although not a gymnasium, it could house space and amenities to accommodate organized community sports, and Town programming for all age groups (both structured and supervised drop-ins), and private rentals. The entire space could be divided into small areas, as required,

⁴ https://www.trenthills.ca/en/recreation-andculture/hastings-field-house-1.aspx

Facility		Curre	Need for A Facili			
	Telep	hone	On	line	Telephone (R=323)	Online (R=635)
	Alder (R=579)	Tony Rose (R=369)	Alder (R=1,763)	Tony Rose (R=1,084)		
Gym / fitness space	-	-	-	-	7%	5%
Multi- purpose/ fitness rooms	12%/12%	24%	14%/8%	21%	3%	
Saputo	10%	-	9%	-		
Library	41%	-	49%	-		0.5%
Gymnastics Centre	20%	-	36%	-		
Banquet Hall	-	18%		17%		

Table 4-9: Summary of household survey findings on program space use/need

* R represents number of responses since participants were able to select more than one

with the installation of an operable gym curtain suspended from the roof structure. The arena dressing rooms could be converted into male, female and universal change rooms.

Determining the types of uses to be accommodated in a multi-purpose space, however, is a key consideration in design and provision. Attempting to accommodate too many different sports and recreation activities may result in conflicts between uses/users in terms of scheduling and/or concurrent programs. Ultimately, this may result in failure to achieve the objective in providing the facility. In identifying the 'mix' of uses to be incorporated in the design of the space, therefore, consideration could be given to those that currently do not have access to facilities in Town for their programs/activities. This approach would be in keeping with the intent to diversify opportunities for recreation.

Beyond the renovations required to provide the 'dry floor', there are other potential costs to repurpose the building and to ensure its effective operation over time as a year-round indoor recreation space. These costs can only be determined through more detailed engineering and architectural analyses. These reviews should include an assessment of

Weekly Hou	rs Used Now	Curre	ently Use		Additional ilities
Gym	Multi- purpose Space	Gym	Multi-purpose Space	Gym	Multi- purpose Space
96-97	72	50 to 70	10	30	-

Table 4-10: Reported weekly gym and multi-purpose space use

Groups reporting: Minor Lacrosse, Orangeville Otters, Teamworks Dufferin, Orangeville Hawks Youth Baseball, Minor Baseball, Twisters, Orangeville Girls Hockey

the condition of the refrigeration system, to determine the value of retaining it for possible reuse in the long-term, should an additional pad need to be added to supply as part of a regional-serving facility. Converting A Rink is also tied to the following facility considerations, discussed elsewhere in the Plan:

- future requirements for playing fields to accommodate soccer, lacrosse, football, etc.
- the Town's goals with respect to sport tourism in field sports
- how these two factors translate into field provision (e.g., sole municipal provision vs. partnerships, dedicated vs. multi-purpose fields, indoor vs. outdoor artificial turf fields, etc.)
- the form that new/repurposed spaces at Alder Street take in providing various types of program space

The desirability of repurposing A Rink, the uses to be accommodated (Figure 4-10), and the extent of capital investment, therefore, should be determined in conjunction with options chosen to meet playing field requirements and in balancing the provision of multi-purpose spaces.

The redevelopment of indoor facilities at Tony Rose Sports Centre would not occur until after the Alder Street Recreation Centre is completed and use at Tony Rose is transferred. At that time, the pool and B Rink would be removed and A Rink would be redeveloped. The possibility of including arts programming space at the Centre is discussed elsewhere in the report.



Figure 4-10: Activity examples for repurposing Tony Rose A Rink

Consolidating the Library

The proposed redevelopment of the Alder Street Recreation Centre includes consolidating the main library on Mill Street and the second floor branch in the Recreation Centre into a single main floor facility at Alder Street. The new library would comprise between 14,000 and 16,000 square feet including program space.

Existing facilities in Orangeville do not meet current space standards for Ontario libraries and cannot provide the range of services that are common in today's public libraries. In more recent years, libraries have evolved to function much more like community hubs than simply repositories for books. The Ontario Government's website profiles the role and services of today's libraries:

"The role of public libraries as community hubs continues to grow as libraries tailor services to meet a wide range of community needs...[They also] provide inviting places

for people to gather or pursue their interests and goals and they offer programs and spaces for recreation and cultural activities as well as learning and personal development...[They] are stimulating creativity with innovative digital services. Some offer maker spaces (spaces for creating, collaborating, and presenting, along with tools like 3D printers and training on how to use them), learning labs, and other interactive technologies...Libraries enrich Ontario's cultural life with free access to books, music, and movies, as well as digital media such as educational apps, videos, and audio and e-books...[They offer] cultural programs, including community theatre, drumming or art workshops, poetry and story readings, and art exhibitions. Libraries also act as memory institutions, providing access to information about local history and culture.5"

⁵ https://www.ontario.ca/document/ environmental-scan-culture-sector-ontarioculture-strategy-background-document/ sector-profile-public-libraries

In Orangeville, the main library has served the Town for many years. As a heritage Carnegie library in the downtown, however, there are limits to what can be done to expand or update the building to optimize its function as the type of library described above. Incorporating an elevator that meets AODA standards, with architectural/structural changes to allow its installation, has been estimated at \$2m. This cost, combined with the building's size and functional limitations, points to the need for a new facility. Redeveloping the Alder Recreation Centre presents an opportunity to consolidate the two existing libraries in a single-storey, accessible facility on the main floor of the complex.

Co-locating libraries with community recreation facilities create synergies in service use, with both 'sides' of the complex benefiting from the resulting increased traffic. Depending on how library and recreation facilities are programmed, they can contribute to simultaneous participation by family members and/or children and caregivers. Moreover, the co-location of municipal recreation and library facilities can better facilitate program/ service coordination and collective efforts in provision. This, in turn, can help optimize service 'coverage' in terms of the full range of community needs, while minimizing the potential for overlap or duplication. In practical terms, the design of the new library and repurposed program space within the existing Centre can occur concurrently and ensure the appropriate balance of spaces/amenities to accommodate intended programs/activities. As discussed in the programs and events section of the Plan [Section 3], community

arts, culture and heritage is an area that requires development. Within the arts, a strong theatre arts base in Orangeville could be supplemented by greater development in other areas including the visual arts and music. Given the increasing role of libraries in this program area, it would be appropriate to consider: a) the types of spaces that should be provided within the library to develop this arts programming, and b) other multi-purpose spaces at Alder Street that could be shared by the Town and the Library in arts, culture and heritage programming.

The vacated main library building should also be considered in determining the design and allocation of future uses of existing and new spaces. If this building is to continue functioning now as a location for leisure programming, it could be included in the planning/design of all such spaces. One possible use that could be included in this space is a library pick-up/drop-off location, to maintain the walk-to distance for users in the immediate area. The space may also lend itself to repurposing as a black box theatre, as noted in the following section on community arts space.

Repurposing Humber College Space

Humber College currently occupies 8000 square feet of space on the second level of the Alder Street Recreation Centre (Figure 4-11). The College will be vacating this space in 2021, which will permit incorporating it in the redevelopment of the complex. The space will be designed to provide additional program/ activity space and amenities in the Centre. The following types of spaces/space uses that should be considered for this reconfiguration include (Figure 4-13):

- large banquet/multi-purpose room
- kitchen to serve multi-purpose rooms
- office space for organized sports groups
- community kitchen facilities

- arts studio spaces (music, dance, visual, digital, etc.)
- play/program spaces for infants, preschool and young children
- child-minding area
- informal social space
- youth drop-in/activity space
- meeting space

Existing program/activity space will be incorporated in the reconfiguration. The need to better locate and/or allocate additional space for amenities such as food services, skate sharpening, etc. should also be considered. Space could also be used in flexible ways to benefit both individual community members and the general public. Artists/artisans could rent space for their use (e.g., providing music



Figure 4-11: Humber College Classroom in Alder

Repurposing Tony Rose

- Repurposing Tony Rose A Rink as a dry floor field house could provide new indoor space to support diversify sport/recreation opportunities.

- A wide range of uses can be accommodated in a dry floor field house. In Orangeville, the potential to repurpose Tony Rose A Rink to fulfill this function will also depend on: costs to repurpose the building and to ensure its effective operation over time as a year-round indoor recreation space; approaches to meeting future requirements for playing fields; balancing multi-purpose objectives against the potential for conflicting demand/uses when attempting to accommodate many various programs and activities; coordinating the function of multi-purpose spaces to be provided here and at Alder Street.

Consolidating the Library

- The Town of Orangeville library requires expansion to meet current standards and to be able to achieve an evolving role for libraries.
- The main Orangeville branch is a heritage Carnegie library, which is limited in the extent to which it can accommodate required improvements, even with significant capital investment.
- Co-locating libraries with community recreation facilities create synergies in service use, with both 'sides' of the complex benefiting from the resulting increased traffic.
- Co-located municipal recreation and library facilities can better facilitate program/service coordination and collective efforts in provision.

Repurposing Humber College Space

- The space occupied by Humber College will be vacated in 2021, providing an opportunity for reconfiguration to meet community need for a variety of programming and social spaces, while incorporating existing spaces in its design.
- Consolidate the main and branch libraries on the ground floor of the proposed redeveloped Alder Recreation Centre, to comprise between 14,000 and 16,000 square feet including program space. The reconfiguration of Humber College space in terms of the type and design of spaces and their intended use(s) should coordinate and reflect the different programming objectives of the Town and the Library.
- Assess feasibility of repurposing A Rink to indoor fieldhouse/gym. Upon complete transfer of use and full operation of Alder Street, redevelop the Tony Rose Centre. This will include removing the pool and B Rink, and the possible addition of arts programming space.
- Consider optional uses for the vacated main library building including multi-purpose program space, satellite pick-up/drop-off library, and a black box theatre.

Figure 4-12: Dedicated and multi-purpose program spaces summary and recommendations

Recommendations

instruction, crafting studio) with an option for reduced rent by providing community programs on behalf the Town. The Seniors Centre is interested in expanding programming and could potentially offer satellite programs at this the Recreation Centre in multi-use spaces. As noted above, the reconfiguration in terms of the type and design of spaces and their intended use(s) should reflect the complementary programming objectives of the Town and the Library. A variety of community program interests are discussed in Section 3.



Figure 4-13: Potential programming for repurposed humber college spaces

4.3 Dedicated Community Arts Centre

Orangeville's 2014 Municipal Cultural Plan notes, "A lack of affordable space is a serious challenge to the development of the arts in Orangeville and there has been a longterm desire for a cultural centre. (p. 18)... Orangeville does not have a cultural centre that can accommodate multiple groups for entertainment, exhibitions or education and act as an anchor or hub for its cultural community and a resource for the larger community" (p. 39).

More specifically, with respect to facilities to support the arts sector, the Plan indicates the following: "Limitations of physical infrastructure, affordable space and programs are barriers to participation, inclusiveness and growth: Despite growing demand, there are challenges in finding appropriate, accessible and affordable performance venues, exhibition and gallery spaces and other cultural spaces, whether for groups, individual artists or youth programs...These space challenges are major factors in the decision to locate cultural businesses and activities in or outside of Orangeville. As well, the Town is facing growth pressures with limited land supply and increasing demands on current space" (p. 36).

The foregoing assessments consider the potential to incorporate spaces for arts programming in the redevelopment of the Alder Street Recreation Centre. To some extent, therefore, this would respond to a number of the Cultural Plan's directives:

- "In the short term, the Town could consider integration of cultural activities into its existing facilities and recreation centres while developing a longer-term solution" (p. 18).
- "Integrate arts and culture into policies and activities across all departments such as Planning, Recreation, Library, Economic Development, and Communications" (p.42).
- "Take advantage of available capacity at municipal and other sites to enhance access to and availability of cultural programs" (p. 42).⁶
- "Further develop and promote the Library as a cultural hub and cultural gathering space through enhanced and innovative programming appealing to youth and the millennial generation" (p. 43).

In addition to smaller spaces for arts programming and/or instruction (e.g. studios, makerspace, etc.) that redevelopment at Alder Street will provide, the 2014 Plan points to the need for additional facilities. It recommends the development of "a Cultural Centre for Orangeville as a hub for cultural practitioners and artists, audiences, residents and youth" (p. 43). "A multipurpose cultural centre will act as an anchor or cultural hub for both the arts and the greater community. This centre will strengthen and improve Orangeville's goal of becoming a cultural and tourism hub and its competitive positioning with other neighbouring communities that have or are building cultural spaces" (p. 37). The Cultural Plan recommends preparing a feasibility study and business plan for a cultural centre (p. 43). As with other facilities considered in the Master Plan, the option to consider a regional serving arts and cultural hub is discussed in further below.

Orangeville is currently a prominent centre for the performing arts, and it is anticipated that the Town will remain such in future. Theatre Orangeville, which operates out of the Opera House theatre (and occupies part of Town Hall), delivers a variety of productions and community programs. There is interest in growing this sector of the arts and providing additional facilities to do so. In keeping with the need to further investigate providing a dedicated arts and cultural centre - either as a local or regional undertaking - recommendations in this Plan focus on a simple, short-term solution to enhancing facilities for the performing arts: providing a black box theatre space.

"Black box theatre is a relatively recent innovation in theatre. A black box theater is a simple performance space that varies in size, and is usually a square room with black walls and a flat floor. The simplicity of the space is used to create a flexible stage and audience interaction. Such spaces are easily built and maintained. Black box theaters are usually home to performances requiring very basic technical arrangements, such as limited set construction. Common floor plans include

⁶ Since the Cultural Plan's adoption, the Town has worked with community organizations to enhance access to space for arts and culture activity.

thrust stage, modified thrust stage, and theater in the round. Due to their simple design and equipment they can be used for many performances each day. This simplicity also means that a black box theater can be adapted from other spaces.⁷"

Three possible options to providing this type of space are apparent, in relation to other suggested directions in this Plan. Each poses its own particular advantages and disadvantages:

- Repurpose the vacated library as a black box: Assuming the available space meets requirements, this location is within the urban core and close to the Opera House theatre. Location in a Carnegie library building may also offer a unique setting for arts activities. The space could be repurposed as soon as the Alder Street redevelopment is completed. At the same time, it is separated from other community uses, and particularly arts programming that might be offered other community centres.
- 2. Incorporate a black box as part of redevelopment at Alder Recreation Centre: If added as part of the centre's redevelopment, it can be designed and equipped as a new space instead of a repurposed facility. Unless appropriately separated within the facility, the 'fit' within a hub of major indoor sports may be undesirable. The proposed concept

Kelowna B.C.'s facility provides an example of black box. The black box is part of a community theatre that also includes a main stage, dressing rooms, and a green room. The black box itself is a 51.5' x 30' (1,200 square foot) multi-purpose room, which can be used as a separate performance space or added on as a rehearsal room or VIP meet and greet space. The Black Box rental includes a bar and refrigerator, the PA, Lighting and video systems, along with optional stage risers, tables and chairs. The PA system, lighting and main drapes are normally pre-set at the south end of the room. Full occupancy for Black Box Theatre/Rehearsal Hall is 125 people (106 when licenced).

Source: https://theatre.kelowna.ca/rentalinformation/black-box-theatre

for Alder Street suggests that this space would need to be located on the second floor, which may not be ideal for a public entertainment venue.

3. Incorporate a black box as part of redevelopment at Tony Rose Sports Centre: If added as part of the centre's redevelopment, it can be designed and equipped as a new space instead of a repurposed facility. Although possibly to a lesser degree than at Alder Street, unless it is appropriately separated within the facility, the 'fit' with sports and recreation facilities may not work. Co-locating here would mean provision at a later date than either of the above options.

⁷ https://en.wikipedia.org/wiki/Black_box_ theater



Figure 4-15: Orangeville is a prominent centre for the performing arts

 As established in the 2014 Municipal Cultural Plan, there is a lack of space for arts programming and development in Orangeville and ongoing interest in a dedicated cultural centre. Whether a local or regional approach to providing an all-arts inclusive cultural centre is appropriate, community arts programs and activities can be met to some degree in the interim through integration of space in facility redevelopment/repurposing, and continuing to access existing municipal and community facilities for this purpose. This will support an enhanced
 Orangeville is a prominent centre for the performing arts (Figure 4-15), and there is interest providing additional facilities to grow this sector. An interim solution to a dedicated cultural centre is the provision of a simple black box theatre.
 Incorporate the provision of arts and culture program/activity space in the redevelopment of Alder Recreation Centre, coordinating the municipal and library 'sides' of design and development.
 Provide a simple black box theatre in one of three potential locations: a repurposed vacated main library, a component of the Alder Recreation Centre development, or as part of the Tony Rose Sports Centre redevelopment.
 Prepare a feasibility study and business plan for a dedicated arts and culture facility. The scope of the study should be based on a determination of the potential to collaborate with other municipalities in its provision.

Figure 4-14: Dedicated community arts centre summary and recommendations

4.4 Playing Fields and Outdoor Courts

Background

Figure 4-16 on the following pages maps the playing fields and outdoor amenities in the Town, and Table 4-11 below summarizes the number, ownership and population-based provision level of scheduled outdoor facilities.

The provision level that combines municipal and school fields includes facilities that do not necessarily meet the same standards as municipal fields - although secondary school fields may be of better quality than those at elementary schools. At the same time, school fields are used for organized community activity and so need to be considered in overall supply.

Table 4-12 summarizes household survey results for the Master Plan on current use of, and opinions on additional need for, outdoor playing fields and courts. Resident and group interest includes playing fields and courts that are not currently available in Orangeville, including facilities for lacrosse and pickelball, and artificial turf fields.

Comparative Supply

Comparative provision information (details provided in Appendix C) suggests that Orangeville is well within the range of field and court supply among the 12 communities reviewed. While each municipality is unique in terms of program/activity interests that drive facility provision and the local balance of municipal, not-for-profit and private facilities, these figures are indicators of where Orangeville sits with respect to similar communities.

Compared to the eleven other municipalities for which information was collected, Orangeville falls in the mid-range of municipal ball diamond provision. St. Thomas (1:1,853) and Bradford West Gwillimbury (1:4,415) have the highest and lowest provision ratios, respectively. Among the remaining communities, five are better supplied, and four

Facility	# Mu	# Municipal		# School Board		Provision Level (population 29,220)	
	lit	unlit	lit	unlit	Municipal	Municipal + School	
Ball Diamonds	4	5	-	4	1:3,245	1:2,245	
Soccer Fields	2	8	-	13	1:2,920	1:1,270	
Football Fields	-	-	-	1	-	1:29,220	
Tennis Courts	4	2	-	-	1:4,870	-	

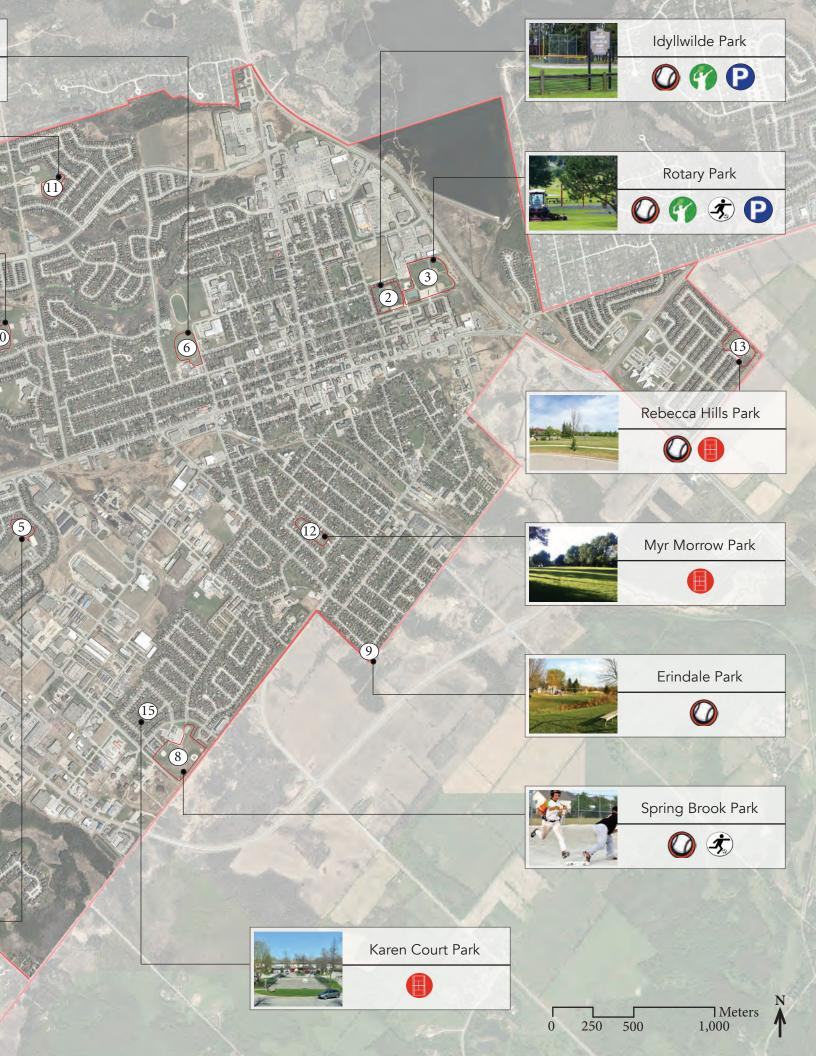
Table 4-11: Playing field and court supply

LEGEND

- 1 Alder Parklands
- 2 Idyllwilde Park
- ③ Rotary Park
- ④ Fendley Park
- 5 Orangeville Lions Park
- 6 Murray's Mountain Park
- ⑦ Princess of Wzzales Park
- (8) Springbrook Park
- 9 Erindale Park
- 10 Kin Family Park
- (1) Mother Teresa Park
- 12 Myr Morrow Park
- (13) Rebecca Hills Park
- 14) Parkinson Park
- 15 Karen Court Park
- 🖉 Ball Diamonds
- Soccer Pitches
 - Tennis Courts
 - Basketball Courts
- 🚫 Lacrosse
 - Multi-Sport Court
- PParking



Figure 4-16: Location of Recreation Facilities in Orangeville



are less well supplied, with ball diamonds than Orangeville.

For soccer fields, supply ranges from a low of 1:12,187 in Brantford to a high of 1:1,768 in St. Thomas. Orangeville and Woodstock are comparably supplied at 1:2,920. Among the remaining municipalities four are better supplied than Orangeville, and five are less well supplied with soccer fields.

Orangeville is in the mid-range of municipal tennis court provision at 1:4,870. Caledon has the highest level at 1:3,023 and Bradford West Gwillimbury is lowest with 1:11,775. Among the remaining communities relative to Orangeville, five are better supplied and four are less

Sport / Activity / Facility	Currently Pa	rticipate	Need for Ac Faciliti	
	Telephone (R= 235*)	Online (R=513)	Telephone (R=323)	Online (R=635)
Ball			12%	13%
– baseball	38%	49%		
– slo-pitch		19%		
– oftball	17%	12%		
– 3-pitch	15%	11%		
Soccer	43%	46%	4%	4%
Lacrosse	21%	22%	4%	4%
Sports fields			5%	2%
Turf fields			2%	4%
Football field			1%	-
Tennis	12%	12%	2%	2%
Other	1% - 5%**	0.7% - 2%***	0.6% - 2%****	

** pickleball, basketball, football, volleyball, ultimate Frisbee

*** football, ball hockey, pickleball, ultimate Frisbee

**** football field, pickleball courts, Alder field

Table 4-12: Summary of household survey findings on playing field and court use/need

* R represents number of responses since participants were able to select more than one. Resident and group interest includes playing fields and courts that are not currently available in Orangeville, including facilities for lacrosse and pickelball, and artificial turf fields.

well supplied. Orangeville is very close to Clarington, however, with the latter providing courts at a ratio of 1:4,843.

Municipalities typically do not provide football fields, since football is largely part of secondary school athletic programs.

Assumptions for Assessment

The playing field and court assessments are based on the following assumptions:

- the current regular field use season remains the same, and runs from the second week in May to the end of September
- scheduling information used represents a peak week during regular season
- current field scheduling approaches remain the same
- all scheduled time is actually used
- for the purposes of projecting field requirements over the term of the Master Plan, lit fields are considered to be the equivalent of two unlit fields
- calculations on the need for future fields or courts that produce 'partial' facilities (e.g., 2.3 fields) are rounded down (e.g., 2) based on the assumption that facilities are not provided until there is sufficient demand to support 100% capacity use.

Playing Fields: Ball Diamonds

Community Use and Demand

As shown in Table 4-12, participation in ball, and reported need for additional diamonds, were among the most frequent responses to both community resident surveys. Ball groups reported the following regarding additional facility needs:

- A shortage of diamonds appropriate in size and/or quality requires minor baseball to play many games outside Orangeville
- Groups are turning away prospective players because they do not have enough diamonds/time on diamonds
- Need for an additional diamond to accommodate peewee+ level play, especially for peewee, bantam and midget age groups (U11 through U18)
- Need for additional facilities to accommodate adult slo-pitch
- Ball leagues also indicated the following needed improvements to existing diamonds:
- Baseball clubs noted that while they use municipal diamonds for practice, some are undersized for game use, and/or are lacking appropriate safety fencing
- Diamonds with limestone screenings prevent players from sliding due to the risk of injury

- Need for covering dugouts and home mound to shade players and protect the diamond from rain, respectively
- Need for equipment storage at Princess of Wales Park
- Construct batting cages/hitting tunnels at Springbrook and Princess of Wales Parks, to allow teams to practice and free up diamonds for game use
- Increasing the number of lit diamonds would provide access to needed additional time
- Overall improved maintenance

Current and Projected Ball Diamond Use

The Town's schedule for a typical week in 2019, and information from the user group survey was used to total current prime time use and interest in more time on Town diamonds. This information is shown in Table 4-13.

Two of the groups requested to complete the survey did not respond. It was assumed, therefore, that their use of prime time aligns with that in the Town's schedule. Minor baseball's scheduled time was more than double that which was reported in the survey. It was verified that the scheduled time is correct. Collectively, therefore, ball groups use 122 hours per week of prime time on Town diamonds. Interest in additional time on diamonds totals 24 hours per week, while 33 hours of weekly use outside Orangeville could potentially be transferred to Town facilities. The three groups that use diamonds in other communities do so in in Caledon, Mono, Amaranth, and New Tecumseth. For the 2020 season, minor baseball requested the following: 38 hours per week on three diamonds in Caledon, 12 hours per week on two diamonds in Mono, and 10 hours per week on one diamond in Amaranth. Figure 4-17 illustrates the proportion of prime time⁸ used in a typical week on Town diamonds by various users, according to the 2019 schedule.

The figure shows the two Rotary and the Idyllwilde #1 diamonds are largely used by adult groups. The minor use that occurs on these fields and Idyllwilde #2 is softball. These diamonds are occupied on all weeknights, although several appear to be underused in terms of capacity. The three Springbrook diamonds, Princess of Wales, and Mother Teresa Park fields are almost exclusively used by minor baseball. With two exceptions, these diamonds are used to capacity on all weeknights.

In addition to Town diamonds, elementary school diamonds at St. Andrews, Credit Meadows (2) and Parkinson Centennial are also used for community activity. Users book these facilities through the School Boards. Information from the boards indicates that St. Andrews is used five days a week from May through August. From 2013 and 2019 Credit Meadows north, Credit Meadow south, and Parkinson Central diamonds were booked an average of 213, 213 and 740 hours per year, respectively. These figures include all categories of use; community ball league use is not specifically identified.

Group	Town Schedule	Infor	rvey	
	Hours/week	Weekly Prime Time Used in Orangeville	Weekly Time to Transfer from Elsewhere	Additional Weekly Prime Time Needed
Minor Softball	14	14*	-	-
Minor Softball	14	14*	-	-
Minor Baseball	51	20	30	12
Ladies 3-pitch	10.5	10.5	0	0
Ladies Vintage 3-pitch	0	0	2	unsure
Ladies Slo-pitch	4	4*	-	-
Mixed Slo-pitch	12	12	0	4
Men's Slo-pitch (rec)	22.5	22.5	0	8
Men's Slo-pitch (mast)	4	4.15	0	0
Rockies Jr. Baseball	4	4	1	unsure
	122	91.15	33	24

Table 4-13: Municipal ball diamond use

* assumed; no response to survey

Among the seven groups that responded to the survey, participation in all except minor baseball has remained stable over the last three years. The number of participants in minor baseball has increased from 800 to 900 or 13%. Other groups range from 16 in for the Orangeville Rockies to 285 for men's slo-pitch.

Collectively, this information suggests the need for additional access to ball diamonds, particularly if weekends are to be kept open for tournaments and rainouts. Men's slo-pitch reported that growth as a league will include hosting more tournaments, which will translate into more weekend use of diamonds. Orangeville and Headwaters Minor Baseball Association (OHMBA) reported a diamond shortage starts at the Peewee level and continues up from there. The age groups most affected are those highlighted below:

- T-ball = 5U / U5
- Jr Rookie = 7U / U7
- Rookie = 9U / U9
- Mosquito = 11U / U11
- Peewee = 13U / U13
- Bantam = 15U / U15
- Midget = 18U / U18
- Junior = 21U / U21

Although the league uses a number of diamonds in the Town, Springbook Park is its

Name	Class & Size	Lit	Unlit	Sunday Eve	Mon	Tues	Weds	Thurs	Fri	Sat
Municipal										
Rotary North	A-medium	Х		44%	44%	100%	89%	100%	89%	
Rotary South	A-meidum	Х			78%	100%	33%	100%	89%	
Idyllwilde 1	B-large	Х		33%	78%	78%	89%	67%	89%	
Idyllwilde 2	B-small		Х			100%		100%		
Princess of Wales	A-large	Х		Minor baseball, Giants Sr. Men Rookies Jr. various game times	100%	100%	44%	100%	Minor baseball various game times	Minor baseball various game times
Springbrook 1	B-large		Х		100%	100%	100%	100%	100%	
Springbrook 2	B-medium		Х		100%	100%	100%	100%	100%	
Springbrook 3	B-small		Х		100%	100%	100%	100%	100%	
Mother Teresa	B-small		Х	Minor Baseball 4:00-6:00	100%	100%	100%	100%		

Figure 4-17: Ball diamond percentage use prime time

Minor Ball

Adult Ball

Various Users

primary location. As the Association's 'home', it is reasonable to focus on enhancing diamonds at this location to provided additional time for older age groups. Lighting the large diamond at Springbrook would effectively add another 'unlit' diamond and provide extra capacity for the Peewee+ age groups.

Although the Town operates and maintains the Springbrook diamonds, they are located on property of the adjacent École Élémentaire des Quatre-Rivières. Adding lights to the large diamond, therefore, means investing capital in assets whose future is not controlled by the municipality. Given this situation, lighting the diamond should be preceded by one of the following arrangements with the school, in order of preference:

- Town purchase of a severed park parcel on which the diamonds are located;
- an agreement giving the Town the first option to purchase should the land be sold in the future and, ideally, at a price to be determined now;
- an agreement to ensure the Town's current arrangement regarding use, operations and revenue retention for the diamonds is extended to cover the projected life of the lighting infrastructure.

The OHMBA indicated willingness to help finance these (and other) improvements to the diamonds they use, and has prepared cost estimates for the desired improvements. The Town and the Association should work together to confirm costs, and prepare an improvement program and shared financing agreement to implement needed upgrades.

Adult slo-pitch is looking for 12 more hours of prime time. Lighting the Springbrook diamond is not anticipated to provide additional capacity for other users since most 'new' use here will be transferred from facilities outside the Town. The schedule indicates some room to increase use on the diamonds currently used by adult slo-pitch, and the Town indicated that these groups have not requested more time when planning the season's booking schedule. Actual need for additional time, therefore, needs to be verified.

While noting the need to confirm unmet demand for adult slo-pitch, for planning purposes it is assumed here that lighting the Springbook field will meet current demand for municipal diamonds in Orangeville. It is assumed that use of diamonds outside the Town will continue. As noted above, just as non-residents travel to Orangeville to use services, resident travel to other area municipalities to use facilities is also reasonable. The Plan also looks to the future when non-resident use will comprise a larger share of participation in Orangeville based groups. Providing facilities to meet total regional demand within the Town's boundaries is not warranted nor is it feasible given a limited land base. Moreover, suggested improvements at minor ball parks include adding batting cages which, if provided, could be used to shift some practice time away from diamonds.

Facility Requirements

The current population-based provision level, therefore, is 1 diamond for every 2,087 people (29,220/14 'unlit' diamonds including the lit field at Springbrook). This ratio suggests the need for the equivalent of three (3.5) more unlit diamonds by the year 2030. Upon ensuring optimal use of existing diamonds for adult slo-pitch and confirming sufficient unmet demand, an additional diamond should be provided. Adding another adult diamond at Rotary Park should be considered, as this will provide an enhanced location for tournament activity by concentrating diamonds at Rotary and Idyllwilde, particularly as the eventual need for another diamond could be met by lighting this diamond. This is consistent with recommendations in the 2015 Parks Master Plan (p. 58). Appendix D illustrates the possible location of a new diamond at Rotary Park. As noted in the 2015 Plan, locating a ball diamond here would require the removal of the lit soccer field. Replacement options are discussed in relation to future soccer field requirements.

Beyond adding and lighting a diamond at Rotary Park, a number of factors should continue to be monitored to determine when to expand supply and add the equivalent of another unlit diamond (to accommodate the remaining level of demand for 1.5 diamonds without oversupply). actual use of existing diamonds, and requests for bookings that cannot be accommodated.

Options to providing a third diamond might be met should a partnership-based regional serving complex be developed in the longterm, as discussed elsewhere in the Plan.

	 Town scheduling and user group responses to the survey show that, with a few exceptions, municipal diamonds are at capacity. This is particularly true of facilities used by minor ball.
Summary	 One additional diamond is needed now to serve minor ball in Peewee and older divisions. Current need, therefore, totals the equivalent of 14 unlit diamonds (including the addition of one to accommodate minor ball), which translates into a population-based provision ratio of 1:2,087 for planning purposes or an additional three diamonds to the end of the Plan's term.
	 Consider locating one of these diamonds at Rotary Park for adult slo-pitch, upon confirmation of need.
Sur	 Ongoing monitoring beyond this point will establish the need for two more diamonds to the end of the Plan's term, one of which could be provided by lighting the Rotary Park diamond.
	 Suggested improvements at minor ballparks such as adding batting cages for practice could free up more time on diamonds.
	 In comparison to other communities, Orangeville is now, and will continue to be, well supplied with diamonds.
	 Light large diamond at Springbrook Park, which is the home of the OHMBA and will provide the equivalent of one additional diamond. This initiative should be based on an agreement with the Conseil Scolaire Viamonde guaranteeing the Town continued access to this park through acquisition or a long-term lease covering the lifecycle of capital improvements.
ns	- Consider need for batting cages at fields used by minor baseball to free up diamond time.
datio	 Collaborate with OHMBA to confirm costs, and prepare an improvement program and shared financing agreement to implement needed upgrades.
Recommendations	 Anticipate the need for the equivalent of three new unlit diamonds to be provided beyond lighting the Springbrook diamond.
	 Upon confirmation of demand for an additional diamond to accommodate adult slo-pitch, provide a new diamond. Consider locating it at Rotary Park.
ĽĽ.	- Consider lighting the diamond in Rotary Park to add the equivalent of a second diamond.
	 Monitor use and confirm unmet demand for ball diamond time, and assess potential to add a third diamond to serve Town-generated demand as part of a partnership-based regional field complex.

Figure 4-18: Ball diamond summary and recommendations



Figure 4-19: Orangeville is well supplied by municipal and school soccer fields.

Playing Fields: Soccer, Lacrosse and Football

Community Use and Demand

There are no regulation lacrosse fields in Orangeville.⁹ Minor lacrosse uses soccer fields in Town, and lacrosse fields in other municipalities. As such, the assessment considers current field use for both sports collectively before addressing the need to designate separate facilities. As noted above, municipalities typically do not provide football fields.

Roughly one-fifth of households in both surveys reported participation in lacrosse and over 40% participate in soccer. Collectively, between 1% and 5% of respondents noted the need for additional playing fields of the following types: soccer, lacrosse, sports fields, turf fields, and/ or football. The community also expressed interest in an indoor turf field.

Current and Projected Soccer Field Use

The 2015 Parks Master Plan indicated, "a need for additional sports field capacity particularly involving soccer and also multiuse considerations involving football, lacrosse and other field sports, with potential strategies involving lighting additional existing sports fields, an artificial turf facility, new natural turf field development and school board partnerships/agreements" (p.58).

The Plan recommended proceeding with the development of the Lions Club Sports Park (p. 59), which was completed the following year and added a national standard sports field with smart lighting, and two minor sports fields to the Town's inventory along with amenities and increased parking.

The Town's schedule for a typical week in 2019, and information from the user group survey was used to total current prime time use and interest in more time on soccer and/or lacrosse fields. This information is shown in Table 4-14. As with ball diamonds, reported use from the survey did not always match the Town's schedule. The formal schedule, therefore, was used for the assessment. Given current total weekly use of three hours by Orangeville Athletics Sports and Social, a reported need for an additional 140 hours (120 + 20 hours) is assumed to represent the entire season. Weekly need for additional prime time, therefore, would total 7 hours. The inclusion of Minor Lacrosse's interest in transferring time to Orangeville results in a total of 9 hours of additional time needed on soccer fields. Minor Lacrosse reported interest in a total of 30 hours per week (20 + 10 hours) on lacrosse fields, which is discussed below.

Figure 4-20 illustrates the proportion of prime time¹⁰ used in a typical week on Town soccer fields by various users, according to the 2019 schedule.

Based on information collected for the Master Plan assessment, it appears that: a) the addition of the Lions Club Sports Park fields addressed the need for additional municipal facilities to accommodate soccer, b) there is no apparent reason the additional requested hours on soccer fields cannot be accommodated now, and c) fields are not being used to any great extent for lacrosse.

As Figure 4-20 shows, during prime time hours (Monday through Thursday evenings), there are a number of nights on which fields are not used, and roughly 2/3rds of the remaining evenings are not used to capacity. The field at Mother Teresa Park is not used at all. Given that Minor Soccer reported 1,075 participants last year with 98% residing in Orangeville, municipal field use seems very low. Additional information was used, therefore, to crosscheck the above findings.

The complete season schedule for 2019 was used to calculate the total number of prime time hours used on soccer fields in relation to capacity. At 88 hours per week prime time on each field, a total of 1,760 hours was available for the 20 weeks of the 2019 season. Scheduled use totaled 555.5 hours, which represents 31.5% of capacity (555.5/1,760 hours). This information confirms that soccer fields are capable of accommodating additional use, while still allowing for turf resting periods.

It is important to note that the municipal supply of 10 soccer fields¹¹ is supplemented by a relatively large number of school fields (Figure 4-19). There are 14 playing fields on school board properties, of which six are located on secondary school sites (four at Orangeville District SS and two at Westside SS). School sites include three mini fields at ODSS, one of which is a formal mini field. Two are set inside a full field, and are counted as a single larger field in the inventory. One of the WSS school fields is a football field. There are five school fields, therefore, that accommodate older age groups. The following elementary school sites have playing fields: Island Lake, Montgomery

¹⁰ For soccer fields, Town scheduling indicates prime time as Monday through Thursday evenings, based on peak demand for field time.

¹¹ Alder Parklands is included in the inventory as a single field; it comprises 5 mini fields and is rarely booked as a full field since there are no goal posts.

Village, Princess Margaret (3 fields), Spencer Avenue, Princess Elizabeth, and St. Andrew.

While school fields are often not maintained to the same level as municipal fields, they are still used for community sports. Information from the boards indicates that, from 2013 to 2019, the two fields at WSS were booked an average of 897 hours per year, and those at ODSS were scheduled for an average of 521 hours per year for the same time period. St. Andrews is used five days a week from May through August. Figures include all categories of use; community soccer and lacrosse use by field is not specifically identified. Minor Lacrosse (women's) uses the field at Princess Elizabeth Public School. While it is not known if use between 2013 and 2019 was exclusively lacrosse, it averaged 209 hours per year. The remaining elementary school fields averaged between 180 and 296 hours per year.

Judging by the number of school fields and hours used at these locations, it is likely that a considerable amount of soccer league activity occurs on school property. Municipal fields, therefore, are accommodating only a portion of this use. This suggests that, assuming school facilities continue to contribute to meeting demand for athletic fields, demand for

Group	Town S	own Schedule Information from Survey				
	Hours Booked		Weekly Prime Time Used Now In Orangeville	Weekly Time to Transfer from Elsewhere	Additional Prime Time Needed	
	M-F	Weekly Total				
Minor Lacrosse*	2	12	16 hours	2 hours	0	
Orangeville Minor Soccer	29.5	37	15 hours	0	0	
Orangeville Athletics Sports and Social	3	3	no hours provided	120 hours**	20 hours**	
Minor Lacrosse	-	-	-	20 hours	10 hours	

*women's **assumed to be seasonal total; seasonal total for 2019 was 64 hours.

Table 4-14: Municipal soccer field use

additional fields will not require an expanded municipal supply for some time.

Facility Requirements

Municipal fields total the equivalent of 11 unlit fields (Mother Teresa Park field is not used, and not included in the total). The current population based provision level, therefore, is 1:2,655 (29,220/11). Based on the extent of scheduled use, it is estimated that 60% of existing fields - or 6.6 fields - would be sufficient to accommodate current use, and still allow turf resting periods. This translates into a provision ratio of 1:4,427, or the equivalent of 8 unlit fields to the end of the Master Plan's term. The Alder Parklands field will be lost to the redevelopment of the Centre, which will reduce the supply existing supply of 10 fields. Existing fields, therefore, should be able to accommodate demand into the years beyond 2030, assuming school fields remain available for community use. Should Rotary Park field be redeveloped as part of a baseball 'hub',

Name	Class & Size	Lit	Unlit	Sun	Mon	Tues	Weds	Thurs	Fri	Sat	Prime Time
Municipal											
Princess of Wales	minor				75%		75%			1 hr	Mon-thurs. 6:00-8:00pm
Fendley Park	minor	Х			125%	125%					Mon-thurs. 6:00-8:00pm
Amelia 1	minor		Х	50%	50%	100%	=			5.0 hrs	Mon-thurs. 6:00-8:00pm
Amelia 2	minor		Х	50%	50%	100%			50%	5.0 hrs	
Alder Parklands	5 mini		Х	50%	50%	50%		50%			Mon-thurs. 6:00-8:00pm
Lions Sports Park 1	minor		Х					100%		1 hr	Mon-thurs. 6:00-8:30pm
Lions Sports Park 2	minor		Х					100%		1 hr	Mon-thurs. 6:00-8:30pm
Lions Sports Park 3	major	Х		3 hrs	88%		50%	50%		1.5 hrs	Mon-thurs. 6:00-10:30pm
Rotary Park	major	Х						50%	25%		Mon-thurs. 6:00-10:30pm
Mother Teresa Park minor	minor		Х								not used
Figure 4-20: Soccer field percent use prime time											
Minor Ball Adult Ball Various Users Orangeville Sport and Social											

however, the loss of a lit facility would reduce the total to the equivalent of 9 unlit fields, and only one lit field would remain. The current schedule, however, suggests that the use of both lit fields could be consolidated at Lions Sports Park. The potential addition of a lit artificial turf field to accommodate lacrosse, as discussed below, could also provide some additional capacity for soccer.

There are other factors that support a fairly conservative approach to anticipating demand for soccer in upcoming years. Table 4-15 shows trends in soccer participation in Ontario between the years 2012 and 2018, as published in Canada Soccer's Annual Reports. With the exception of a spike in total participation in 2013, numbers declined over this period by 18%. Within total participation, youth male and female (ages 18 and under) declined by 16% and 27%, respectively or 21% total. These data suggest that the rapid growth in soccer participation in earlier decades will not be a factor in facility demand for the foreseeable future, and reversing trends may result in an oversupply of fields in some communities.

In Orangeville, the current use of soccer fields for lacrosse may also affect future demand should the Town decide to add regulation lacrosse fields to its facility supply. This possibility is discussed on the following page.

Adding Lacrosse Fields to Town Supply

The 2015 Parks Master Plan indicated need for fields to accommodate a variety of sports, including soccer, lacrosse and football. As the preceding discussion indicates, current use of these facilities is almost exclusively soccer. Lack of demand for municipal fields for football is understandable. Although facilities can be designed to accommodate football in addition to other sports, there are no community based football groups in Orangeville. As in most communities, it appears that football in Orangeville is part of secondary school athletic programs.

With respect to lacrosse (Figure 4-21), Orangeville is unique. It is, and has historically been, a major lacrosse centre. The Orangeville Northmen Lacrosse runs a range of programs: senior men's box lacrosse, and a minor program comprising box lacrosse, boys field lacrosse, and women's field lacrosse. Programs include both house league and rep teams. The women's lacrosse program is the largest in the province, and the Northmen has the only small town Jr. A team in Canada.¹² In the group survey, the minor program reported 15% growth in participation over the last three years, from 650 to 750 registrants.

Both Tony Rose and Alder arena floors are key facilities for box lacrosse, for both regular and tournament activities during the ice-out season. Currently, however, there are no regulation lacrosse fields in Orangeville. Northmen Lacrosse uses a combination of regulation fields in other communities and soccer fields in Orangeville. The Town's schedule records women's Minor Lacrosse use as 12 weekly hours of prime time on municipal soccer fields. As noted above, this group also uses the field at Princess Elizabeth Public School. As shown in Table 4-14, their survey reported 20 weekly hours of use on lacrosse fields outside Orangeville that could be transferred to local fields, as well as the need for 10 additional prime time hours on fields. Although in-Town soccer fields are used for lacrosse now, a regulation lacrosse field is 100.6m (110 yds.) long by 55m (60 yds.) wide, which is 9.1m (10 yds.) longer than a regulation soccer field. The Princess Elizabeth Public School soccer field, for example, is a ¾ standard lacrosse field.

The long-standing presence and strength of the Orangeville Northmen suggests it would be appropriate to provide regulation lacrosse fields within Town. The 2015 Parks Master Plan recommended investigating converting a natural turf soccer field to a lit multi-use artificial turf field through a feasibility study/ business plan, including the potential to enclose the field for year-round use. Possible locations for such an initiative included: Murray's Mountain Park/ODSS, Alder Street Parklands/WSS, or Rotary Park (p. 59, 60). With no regulation fields in the existing supply, starting with an artificial turf facility is a reasonable option. It would provide regulation lacrosse facilities that operate at greater capacity than a single natural turf field while conserving parkland.

From a community recreation hub perspective, the best location for an artificial turf field may be Tony Rose - either on the Sports Centre site or in Murray Mountain Park.¹³ This would be new construction as opposed to a conversion. It would support the creation of an indoor/ outdoor hub at this location, while anticipating the possible long-term need to add more fields. The Sports Centre, Murray's Mountain Park, ODSS, and Princess Elizabeth Public School together comprise a contiguous parcel of land with the Sports Centre (and the schools) occupying the perimeters of the site. The open space areas in the interior can be designed as a single 'park' oriented to the Tony Rose Centre. An agreement with the Upper Grand District School Board (UGDSS) would be required to guarantee long-term access to the property

13 Google Maps showed a natural turf lacrosse field at Murray Mountain Park in previous years.

Age/Sex	2012	2013	2014	2015	2016	2017	2018			
Youth Male	164,215	164,693	157,837	171,023	160,738	147,971	138,262			
Youth Female	124,341	121,556	113,904	115,427	106,586	98,457	90,299			
Senior Male	40,329	42,978	41,191	27,797	38,449	36,696	38,954			
Senior Female	24,351	26,044	24,402	14,233	21,186	19,540	20,726			
Total	352,236	355,271	337,334	328,480	326,959	302,664	288,241			

Table 4-15: Soccer Participation in Ontario 2012 to 2018

at both schools should additional fields be developed, and to establish shared costs/use. The existing field at Princess Elizabeth Public School, which would be part of this hub, could continue to be used as part of the lacrosse program. This initiative would effectively provide a lacrosse centre within the Town.

A second option would be to convert the football field at Westside Secondary School (WSS) to a multi-use artificial turf field that reincorporates the football field in its design. This would require an agreement between the Town and the UGDSS for its development and shared use. In addition to shared costs, an advantage to this type of agreement is that field use will occur throughout the week - as opposed to only during community prime time - and will support both academic and communitybased sport programs. At the same time, the building configuration on Alder Street/WSS is less conducive to creating a hub, as the school field is a considerable distance from indoor facilities, and is at the back of the property behind other structures. Indoor facilities at the Recreation Centre itself will continue to be the focus of this hub, with existing fields on the Alder Parklands being lost to the facility's redevelopment.

The Rotary Park option would be precluded if adult slo-pitch becomes the focus of the Rotary/Idyllwilde sites. Moreover, there is no space here to add another athletic field should one be needed in the long-term.

Artificial turf fields are often designed to include soccer, lacrosse, football and field hockey. A standard field hockey pitch - at Lacrosse thrives in this town and our players are nationally respected...There has been a lacrosse team in Orangeville since the 1860s, almost always a successful one. The Orangeville Dufferins were Ontario's first Provincial Champions in 1897. The Senior Northmen, founded in 1987, and the organization's Jr. A and B men's teams are perennial powerhouses in the historic sport. Now, there are also boys', girls' and women's house and rep leagues.

Local attendance is among the highest in the province, the Northmen women's organization is among Ontario's largest, and the list of Northmen championships, both provincial and national, is unparalleled at 20 gold medals and counting...Last August, the Orangeville Jr. B Northmen went on to win their league's national lacrosse finals in Saskatoon. Four other Northmen teams, including the undefeated senior girls' team, were Ontario champs.

Source: https://www.inthehills.ca/2018/03/ lacrosse/

91.4m (100 yds.) long by 55m (60 yds.) wide - fits within the above overall dimensions. Accommodating football would require a longer field 109.7m (120 yds.). While a consideration in determining the scope of a multi-purpose design for a variety of uses, a single field will be limited in terms of its



Figure 4-21: Lacrosse

capacity to accommodate multiple sports, particularly given largely common prime times for all of these activities. As noted above, organized community football does not exist now, and neither does there appear to be demand for field hockey facilities. Should an organized community football league develop in future, and Westside Secondary School retains a dedicated football field it could potentially be accessed for community use. This would require an agreement with the Upper Grand District School Board, possibly only with organized users.

Allocating Field Time

Community interest was expressed in an indoor soccer facility. Orangeville Minor Soccer reported the potential to transfer 16 hours of current indoor field use in Mono to a facility in Town. Orangeville Athletics Sports and Social indicated need for 30 hours of prime time at an indoor field. User groups generally agreed that sports groups and sports tourism would benefit from having an indoor artificial turf field, particularly for use by lacrosse and soccer for year-round training, winter play and tryouts, and starting the season earlier (focus group)

A new artificial turf field, particularly if covered, will inevitably be of interest to both lacrosse and soccer groups. At the same time, the rationale for providing a new field is to initiate a Town-based 'home' for Orangeville Northmen with a regulation field. Although soccer would benefit from a municipal indoor venue, there is no shortage of soccer fields in Town. While designing a new field to also accommodate soccer, therefore, it may be necessary in the interests of equity to provide lacrosse with the largest share of total hours.

Foregoing discussions considered the possibility of including soccer as part of a multipurpose field house by repurposing A Rink at Tony Rose. This approach would necessarily limit access to the facility for soccer. Other activities/uses - some of which currently are not



Figure 4-22: Playing on indoor artificial turf.

provided with Town facilities - would also need to be accommodated at a repurposed A Rink. The field house could, however, provide some indoor floor time for soccer activity.

The feasibility of providing a new, seasonally or permanently covered artificial turf field (Figure 4-22) should consider the following factors:

- the willingness of user groups to pay a premium to use this facility that is reasonable in view of costs to the Town (and partner, if applicable) to provide it
- limiting prime time use (evenings and weekends) to use for games or tournaments
- directing all use for practices/training schools/camps, etc. to non-prime time or soccer fields
- assigning private rentals appropriate priority for generating non-subsidized revenues

 how time is to be shared between lacrosse and soccer

A second field at this location could be added (for lacrosse and soccer) with the intention of making this a community lacrosse centre. Local groups currently use indoor soccer facilities in surrounding municipalities. High quality indoor field facilities are provided in the Township of Mono at the Athletes Institute. Its indoor sports dome comprises 24,000 square feet of artificial turf for both soccer and lacrosse. The Frin Indoor Recreation Centre has a 110' x 60' artificial turf field that is used for a soccer, lacrosse, rugby & football. Future considerations to develop artificial turf fields to serve as a regional facility, therefore, should be assessed in relation to the availability and use of existing, comparable facilities, and as a partnership venture with surrounding municipalities.

Soccer

- Based on information collected for the Master Plan assessment, there is no apparent reason the additional requested hours on soccer fields cannot be accommodated now, and fields are not being used to any great extent for lacrosse.
- Judging by the number of school fields and hours used at these locations, it is likely that a considerable amount of soccer league activity occurs on school property. Municipal fields, therefore, are accommodating only a portion of this use.
- Assuming school facilities continue to contribute to meeting demand for soccer, the equivalent
 of 8 unlit fields are required to the end of the Master Plan's term. This represents a provision
 level of 1:4,427. With the loss of the Alder Parklands field municipal fields will be reduced from
 11 to 10 (unlit equivalents).
- Broader trends suggest the rapid growth in soccer participation in earlier decades will not be a factor in facility demand for the foreseeable future, and reversing trends may result in an oversupply of fields in some communities.
- Existing fields, therefore, should be able to accommodate soccer demand into the years beyond 2030, assuming school fields remain available for community use.
- Should Rotary Park field be redeveloped as part of a baseball 'hub', the potential addition of a lit artificial turf field to accommodate lacrosse could provide some additional capacity for soccer, if needed.

Lacrosse

Summary

- The long-standing presence and strength of the Orangeville Northmen suggests it would be appropriate to provide lacrosse with regulation fields within Town. The 2015 Parks Master Plan recommended investigating converting a natural turf soccer field to a lit multi-use artificial turf field through a feasibility study/business plan, including the potential to enclose the field for year-round use. With no regulation fields in the existing supply, starting with an artificial turf facility is a reasonable option.
- A new artificial turf field will be of interest to both lacrosse and soccer groups. At the same time, the rationale for providing a new field is to initiate a Town-based 'home' for Orangeville Northmen with a regulation field. While designing a new field to also accommodate soccer, therefore, it may be necessary in the interests of equity to provide lacrosse with the largest share of total hours. All uses should be allocated by rules that optimize the use of the facility.
- From a community recreation hub perspective, the best location for an artificial turf field may be Tony Rose either on the Sports Centre site or in Murray Mountain Park.
- A second field could be added with the intention of making Tony Rose a lacrosse centre, and may require a formal agreement with the UGDSS.
- A regional-serving field complex that provides fields in numbers beyond this for soccer and/ or lacrosse and whether natural or artificial turf - should only be considered in partnership with other area municipalities.

Figure 4-23: Playing fields summary

 Prepare a business case to provide a seasonally or permanently covered artificial turf field in Orangeville to support both lacrosse and soccer, with an emphasis on the former to initiate Town-based lacrosse activity. Repurposing Tony Rose A Rink should provide more indoor time for soccer.

- Develop an artificial turf lacrosse field as part of a Tony Rose recreation hub, either on the Sports Centre site or in Murray Mountain Park.

- Add a second artificial turf field (upon confirmation of demand) at the Tony Rose hub, which may require a formal agreement with the UGDSS.
- Monitor use and confirm unmet demand for field time to add a second artificial turf field.
- A regional-serving field complex that provides fields in numbers beyond those required for community use - for soccer and/or lacrosse and whether natural or artificial turf - should only be considered in partnership with other area municipalities.

Figure 4-24: Playing fields recommendations



Figure 4-25: Tennis courts at Rotary Park

Outdoor Courts: Tennis and Pickleball

Tennis Courts

The Orangeville Tennis Club is based at the courts and clubhouse in Rotary Park (Figure 4-25). The courts are used full time by the Club for its programs and member leagues, under a lease agreement with the Town. As lit facilities, they operate for 100 hours per week during the outdoor tennis season. The Club reported difficulty in accommodating both tennis programs and league activity with available facilities. Weekday evenings, in particular, are in high demand. The Club indicated the need for two to four additional courts to reduce pressure on existing courts and to be able to simultaneously accommodate programming and casual use by members. The survey reported needing more time on courts to: accommodate additional participants in current programs; improve opportunities for preferred scheduling, and accommodate anticipated growth in participation.

The Club also reported need for upgrades to court surfaces (crack repairs and resurfacing) and fencing. Shade and seating are also lacking at the site.

Assessment

As noted above, Orangeville sits in the middle of provision ratios for tennis courts compared to selected municipalities. Unlike ball diamonds and soccer fields, municipal provision of tennis courts can vary to a greater degree by market due to the presence of private clubs. Headwaters Racquet Club, which is immediately outside Orangeville in Amaranth, provides tennis and squash to area residents. As a cursory indicator, however, provision levels suggest that Orangeville may be undersupplied with municipal tennis courts, which offer less expensive opportunities to participate in the sport than commercial clubs.

Trends indicate that tennis is experiencing resurgence in participation, according to Tennis Canada statistics^{14 15 16} from recent years:

All Players

- Findings from 2018 indicated that nearly 6.6 million Canadians played tennis at least once in the past year, representing 18% of the population; 4.5 million Canadians played the sport at least four times during the year, representing an increase of 15% compared to 2016 findings; 2.9 million played at least once a week during the summer tennis season, representing a 37% increase in frequent players from 2016.
- Findings from 2014 indicated that more than 6.5 million Canadians played tennis at least once in the past year, representing a 32% increase over 2012 findings; 5.3 million played at least four times per year; 1.7 million were considered frequent players (at least

16 https://www.tennisontario.com/clubs/agm-2017/an¬nual-report-2016

¹⁴ http://www.tenniscanada.com/news/tennisin-canada-continues-remarkable-growth-inparticipation-and-popularity-recent-studyshows/

¹⁵ https://sirc.ca/news/participation-tennis-andpopularity-sport-continue-grow-canada

twice per month during the summer), which represented a 32% increase in frequent players over 2012 findings.

Young Players

- Findings from 2018 indicated that over 510,000 children between the ages of 6 and 11 years played tennis in the past year; more than 70% played at least four times during the past year, representing an increase of more than 8% for this age group.
- Findings from 2016 indicated that 161,000 boys and girls under 12 played tennis at least once a week over an eight-week season, representing increases of 8% and 23% from 2015 and 2014, respectively.
- Findings from 2014 indicated that more than 600,000 children between the ages of 6 and 11 years played in the past year; over 300,000 of these children played at least four times during the year, representing an increase of more than 80% for that age group.

While not a long view of local trends, figures from the Orangeville Club show fluctuations in participation over the last few years: 143 three years ago, 176 two years ago, and 149 last year.

The majority (68%) of members reside in Orangeville. The Club also draws noticeably from Mono (14%) and Amaranth (10%).

With a view to constructing and lighting two new courts for tennis and eight pickleball courts (area footprint of two tennis courts, as discussed below) the Town should monitor the use of existing courts as recommended in the 2015 Parks Master Plan, to confirm demand for additional tennis courts. Appendix D illustrates a possible location for these courts in Rotary Park.

As a life-long sport, the longevity of tennis clubs is influenced by the strength of its youth programs, which should also be a factor in determining municipal court provision. Junior members will form base of future facility use, and their participation in the sport will justify municipal investment in infrastructure for introductory level programs.

The Orangeville Tennis Club operates under a lease agreement with the Town. The addition of new courts should be based on an inclusion in the agreement that dedicated times are provided for community residents who are not members of the Club to access the courts for casual use during both weekly prime and nonprime times.

In the short term, the Town should assess the condition of the courts to determine and implement needed upgrades to surfaces (repairs and resurfacing) and fencing, and opportunities to integrate shade and seating on the site. This work should be done in such a way as to anticipate the possible court expansion, if it is implemented as a separate project.



Figure 4-26: Pickleball

Pickleball Courts

The 2015 Parks Master Plan recommended that the Town..."consider new types of facilities such as pickleball courts, bocce courts, lawn bowling greens, cricket pitches..." (p. 63).

With the exception of pickleball, there are no indicators that the Town should provide new types of facilities at this time. Should demand emerge for facilities like bocce courts, lawn bowling greens, and cricket pitches during the term of the Master Plan, monitoring these interests can provide information for the next master plan. In the interim, the municipality can facilitate residents' participation in programs in other communities as well as monitor the plans of area municipalities to expand services that Orangeville residents could use. A cursory web search revealed, for example, that Shelburne has been accommodating cricket on its playing fields.

Assessment

Pickleball participation has been growing exponentially across North America in recent years, and appears not to have yet peaked. Pickleball Canada notes, "the number of players across Canada has grown from 6,000 to 60,000 in the past 6 years and the number of courts increased approximately 10 times... Every U.S. state and all Canadian provinces now have pickleball venues. The known places to play total of 6,885 at the end of 2018 represents (sic) an increase of 1,016 or approximately 85 locations per month."¹⁷

Given the sport's popularity, and that there are no courts in Orangeville, reported community interest in dedicated pickleball courts appears low. The municipality, however, is increasingly receiving requests from the community to provide pickleball courts. Organization around

¹⁷ https://www.usapa.org/wp-content/ uploads/2019/02/2019-Pickleball-Fact-Sheet. pdf

the sport will likely emerge if facilities are provided. Moreover, there are a number of factors that will likely support continued growth in pickleball participation,¹⁸ including:

- its recognition as a legitimate sport, with both recreational and competitive categories
- play, in terms of rules and physical intensity, is relatively easy
- an all-ages appeal
- national organizational commitment to growing participation
- it can be played year-round indoors and outdoors, with appropriate facilities
- participants report that it is fun as well as physically beneficial

Pickleball courts are among the most commonly requested new facilities in Ontario communities (Figure 4-26). Adding tennis courts at Rotary Park will offer an opportunity to also include pickleball courts in this expansion project. Four pickleball courts occupy the footprint of one tennis court. Doubling the court area of the existing four tennis courts, therefore, will allow the two additional tennis courts noted above and eight pickleball courts to be provided. Co-locating both types of courts in the same vicinity will create a focus for court sports that - if the need arises over the longer term - can be shared or converted facilities depending on demand. Appendix D illustrates a possible location for these courts in Rotary Park.

18 https://www.selkirk.com/pickleballs-growth

Given there are no pickleball courts in Orangeville now, and tennis court development will not be immediate, the Town should consider lining the existing single tennis court in Idyllwilde Park for pickleball. This will provide a relatively inexpensive way to accommodate activity and to monitor use until such time as the new courts are developed. (Potential indoor options will also not be made available until redevelopment plans for Tony Rose are implemented). As with tennis, encouraging youth involvement should be a consideration in ongoing municipal support for organized activity.

	 The Orangeville Tennis Club reported need for 2 to 4 more courts at Rotary Park for casual use by members, a shaded seating area near the clubhouse, and improvements to existing court surfaces and fencing.
Summary	 While broader trends indicate a resurgence in tennis participation, local participation in recent years has fluctuated.
	 As a cursory indicator, comparative provision levels suggest that Orangeville may be undersupplied with municipal tennis courts.
	 The need for additional tennis courts, therefore, needs to be confirmed by monitoring use and confirming unmet demand.
	 Pickleball courts should be added to the supply of facilities in Orangeville, to meet demand for this rapidly growing court sport.
	 Town investment in courts operated by not-for-profit community clubs should ensure facilities are also available to non-club members for casual use and that programs are in line with municipal objectives (e.g., introductory programming, serving children/youth, etc.).
	- Consider lining the existing single tennis court in Idyllwilde Park for pickleball and monitor use.
	 Institute tennis court monitoring to establish demand for additional courts.
Recommendations	 Assess the condition of the courts to determine and implement needed upgrades and opportunities to integrate shade and seating on the site. This work should be done in such a way as to anticipate the possible court expansion, if implemented as a separate project.
	 Add two more tennis courts and eight pickleball courts (equivalent footprint to two tennis courts) at Rotary Park.
	 Lease agreements with organized not-for-profit clubs should be reviewed/renewed to ensure time is provided for non-members' casual use and that programming addresses municipal objectives.
	 Monitor use and track unmet demand for court time on both tennis and pickleball courts, for possible additions to supply post-2030.

Figure 4-27: Tennis and pickleball summary and recommendations

4.5 Location and Timing of Development

Figure 4-28 below organizes the above facility recommendations to serve the Town of Orangeville to 2030 into proposed recreation hubs. As discussed in the assessments, it assumes demand is confirmed for community facilities beyond those to be provided through currently proposed redevelopments.

Community recreation hubs should be the basis for facility distribution in the Town, and colocate indoor and outdoor facilities in primary and secondary hubs. Table 4-16 on the facing page presents proposed changes at Alder Recreation Centre and Tony Rose Memorial Sports Centre in sequential phases, to illustrate how existing facilities/services will continue to operate to the extent possible during transitions.

Figure 4-29 on the following pages presents a conceptual design of the facility changes at Alder Recreation Centre.

	Indoor	Outdoor
Primary Hub		
Alder Recreation Centre	 aquatic centre: 8-lane lap, leisure, and therapeutic pools; water play area arenas: 3 'traditional' pads and one 85' x 85' leisure pad warm/cold walking track main library multi-purpose program spaces 	
Tony Rose Centre	indoor fieldhouse/gymblack box theatre (optional location)	 lacrosse/soccer hub: 2 lit artificial turf fields, seasonally or permanently domed
Secondary Hub		
Springbrook Park		 minor baseball hub: light diamond now
ldyllwilde/Rotary Parks		 adult ball hub: add 1 diamond (repurpose Rotary soccer field)
Rotary Park		 court sports hub: add 2 tennis and 8 pickleball courts

Figure 4-28: Proposed recreation hubs

Phase 1: Facility Changes at Alder Street Recreation Centre (short-term)	Phase 2: Facility Changes at Tony Rose Memorial Sports Centre (medium term)
 expand existing 6-lane lap pool to an 8-lane facility 	 remove 6-lane pool
 replace existing single wet slide with indoor spray pad and water play structure aquatic play space 	
 add therapeutic pool 	
– add a third 185' x 85' ice pad	– remove B Rink
 add a 85' x 85' mini training/ leisure pad 	 repurpose A Rink to indoor fieldhouse/gym
 consolidate library on main floor with 14,000 to 16,000 square feet, including program space 	 repurpose main branch as multi-purpose black box theatre and amenities (optional location)
 replace existing cold walking track with warm/cold walking path throughout entire second floor 	
 re-purpose vacated Humber College space (2021) for programming, large banquet, meeting, office and other multipurpose uses 	 multi-purpose black box theatre and amenities (optional location)
 multi-purpose black box theatre and amenities (optional location) 	
 parking lot expansion and resurfacing, including construction of a new parking space to the east to serve Twisters Gymnastics and accessible entrance to the aquatics centre 	
	 2 artificial lit lacrosse/soccer fields, with seasonal or permanent domes
	 office, meeting, storage space for organized users (indoors)







Figure 4-29: Proposed Expansion of Alder Community Centre

4.6 Regional Serving Facilities

Population Base

The following approach was taken to estimate current and future population in the regional market, for use in the facility assessments. The municipalities most likely to comprise the regional market for recreation services in the Town of Orangeville are: Shelburne, Amaranth, East Garafraxa, Mono, Grand Valley (Dufferin County), and Erin (Wellington County). Among these, key contributors to growing demand over the term of the Plan will be Erin, Shelburne and Mono. Although Caledon residents also use Orangeville's arenas, it is anticipated that communities to the east, west and north of the Town will comprise the dominant non-resident market.

As shown in Table 4-17, information from various sources was used to establish an approximate current population base of 67,535 that is served by Orangeville, including the Town. This total is estimated to be approximately 86,500 by 2031.

In addition to non-residents coming to Orangeville to use recreation services, ongoing reverse travel from Town to facilities in nearby communities will continue, as it is both necessary and reasonable. Surrounding municipalities can continue to contribute to the supply of facilities such as outdoor playing fields that accommodate Orangeville-based groups, as well as serving the residents of these communities. While residents in most Ontario municipalities express interest in having all facilities of all types available within their home community, duplications can detract from the best use of limited resources by all municipalities in the market, and can lead to an oversupply of facilities in the area. Moreover, having facilities provided within the community does not always equate to greater proximity to individual households, and travel to adjacent municipalities may remain more convenient or required due to league rules/schedules.

Orangeville's projected 2031 population of 36,490 represents the build-out total, which is expected to remain stable beyond that point. Up to 2030, the majority of additional demand can be expected to come from municipal population growth. As Orangeville's population size stabilizes towards the end of the Plan's term, new residents in surrounding communities will be the primary source of demand for access to recreation services - both in their own communities and in the Town.

Facility Provision in Area Municipalities

The Towns of Erin and Mono have current master plans¹⁹ that outline facility needs in these communities for the current decade. Information from these plans, and from the websites of the other municipalities was used to summarize existing recreation facilities in Table 18. As communities identified as

Town of Erin: Sierra Planning and Management. Parks, Recreation and Culture Master Plan. 2019.

¹⁹ Town of Mono: Monteith Brown. Parkland Needs Study. 2018.

the regional market, the services provided by these municipalities are most relevant to Orangeville's Master Plan. Table 4-19 summarizes the municipally owned facilities in these communities that are comparable to those assessed in the foregoing discussions, and could be considered in a regional-serving context.

The Town of Erin has three community centres that house most of its facilities: Erin Community Centre/Centre 2000 (indoor/outdoor centre), Hillsburgh Community Centre, and Ballinafad Community Centre. Three school gyms and a not-for-profit indoor natural turf field - Erin Indoor Recreation Centre in Hillsburgh - supplement municipal supply.

The Mono Community Centre and the Mono Park Pavilion are the two primary locations for indoor and outdoor municipal facilities. Although not identified in the Study as a municipal facility, the lawn bowling green is a community-run recreation service. School soccer fields and a commercial indoor turf facility - the Athlete Institute - supplements public/not-for-profit facilities.

Both these communities have performing arts facilities. Centre 2000 in Erin accommodates performance theatre, movie showings and

	2020*	2031	# increase	% increase
Orangeville	29,220	36,490**	7,270	19.1
Shelburne	8,354	10,000	1,646	19.7
Amaranth	4,079	4,680	601	14.7
East Garafraxa	2,579	3,150	571	22.1
Mono	8,609	9,770	1,161	13.5
Erin	12,098	14,940	2,842	23.5
Grand Valley	2,596	7,478	4,882	188.0
Total Market	67,535	86,508	18,973	28.1
Market Outside Orangeville	38,315	50,018	11,703	30.5

Table 4-17: Estimated current and future regional market population

* approximate, using values for 2019/20/21 from sources noted below

**build-out population

Sources:

- 1. Town of Orangeville Planning Department
- https://www.wellington.ca/en/resident-services/ resources/Planning/Growth-Forecast-OPA99/Watson--Associates-Forecast-update-FINAL-May-5-2015.pdf
- 3. https://www.shelburne.ca/en/town-hall/resources/ Documents/HEMSON_2020-Shelburne-Development-Charges-Study-12Mar20.pdf
- 4. https://www.dufferincounty.ca/explore-county
- 5. https://www.dufferincounty.ca/sites/default/files/ planning/officialplanconsolidated.pdf

recitals. Fixed seating totals 212. Grace Tipling Hall in Shelburne is an historic performing arts theatre located in the Town Hall. Seating capacity is 195.

The Centre Dufferin Recreation Complex in the Town of Shelburne is the location of most of the municipality's existing facilities.

Grand Valley & District Community Centre includes an arena and a hall with a community kitchen. The Township of Amaranth has agreements with both the Towns of Shelburne and Grand Valley for residents to access the Centre Dufferin Recreation Complex and Grand Valley Arena and Community Centre. Library Services are also provided through agreements with the Towns of Grand Valley and Shelburne. ²⁰ The Township provides a ball diamond and a soccer field.

The Township of East Garafraxa has a small indoor hall and has an agreement with the Town of Grand Valley for residents to access the Grand Valley Arena and Community Centre. Library services are also provide through an agreement with the Town.²¹

Estimates of Future Facility Requirements from a Regional Perspective

The following calculations estimate future facility needs in the 'collective' market outside Orangeville, using population based provision levels derived from foregoing assessments or total regional supply. They project current levels of supply to the end of the Master Plan's term in an attempt to anticipate potential need, all other things remaining equal. At the same time, these are very high-level estimates and assume existing facilities are used to capacity. All future facility needs would need to be confirmed based on actual use and documented unmet demand. As a regional exercise, this would require collaborative planning and service provision among all municipalities involved [see Section 6 for discussion].

Arenas

A simple population-based ratio of supply in relation to the current number of seven traditional ice pads²² in the region is 1:9,648 (67,535/7). At this level of supply, population growth outside Orangeville to 2031 of 11,703 will generate demand for an additional 1.2 ice pads.

Indoor Pools

Applying the Town's current 1:29,220 provision level to total 2031 population 2031 in the regional outside Orangeville indicates the need for 1.7 (50,018/29,220) indoor pools.

²⁰ Watson & Associates Ltd. Township of Amaranth. 2019 Development Charges Background Study. (for public circulation and comment). p.5-3.

²¹ Watson & Associates Ltd. Township of East Garafraxa. 2019 Development Charges Background Study. (for public circulation and comment). p.5-3.

Ball Diamonds

A simple population-based ratio of supply in relation to the current number of 24 ball diamonds in the region is 1:2,814 (67,535/24). At this level of supply, population growth outside Orangeville to 2031 of 11,703 will generate demand for an additional 4.2 ball diamonds, counting each lit and unlit ball diamonds as one. Using the Townbased provision ratio calculated above, need increases to 5.6 unlit diamonds for municipalities outside Orangeville (11,703/2,087).

Soccer Fields

A simple population-based ratio of supply in relation to the current number of 23 ball soccer fields in the region is 1:2,936 (67,535/23). At this level of supply, population growth outside Orangeville to 2031 of 11,703 will generate demand for an additional 3.9 soccer fields, counting each lit and field as one. Using the Town-based provision ratio calculated above, need decreases to the equivalent of 2.6 unlit soccer fields for municipalities outside Orangeville (11,703/4,427). These figures assume the many school fields currently used for soccer continue to supplement municipal supplies.

Lacrosse Fields (artificial turf)

If provided in Orangeville, these will be the first municipally owned fields of this type. As discussed above, the primary intent is to initiate a Town-based 'home' for the Orangeville Northmen. Interest in providing additional facilities - for soccer and/or lacrosse and whether natural or artificial turf - should only be considered in partnership with other area municipalities.

The supply and use of private and not-for-profit facilities in Erin and Mono should be taken into account determining need. Table 4-19 summarizes the above estimates.

Future Facility Plans in Area Municipalities

The estimates of the regional facility needs are not supported by the master plans, development charges studies, and current budgets for the surrounding municipalities.²³ Local plans are much more detailed in their determination of needs than the above estimates, and are based on individual municipal needs as opposed to a regional perspective. None of the individual municipalities, for example, could reasonably support an indoor pool. The collective population base, however, suggests need for a facility. The differences in findings reflect different perspectives on the extent of how the geographic area functions as a service market.

Neither of the plans for the Towns of Erin and Mono recommend adding ball diamonds, soccer fields (or tennis courts) to municipal supply in their respective planning periods. The Town of Mono's Plan points to environmental and land use legislation as constraints to sufficient future population growth to generate additional demand for these facilities.

²³ As per web-based information on facility plans.

Municipal Facilities	Erin	Shelburne	Mono	Grand Valley	Amaranth	East Garafraxa	Totals
Indoor Recreation							
arena	2	1		1	*	*	4
swimming pool							
community space/banquet hall	3	4	6	1	*	1*	14
community kitchen				1	*	*	1
athletic field							
Arts/Culture							
community theatre	1	1					2
library	1	1		1	*	*	3
Outdoor Recreation							
swimming pool		1					1
ball diamond	5	5	3	1	1		15
soccer field	9	4			1		14
tennis court	5		4**				9
pickleball court		yes					yes
lawn bowling			1				1

Table 4-18: Existing recreation facilities throughout the region

*agreements with Town of Grand Valley; **2 also used for pickleball

Key recommendations in the Town of Erin's Plan that will represent expenditures for the municipality include upgrades/improvements to the three community centres. These costs were brought forward from previously prepared building condition assessments and represent a total of \$2,696,400 to 2029 (p.44).²⁴ The Plan noted a total of \$240,000 in the Town's 2019 and 2021 capital budgets for indoor facility improvements to Erin Community Centre (p. 23). The Town's current budget indicates an application has been submitted for a \$2.4m ICIP grant to cover capital expenditures for the Centre.

Council minutes from the Town of Shelburne indicate a cricket field (with regulation infield and no outfield) was approved for KTH Park for part of the 2019 season.²⁵

Amaranth's 2019 DC Study allocates approximately \$2.7m in capital for parks and recreation services over ten years, including Township's share of improvements or expansion at the Centre Dufferin Recreation Complex, and an expansion to the Grand Valley Community Centre (p.5-3).

East Garafraxa's 2019 DC Study allocates approximately \$348,000 in capital for parks and recreation services over ten years, including the Township's share of an expansion to the Grand Valley Community Centre (p. 5-3).

25 CAO report 2019-09

One of the recommendations in the Town of Erin's Plan compares to proposed changes at Orangeville's Tony Rose Sports Complex:

"...it is recommended that the Town develop a new multi-use recreation facility within Hillsburgh's urban boundary, contingent on the decommissioning of the undersized Hillsburgh Arena as an ice pad. Barbour Field is the recommended site for a future multi-use recreation facility, as it is a large open parcel of land already in the Town's ownership and able to accommodate additional development (contingent on municipal servicing).

Recognizing the community value of the Hillsburgh site and repurposing it with the same level of activity will be important. Once the ice is decommissioned...there may be opportunities as a multi-purpose facility for use by a variety of community, private and/ or sport groups (i.e. pickleball, rock climbing, gymnastics, etc.), however, the feasibility of this will require further assessment. It is also important to recognize that repurposing of this facility would not equate to a standard new municipal gymnasium or similar space and would require upgrades to meet AODA requirements" (p.46).

"As part of the feasibility and business planning exercise for a new multi-use recreation facility, consider the inclusion of a full-size gymnasium as part of the building program to accommodate a variety of program and rental opportunities" (p. 56).

The plans and budgetary commitments of surrounding municipalities to develop recreation facilities over the next ten years have

²⁴ Building condition assessments: Pinchin Ltd., Nov. 30, 2018, Jan. 11 and Jan. 14, 2019.

implications for service provision in the Town of Orangeville. Decisions by other communities will affect areas in which Orangeville functions as a regional service centre or could potentially do so. As a major recreation complex, Alder Street Recreation Centre is already regional serving. Depending on their location and configuration, however, facilities such as ball diamonds and soccer fields can be local or regional serving. Facility plans, such as those for a Hillsburgh complex, that may duplicate services could detract from opportunities to serve a larger market collectively. Alternately, reducing existing services will also affect the overall market. At the same time, the plans/ studies of other municipalities and this Master Plan are all largely aligned temporally - all more or less cover the current decade. This may be an opportune time, therefore, to investigate participating in regional service planning where appropriate and feasible. This topic is discussed in Section 6.

Dedicated Community Arts

Centre

Although it is difficult to separate 'local' and 'regional' arts facilities into mutually exclusive categories, the development of facilities in Orangeville to serve the arts could also be approached with a regional perspective in mind. If the focus is to serve the Town's population only, the nature and extent of facility development might be limited to that proposed for the Alder Recreation Centre - provided a sufficient range of arts programming can be accommodated in the design and provision of spaces within the complex. Serving the regional market, however, should ideally involve all relevant municipalities in an approach that is based on collaboration as opposed to competition - both in service to residents and in leveraging visitors to the Orangeville/Dufferin County²⁶ area. For the arts, the extent of the regional market may differ from that for sports and recreation, since the availability of existing facilities differs.

26 Referred to as the Orangeville/Dufferin County economy in the Municipal Cultural Plan.

Future Facility Needs	In Orangeville	Outside Orangeville	Total
Traditional ice pad	1.1	1.2	2
Indoor swimming pool	0.2	1.7	1 to 2
Ball diamonds	3.5	4.2 to 5.6	7 to 9
Soccer fields	0	2.6 to 3.9	2 to 4
Lacrosse fields/artificial turf	2	0	2

Table 4-19: Estimated current and future regional market population

The Municipal Cultural Plan appears to support this approach: "Collaboration and Community: Partnerships and cooperation between cultural groups and the Town will be cultivated and cultural initiatives that build, coalesce and connect communities, both within Orangeville and throughout the region, will be fostered" (p.11).

A regional approach could better justify development of a dedicated cultural centre for the performing and visual arts and heritage/ culture that integrates community and visitor programming (i.e., municipal programs for all ages, amateur/professional artists/artisans, and visiting spectators/patrons). It would also require a broad scope in determining the specific needs to be met at a facility in Orangeville in relation to facilities and services that already exist in the area. As noted above, both Erin and Mono have performing arts facilities.

With respect to arts facilities, the 'region' might also extend beyond the communities considered in this Plan. For example, Alton Mill Arts Centre in Caledon is a ten-minute drive from Orangeville. After a long process of restoration, it currently houses 25 studio artists, galleries, a heritage museum, café, shops and an event venue (e.g., weddings, banquets, etc.). The Town of Caledon, therefore, is one of a number of potential interests that could be part of a regional partnership model for providing enhanced facilities for the arts. Other area municipalities would also have to be included in determining the needs/interests to be met at an arts centre in Orangeville. This level of investigation will require a detailed feasibility study and business plan.

	 The current population base for the regional market for recreation services is 67,535 including the Town. It is anticipated to grow to approximately 85,500 by 2031.
	 Orangeville's projected 2031 population of 36,490 represents the build-out total. Beyond that point, new residents in surrounding communities will be the primary source of demand for access to recreation services - both in their own communities and in the Town.
٢y	 High level projections of recreation facility needs based solely on total regional population figures indicate need for the following additional facilities: 2 traditional ice pads, 2 community pools, between 7 and 9 ball diamonds, and between 2 and 4 soccer fields.
Summary	 Future facility plans of other municipalities in the region do not reflect this level of provision, either individually or collectively.
Su	 Readily available plans, studies and budgetary commitments of other municipalities make provisions that will have implications for facility supply in the Orangeville in areas where the Town now functions, or may in future function, as a regional service centre.
	 The temporally aligned nature of all the plans of all of these municipalities suggests an opportunity to begin participation in regional service planning.
	 A collaborative, regional approach to providing an all-arts inclusive cultural centre might be an appropriate approach to provision.
lations	 The Town of Orangeville should initiate discussions with all municipalities in the regional market to develop a collaborative approach to joint facility planning and provision, where appropriate and feasible.
Recommendations	 The Town should consider approaching other municipalities in the regional market to jointly prepare a feasibility study for developing a regional-serving arts and cultural centre.
Reco	

Figure 4-30: Serving the regional market summary and recommendations

4.7 Regional Serving Recreation Hubs

As noted above, cursory projections indicate the following recreation facility needs for the following facilities:

- 2 traditional ice pads (one for Orangeville and one for the balance of the region)
- 2 community pools (both for the region)
- 7 to 9 ball diamonds (3 for Orangeville and balance for the region)
- 2 to 4 soccer fields (0 for Orangeville and balance for the region)
- 2 lacrosse/artificial turf fields (both for Orangeville)

Once all use is consolidated at Alder Street, it is anticipated that the pool will be at capacity, and Alder Street will be increasingly unable to accommodate non-residents. Collectively, the regional population may require two additional community pools and ice pads. Indicators also suggest a considerable number of ball diamonds and playing fields will be needed to accommodate regional population growth. Of course, any commitment to developing major recreation facilities must be assessed in terms of feasibility and ongoing monitoring of actual use/demand, and this work may reduce the need for the numbers shown above. At the same time, it is useful to consider how needed facilities might be provided in a manner that optimizes investment on the part of all

interested communities. Table 4-20 on the following page adds a third 'phase' to facility planning that focuses on joint efforts between Orangeville and other municipalities in the regional market to determine the feasibility of developing one or more regional-serving community recreation hubs.

Indoor facilities for consideration in a complex include a community pool, an ice pad and a municipal gym. An arts and culture centre would likely (although not necessarily) comprise a second, separate indoor facility. Field complexes for ball and lacrosse/soccer fields could comprise one or more outdoor hubs.

Each potential hub would require a jointly commissioned detailed study to determine feasibility and to select preferred locations. Some might combine both indoor and outdoor facilities. In particular, recommended changes to Tony Rose as part of this Plan's 'phase 2' should consider the long term potential to integrate any facility development that occurs here with regional intentions. Could this site, for example, accommodate an indoor/outdoor complex comprising a pool, an arena, and a lacrosse centre with sufficient fields for regional use or would the whole site be required to develop a facility to host lacrosse as a sport tourism venture? Alternately, could the Tony Rose site become the location for a regional arts and culture centre instead, with the 'phase 2' proposed indoor development in the Town of Erin becoming the regional centre for the purpose proposed in its Master Plan? A truly regional approach would consider locations outside Orangeville for some of these facilities and encourage inter-municipal travel for various

Phase 1: Facility Changes at Alder Street Recreation Centre (short-term)	Phase 2: Facility Changes at Tony Rose Memorial Sports Centre (medium term)	Phase 3: Assess Feasibility for Regional-Serving Community Hubs (long-term)
 expand existing 6-lane lap pool to an 8-lane facility 	 remove 6-lane pool 	 2nd community pool
 replace existing single wet slide with indoor spray pad and water play structure aquatic play space 		
 add therapeutic pool 		
– add a third 185' x 85' ice pad	– remove B Rink	- 4th traditional ice pad
 add a 85' x 85' mini training/leisure pad 	 repurpose A Rink to indoor fieldhouse/gym 	 replace field house with double or triple gym
 consolidate library on main floor with 14,000 to 16,000 square feet, including program space 	 repurpose main branch as multi-purpose black box theatre and amenities (optional location) 	
 replace existing cold walking track with warm/cold walking path throughout entire second floor 		
 re-purpose vacated Humber College space (2021) for programming, large banquet, meeting, office and other multipurpose uses multi-purpose black box theatre and amenities (optional location) 	 multi-purpose black box theatre and amenities (optional location) 	 arts and culture centre
 parking lot expansion and resurfacing, including construction of a new parking space to the east to serve Twisters Gymnastics and accessible entrance to the aquatics centre 		
	 2 artificial lit lacrosse/ soccer fields, with seasonal or permanent domes 	 athletic field complex
	 office, meeting, storage space for organized users (indoors) 	
		 ball diamond complex
	 Alder Street Recreation Centre (short-term) expand existing 6-lane lap pool to an 8-lane facility replace existing single wet slide with indoor spray pad and water play structure aquatic play space add therapeutic pool add a third 185' x 85' ice pad add a 85' x 85' mini training/leisure pad consolidate library on main floor with 14,000 to 16,000 square feet, including program space replace existing cold walking track with warm/cold walking path throughout entire second floor re-purpose vacated Humber College space (2021) for programming, large banquet, meeting, office and other multipurpose uses multi-purpose black box theatre and amenities (optional location) parking lot expansion and resurfacing, including construction of a new parking space to the east to serve Twisters Gymnastics and accessible entrance to the aquatics 	Alder Street Recreation Centre (short-term) Changes at Tony Rose Memorial Sports Centre (medium term) - expand existing 6-lane lap pool to an 8-lane facility - remove 6-lane pool - replace existing single wet slide with indoor spray pad and water play structure aquatic play space - remove 6-lane pool - add a third 185' x 85' ice pad - remove B Rink - add a 85' x 85' mini training/leisure pad - repurpose A Rink to indoor fieldhouse/gym - consolidate library on main floor with 14,000 to 16,000 square feet, including program space - repurpose main branch as multi-purpose black box theatre and amenities (optional location) - replace existing cold walking track with warm/cold walking path throughout entire second floor - multi-purpose black box theatre and amenities (optional location) - repurpose vacated Humber College space (2021) for programming, large banquet, meeting, office and other multipurpose uses - multi-purpose black box theatre and amenities (optional location) - parking lot expansion and resurfacing, including construction of a new parking space to the east to serve Twisters Gymnastics and accessible entrance to the aquatics centre - 2 artificial lit lacrosse/ soccer fields, with seasonal or permanent domes

Table 4-20: Phased implementation of recreation hubs (phase 3)

recreation programs/activities. As mentioned above, it is assumed that Orangeville residents will continue to travel to other area municipalities to use recreation facilities particularly if future additional playing fields are provided in response to demand generated by new growth outside the Town. Assessments in foregoing discussions indicate that demand for sports fields to serve residents alone can be met with available municipal lands. Moreover, providing facilities to meet both local and regional demand within the Town's boundaries will not be possible given its limited land base.

The 2015 Parks Master Plan indicated that the Town should "considering securing or otherwise allocating land for a new Major Park for the development of an outdoor sport complex for either soccer, baseball or multi-use purposes, only where the following conditions exist:

- "Demonstrated need cannot be met within the existing park/school site system in the Town;
- A sustainable joint venture/partnership can be negotiated; and
- The initiative is supported by the community and business case analysis" (p. 61).

Any development beyond diamonds and fields to serve the local population will require accessing land outside the Town boundaries. In any case, the 2015 recommendations with respect to securing a joint venture and preparing a business case should be the basis for providing regional-serving field complexes. Two examples of sport field complexes are identified below.

Ball Diamond Complex

A 2017 business case²⁷ for a four-diamond complex in Langdon Alberta, which is immediately east of Calgary, is referenced here for its specifications on facility design. This proposal is for a four-diamond natural turf community facility designed to accommodate youth and adult levels and various types of ball sports. The following table identifies the components and amenities that are proposed for the facility. The total capital cost of the Quad Ball Diamond facility project is estimated at approximately \$3.5m (2017 dollars), excluding site servicing and preparation.

Component/Amenity (for each diamond):

- Playing surfaces (grass/turf) *Irrigated
- Shale infield and warning track
- Outfield fencing (8 feet)
- Side fencing (4 feet)
- Dugouts
- Support building
- (concession, washroom/showers, etc.)
- Tournament board and shelter area
- Lighting
- Bleachers
- Fenced and covered kids play area

Sports Field Complex

The Burnaby Lake Sports Complex in British Columbia²⁸ comprises five lit artificial turf fields. These include a warm-up field with no markings and four regulation athletic fields, all of which comprise the following for field lacrosse, field hockey and soccer:

- 2 x 24' soccer goals
- 2 x 24' soccer goals
- 2 x lacrosse goals
- 2 x field hockey goals

Each field is sized and configured to accommodate the three sports noted above, and one field can also accommodate Canadian and American football. Amenities include a 10,000 s.f. clubhouse, six change rooms, two meeting rooms, and officials' room, media coverage equipment, internet, and concessions. Appendix D contains a plan of this facility.

Available information indicates that in 2012, design and construction of one field at this location (which was a replacement) totaled \$1.1m. In 2020, the equivalent amount is \$1.2m. Generally, artificial turf fields can range in price from \$1m to \$1.5m. Four fields, therefore, would cost between \$4m and \$6m to provide, excluding all amenities, and site preparation/servicing. In Orangeville, land access/acquisition outside the Town boundaries is also a consideration since there is no land available within the municipality of sufficient size to provide a field complex.

The decision on the type of complex to provide should also consider the Town's goals with respect to sport tourism, as discussed elsewhere in the plan.

Summary	 Collectively, the region may require additional recreation facilities that could be co-located to optimize joint investment and use, on the basis of confirmed demand. A third 'phase' of facility planning focuses on potential joint efforts between Orangeville and other municipalities in the regional market to determine the feasibility of developing one or more regional-serving community recreation hubs. Planning for regional serving hubs anticipates inter-municipal travel to access recreation services and Orangeville's limited land base for significant facility development.
lations	 The Town of Orangeville should initiate discussions with all municipalities in the regional market to identify interest in indoor and outdoor joint community hub options and in commissioning detailed feasibility studies for these.
Recommendations	 The 2015 Parks Master Plan recommendations with respect to securing a joint venture and preparing a business case should be the basis of the Town's decision to consider participating in a regional-serving field complex.

Figure 4-31: Municipal serving recreation hubs summary and recommendations

4.8 Municipal Provision of Competitive Sports Facilities

This discussion distinguishes between facilities for community level competitions and those that serve elite athletes in provincially, nationally or internationally sanctioned events. Community level tournaments can often be hosted with municipal recreation facilities, provided there are a sufficient number to permit concurrent play and space/seating to accommodate spectators, appropriate-scale amenities (e.g., parking, change rooms/washrooms, food services) are nearby, and activity is far enough removed from residential areas to prevent nuisance issues. Ten sports groups reported that they currently host competitions/tournaments/ meets in Orangeville. Fifteen groups indicated they would do so or do so more often if appropriate facilities were made available. This Plan's recommendations to co-locate fields for minor ball, adult slo-pitch and lacrosse/

soccer are intended to support recreation level tournaments and meets. Similarly, the consolidation of arenas at Alder Recreation Centre will continue to support box lacrosse tournaments.

Competitive facilities for regional and larger sanctioned events represent significant capital and ongoing operating investment above and beyond those required for community-serving facilities (Figure 4-32). Therefore, the decision by municipalities to provide facilities that serve as competitive venues for elite sports should be based on formal policy that:

a) recognizes these services as supplementary to its mandate for community recreation: This requires definitions of community and elite level facilities and clarification of the difference between the two in terms of what they comprise, and the types of programs/activities they accommodate. This may include overlap. A community pool, for example, is suitable for training for sanctioned events even if it is not equipped to host them. For all sports, however, there is a point at which a different facility of



Figure 4-32: Competitive facilities represent significant capital and operational investment, and should only be provided based on formal policy.

much higher calibre must be provided in order to meet requirements for hosting sanctioned events. If the municipality chooses to provide these facilities, the rationale for doing so should be supported by goals and objectives in the area of sport tourism. In effect, this removes the facility from those intended to serve community level recreation, and places it in the realm of economic development since its primary purpose is to attract large-scale events to the municipality. This also justifies financing its development from economic development grants and budgets.

b) requires confirmation of current need and future sustainability of their primary function as competitive venues: This would take the form of a detailed business plan, prepared by the proponents of facility development. The municipality may decide to pursue an economic development goal to become a major centre for sanctioned events in a specific sport or community sports groups may propose the provision of a competitive venue for their sport. Either way, a business plan that demonstrates a current and future market for the facility, as well as its financial feasibility should be the basis for decision making. The business plan should assume that the primary purpose of the facility is to attract and host sanctioned competitions, meets, or tournaments (depending on the facility being considered). Although facilities designed for elite competition can also be expected to meet community recreation needs, these uses are secondary to confirming feasibility for its primary purpose. Its sustainability will depend on high levels of use for competitions, and so should be determined on that basis alone.

Aquatic Facilities

The Orangeville Otters are interested in a new 10-lane competition tank for short course (25m) events with electronic timing, and without the loss of current pool space. It was noted that, once a new competitive pool is added to supply, the combination of it and the current Alder Street facilities would be suitable for current needs and anticipated growth. A competitive pool would provide increased lane space, a high quality training environment, and facilities to host sanctioned meets. At the same time, it would provide additional facilities for community programming.

Until recently, with the development of the Toronto Pan Am Sports Centre, the market for elite competitive facilities in the GTA and area may have been underserved. Previously, the region was served by three competitive aquatic facilities that have been in existence for some time: Douglas Snow in North York (built 1988), the Etobicoke Olympian (built 1975), and the University of Toronto Athletic Centre (built over 30 years ago).

The Pan Am Sports Centre, which was built for the 2015 Pan Am Games now serves both elite and recreational markets. It is home to Swim Canada, Dive Canada, Synchro Canada, Swim Ontario, Dive Ontario, Synchro Canada and local high performance clubs. The 50m, 10lane competition pool was built to international standards. Facilities also include a dive tank and a training pool with two moveable floor sections to adjust depth level. Permanent gallery seating totals 2,277 and 24 mobilityaided seats.²⁹

If the Town is interested in providing a competitive pool to support economic development goals, a feasibility study and business plan should be prepared to determine if there is sufficient demand for another facility in the GTA and area, whether it should be developed in Orangeville, and if funding is available from upper levels of government to support the infrastructure required to host sanctioned meets.

Athletic Field Facilities

Beyond provision of artificial turf fields to support community-based lacrosse activity, the Town may choose to provide a field complex as a sport tourism development goal. The strong, long-standing presence of the Orangeville-based Northmen makes lacrosse an obvious choice for sport tourism with a view to attracting both provincial and national competitions. Whether this level of provision could be accommodated at Tony Rose or would require access to land outsider the Town's boundaries will depend on the determination of local and regional community recreation needs in relation to decisions to develop a niche in the sport tourism market. - The Town should only provide facilities for elite sports if supported by economic development policy related to sport tourism and confirmation of a market for facilities that will be supported primarily by competitive events.



²⁹ https://tpasc.ca/facility/competition-pool

Parks



5.0 Parks

5.1 Parks Overview

Orangeville has approximately 49 hectares of parkland, spread over 35 parks. Playing fields and playgrounds on school properties provide additional park space. The Island Lake Conservation Area in the Town of Mono, on the border with Orangeville, provides 332 ha of natural space and is used by many residents. The Town also has over 20 km of multi-use trails connecting various parks and neighbourhoods. In addition to sports fields, park features include 26 playgrounds, two splashpads, one bike skills park, one skateboard park, 6 tennis courts, and a variety of open spaces for enjoying active or passive activities. The map on the following pages (Figure 5-1) shows the locations and features of each Orangeville park. This information is also presented in table format in Appendix B.

Municipal Inventory

Orangeville has 35 parks that invite a range of passive and active activities, host events, and beautify the Town. Parks are classified as follows:

Major Parks

- Alder Parklands
- Idyllwilde Park
- Rotary Park

Community Parks

- Fendley Park
- Harvey Curry Park
- Kay Cee Gardens
- Orangeville Lion's Park
- Murray's Mountain Park
- Off-leash Dog Park
- Princess of Wales Park
- Springbrook Park

Neighbourhood Parks

- Erindale Park
- Kin Family Park
- Mother Teresa Park
- Myr Morrow Park
- Parkinson Park
- PH9/10 Park
- Rebecca Hills Park
- Ryan Meadows Park

Urban Greens

- Alexandra Park
- Bennett Street Parkette
- Cedarstone Park
- Credit Lake Park

- Haley Parkette
- Island Court Park
- Karen Court Park
- Maywood Park
- Mill Street Park
- Railway Parkette
- Ridgewood Park
- Tweedy Parkette
- Village Green Park
- Walsh Crescent Park
- Young Court Parkette

Natural Areas

- Dragonfly Park

Additional Contributions to Park Supply

Island Lake CA

Island Lake Conservation Area is located on the north-east border of Orangeville, in the Town of Mono. It is easily accessible to Orangeville residents, with many choosing to enter the park on foot, parking their cars in the Home Hardware parking lot on 4th Avenue. The proprietor of the Home Hardware has supported this practice for a number of years. Island Lake provides an outdoor oasis with over 332 hectares of lake, wetland and forest and offers year-round recreation opportunities. In the summer, the park's 8-kilometer lakeside loop is a well-maintained accessible trail for hikers and cyclists. Visitors can also fish, play volleyball, and picnic. In the winter, snowshoeing, skating and ice fishing are available.

Island Lake is managed by the Credit Valley Conservation Authority (CVC). The CVC works with the Town to host Town-run summer camps, as well as events on the Floating Stage, which was a joint project between the CVC and the Rotary Club of Orangeville Highlands, with additional funding from the Government of Canada and Home Hardware.¹ The floating stage also hosts performances as part of the popular Orangeville Blues & Jazz Festival.

	14-
LEGEND	Le .
O Alder Parklands P 🔕	-
🔘 Idyllwilde Park 🕥 吞 P	
🗌 🔿 Rotary Park 🖉 🖓 🖓 🖓	
🔘 🕞 Fendley Park 🕼 谷 P 🕼 🔇	
💛 Harvey Curry/Everyday Kids Park 🕼) 🕀 Р 🕕 🔇
🔿 🔘 Kay Cee Gardens 🕼 谷 🕕	
Orangeville Lions Club Sports Park	🧿 吞 Р 🐠
🔿 Murray's Mountain Park 🕼 吞 🌊	
Off-leash Dog Park 🛠	A CO
O Princess of Wales Park 🕖 🛠 P	AVER
Springbrook Park 谷 🕑	AD
🔾 Erindale Park 🕼 🔁	- 12-00
💛 Kin Family Park 🕼 🏵	ST.
🔘 Mother Teresa Park 🕢 🏵	the second
O Myr Morrow Park 🕢 谷	
🔿 Rebecca Hills Park 🕼 🕀	
🔿 Ryan Meadows Park 🕖 谷	
O Dragonfly Park 🕀	1
Island Court Parkette	
O Young Court Parkette	- The
○ PH 9/10 Park 🕢 🏵	
🔿 Parkinson Park 🕼 🕾	
🔿 Alexandra Park 🏵	111
O Bennett Street Park 🕾	6/01
🔿 Cedarstone Park 🕼 吞	1 m
🔿 Credit Lake Park 🕥	
🔘 Haley/Morrow Cres. Parkette 🌒 🛧	
Karen Court Park	
O Maywood Park 🕖 🏵	12
Mill Street Park 🔁 P	
C Railway Parkette	
🔘 Ridgewood Park 🕼 🔁	A
Tweedy Parkette	
💛 Village Green Park 🕼 🔁	
🔵 Walsh Crescent Park 🕼 🔁	

(17)

27)



Cemeteries

Cemeteries currently fall under the care of the Town Infrastructure Department, but there is a possibility they will be moved under the purview of Community Services. Orangeville has one Town-owned cemetery, the Greenwood Cemetery, located at the western edge of Town, just north of Broadway. The cemetery was created in 1876, and as such has tall, mature trees, and historic headstones dating back to the 1800s (Figure 5-2).

In other municipalities, historic and mature cemeteries like Orangeville's Greenwood Cemetery have constituted an important part of the green space system, particularly in dense/land-limited municipalities. For example, both Mount Pleasant and Park Lawn Cemetery in Toronto, have drawn condo developers and buyers to the adjacent areas, attracted by the park-like settings and guarantee of greenspace that can never be built on. Other examples include Meadowvale Cemetery in Brampton, and Streetsville Memorial in Mississauga, which include walking paths and nature-observation areas together with more formal gardens, encouraging people to visit and spend time on the grounds.

Picturesque cemeteries have increasingly been used for wedding photos, and even wedding ceremonies. The Williamsburg Cemetery in Kitchener, for example, also includes a chapel that can be rented for weddings. The City planned the development of the cemetery with this goal in mind and markets the rentals on a variety of wedding sites: "We're trying to encourage people to see this area as more than just a place where we bury our dead," [the Cemeteries Manager] said. "I see this cemetery as multi-use. It's here for the community to enjoy...Kitchener doesn't have an abundance of land,... The city planned very carefully to make the site inviting, with ponds, extensive landscaping, a long bridge snaking across the water, a wooden pergola and gazebo. The chapel itself is made of reclaimed honey-coloured brick, fir beams from the Newlands Textile building in Galt, and features a simple wood and white interior, a soaring ceiling and a wall of windows looking onto the fountains."

These and other opportunities to make the Greenwood Cemetery a more multi-use park space, while respecting its primary character as a quiet, restive space, should be considered if cemeteries come under the responsibility of the Parks Division.



Figure 5-2: Orangeville Greenwood Cemetery

School Properties

School properties in Town also contribute playgrounds, ball diamonds, fields, hard top surfaces and basketball nets that are accessible to the community after school hours. Residents often use these areas for informal recreation, and organized sports clubs also use the ball diamonds and soccer fields at certain locations. School board-owned playgrounds, hard tops, and open fields are not included in the inventory considered in this chapter. However, soccer fields and ball diamonds that are booked by Town clubs are considered in the inventory discussed in section 4 Facilities.

Classification

Orangeville's parks are organized per the parks classification system presented in the 2015 Parks Master Plan. The table on the following pages (Table 5-1) summarizes the classification system according to the six types of parks (Major Park, Community Park, Neighbourhood Park, Urban Greens, Natural Areas, and Trails), their general characteristics, location, facilities/ amenities, and provision targets.

	Major Park	Community Park	Neighbourhood Park
General Characteristics	A park with major cultural, recreational or historical significance, that draws visitors from surrounding municipalities. May also serve as a neighbourhood or community park for nearby residents. Generally 4 ha in size or greater.	A park that may serve multiple neighbourhoods, and serve a limited community-wide function. Has some specialized facilities and support amenities. Generally 2 ha in size or greater.	Parks intended to serve the needs of residents within 5 to 0 minutes walking distance, and serve as a neighbourhood focal point. Generally 1 – 2 ha in size.
Parks in this Category	Rotary/Idyllwilde Park, Alder Street Parklands, Dragonfly Park	Fendley, Harvey Curry, Kay Cee Gardens, Lions Park, Murray's Mountain, Off- leash Dog park, Princess of Wales, and Springbrook	Erindale, Kin, Mother Theresa, Myr Morrow, PH 9/10, Rebecca Hills, Ryan Meadows, Parkinson Crescent, Young Court
Current Provision and Targets	3 locations; total 22.54 ha (0.78 ha/1000 people) Target: maintain	9 locations; total 14.57 ha (0.5 ha/1000 people) Target: maintain	7 locations; total 8.61 ha (0.3 ha/1000 people) Target (carried over from 2015 Plan): 1ha/1000
Access and Location	Connected to trail network, near public transit, near major road, may share site with recreation facility or school	Connected to trail network, near public transit, near major road, may share site with recreation facility or school	Central to neighbourhood, connected to trail network, prominent street frontage, may be adjacent to schools or stormwater management facilities

Urban Greens	Natural Areas	Trails
A small park that can be located in any part of the Town, including along trails. Depending on amenities and location, they can serve different purposes. Generally less than 1ha in size	Conservation lands that are compatible with some public access, such as for trails, outdoor education, fishing, birdwatching, nature appreciation. Located along natural corridors, watercourses, waterbodies, wetlands, wooded areas etc. Provide ecosystem services and support eco-tourism	Includes unpaved hiking trails, paved multi-use trials, as well as on street cycling facilities. Located throughout Town, in all types of land uses.
Alexandra, Bennett Drive, Cedarstone, Credit Lake, Haley, Island Court, Karen Court, Maywood, Mill Street, Railway, Ridgewood, Tweedy, Village Green, Walsh Crescent	Dragonfly Park (only 'natural area' that is formalized for public access)	NA
14 locations; total 2.87 ha (0.1 ha/1000 people) Target: maintain	One location; total 115.6 ha (4 ha/1000 people) Target: maintain	19.5 km (13.1 km trials and 6.4 km walkways/pathways/ linkages Target: maintain
Connected to pedestrian/ cycling network, may be integrated with natural areas, stormwater management facilities, and trails; high elevation points with scenic views; downtown core/mixed- use areas	Protected areas, reintroduced natural areas in urban area. Public access to be determined based on conservation/management objectives	Walking/hiking trails located in natural areas, multi-use trails located in natural areas and urban areas

Table 5-1: Parks classification system adapted from the 2015 Orangeville Parks Master Plan

	Major Park	Community Park	Neighbourhood Park
Examples of Design, Facility and Program Considerations	Mix of manicured, natural and hardscape	Mix of manicured, natural and hardscape	Mix of manicured, natural and hardscape
	Supports for special events, sports fields, multi-use courts, play structures, splash pads, BMX/skateboard facilities, passive space, trails, gardens, lighting, seating, washrooms, parking	Sports fields, multi-use courts, play structures, splash pads, BMX/ skateboard facilities, passive space, trails, gardens, lighting, seating, washrooms, parking	Informal sports fields/ courts, play structures, passive space, trails, gardens, lighting, seating

Use

As illustrated by Figure 5-3 on the facing page, the random and online resident household surveys revealed that parks are well-used by residents, with three quarters (76%) of telephone respondents, and 90% of online respondents visiting parks for unstructured activities, such as using playgrounds and splash pads, walking, observing nature, picnicking etc. The most popular parks for these activities are Fendley Park, Rotary and Idyllwilde Parks, Harvey Curry/Every Kids Park (Figure 5-4). Use of parks for structured activities (organized sports) is discussed in section 4 Facilities.

For those who do not visits parks, the most common reasons included lack of time/too busy, not interested, not aware of locations/ what's offered, insufficient variety for different ages, and lack of amenities. Figure 5-5 shows the frequency that these and other reasons were selected in the online and telephone survey.

Urban Greens	Natural Areas	Trails
Mix of manicured, natural and hardscape	Sensitive to natural functions, habitats etc.	Design based on trail type Clear access points and
Paved courts, play structures, passive space, trails, gardens, lighting, seating	·	wayfinding signage, benches, lighting, fitness stations, trailheads with parking, bike racks, washrooms, mapping

Table 5-1 continued: Parks classification system adapted from the 2015 Orangeville Parks Master Plan

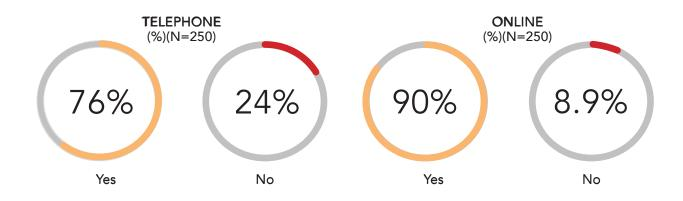
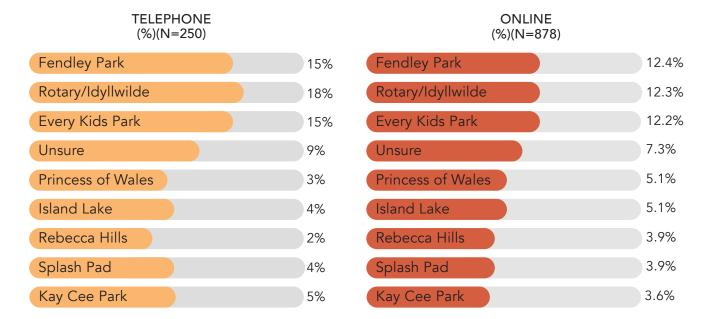
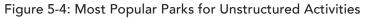


Figure 5-3: Percent of residents who visit Town parks for unstructured activities





Top responses only are included here. Multiple responses allowed. Additional parks selected in the survey received 3% of votes or less, and are not listed here.

TELEPHONE (%)(N=250)	1	50	100
Lack of Time/Too Busy			24%
Not Interested			18%
Unaware of Locations			7%
No Offerings for Different Age	s		11%
Lack of Amenities			5%
Not enough Vibrancy			3%
Unsure			2%
No Offerings of Non-sport			6%
Too Expensive to Use			4%
Personal Health Conditions			6%
No Accessibility			5%
ONLINE (%)(N=250)	1	50	100
ONLINE (%)(N=250) Lack of Time/Too Busy	1	50	100 34.7%
	1	50	
Lack of Time/Too Busy	1	50	34.7%
Lack of Time/Too Busy Not Interested		50	34.7% 28.8%
Lack of Time/Too Busy Not Interested Unaware of Locations		50	34.7% 28.8% 15.3%
Lack of Time/Too Busy Not Interested Unaware of Locations No Offerings for Different Ages		50	34.7% 28.8% 15.3% 13.6%
Lack of Time/Too Busy Not Interested Unaware of Locations No Offerings for Different Ages Lack of Amenities		50	34.7% 28.8% 15.3% 13.6% 10.2%
Lack of Time/Too Busy Not Interested Unaware of Locations No Offerings for Different Ages Lack of Amenities Not enough Vibrancy		50	34.7% 28.8% 15.3% 13.6% 10.2% 8.5%
Lack of Time/Too Busy Not Interested Unaware of Locations No Offerings for Different Ages Lack of Amenities Not enough Vibrancy Unsure		50	34.7% 28.8% 15.3% 13.6% 10.2% 8.5% 6.8%
Lack of Time/Too Busy Not Interested Unaware of Locations No Offerings for Different Ages Lack of Amenities Not enough Vibrancy Unsure No Offerings of Non-sport		50	34.7% 28.8% 15.3% 13.6% 10.2% 8.5% 6.8% 5.9%

Figure 5-5: Reason for Not Visiting Parks

Supply

Feedback obtained during consultation activities indicated that the community is generally satisfied with the amount and quality of parks in Orangeville, with a few exceptions that are discussed later in this section. Community feedback on the supply of sport facilities at parks (ball diamonds, soccer fields, tennis courts, multi-sport courts) is discussed in the Facilities Section.

Orangeville offers a total of 1.8 hectares of parkland per 1,000 people. Through a comparative analysis of similar municipalities, it was determined that on average, park provision is approximately 4.24 ha/1,000 people, with Orangeville providing the least (along with Orillia (also 1.8 ha, and Bradford close with 2.0ha/1,000 people) (Table 5-2). The comparative analysis in Appendix C has a detailed discussion of these numbers and how they were obtained.

By this measurement, Orangeville's total of 1.8 ha/1,000 people (not including Island Lake) is deficient in parkland. In order to better understand where this deficiency is occurring, Orangeville's provision, by park type, was compared to the average provision of each park type in other municipalities (Table 5-3 on facing page). The comparison shows that Orangeville is deficient in all categories, but to a greater extent in Community Parks, Neighbourhood Parks, and Natural Areas (however, if Island Lake is included as a Natural Area, this category would not be considered deficient). Orangeville is only slightly deficient in Major Parks and Urban Greens. Orangeville is a more densely populated town compared to the municipalities reviewed, so while it may not be possible to increase Orangeville's park provision to the average of 4 ha/1,000 people, it is still possible to increase the amount of park space in Town.

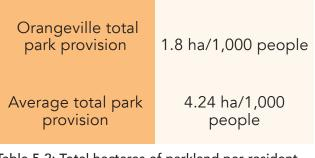


Table 5-2: Total hectares of parkland per resident in Orangeville and on average in comparable municipalities.

Orangeville Park Type	Orangeville Provision	Average Provision	Municipalities included in Calculation
Major	0.78	0.9	Brantford, Clarington, Lindsay, St. Thomas (regional/community)
Community	0.5	2	Bradford, Brantford, Caledon (Community/Neighbourhood), Clarington, Georgina, Lindsay, Orillia, St. Thomas (regional/ community)
Neighbourhood	0.3	1.1	Bradford, Brantford, Caledon (Community/Neighbourhood), Clarington, Georgina, Lindsay, Orillia, Stratford, St. Thomas (neighbourhood/sub- neighbourhood)
Urban Greens	0.1	0.3	Brantford, Caledon, Clarington, Georgina, St.Thomas (neighbourhood/sub-neighborhood)
Natural Areas	0.1	0.8	Brantford

Table 5-3: Orangeville park provision compared to average provision in other municipalities

Distribution

Understanding the distribution of parks across the Town is important in ensuring residents are provided a reasonable level of access to parks, and their associated amenities. Based on this evaluation, any areas deficient in parkland will be identified. This information will prove particularly important to supporting parks planning moving forward, and the development of new parks. As per the 2015 Parks Plan, each park type is meant to service a specific area:

Major: serves the whole Town, may be a regional attraction

Community: serves multiple neighbourhoods, possibly a town-wide attraction

Neighbourhood: serves residents within a 400-800m radius (5-10 minute walking distance)

Urban Green: varies by location - may act as a neighbourhood park if in a residential area, may act as a Major or Community Park if located downtown or near other attractions

Natural Area: varies depending on size, location, and amenities - may act as Neighbourhood, Community, or Major park

Trails: varies depending on size, location, and amenities - may act as Neighbourhood, Community, or Major park

Most municipalities are moving toward a 400m maximum as a best practice. In line with this, we have based our assessments on the assumption that ideally, all residents should be within a 5-minute walk (400 metres) to a park. The map on the following pages shows the 400 metre-radius around each park. Figure 5-6 on the following page shows that, for the most part, the Town is well served by parks in terms of geographic distribution and access. Key areas that appear to be underserved include:

- North of Broadway, along First Street: the gap would be hard to address without acquiring land, demolishing what is existing and creating a new park. Given the density of parks just south and north-east, that would not be warranted.
- Parkview Drive: residents there have access to the fields and playgrounds at Parkinson Centennial School and Ecole Quatre-Rivieres as well, although school radii are not shown on this map.
- Spencer-Sandringham area: residents in this area are further outside the boundary of nearby parks, and the commercial/industrial area north-east of the neighbourhood further separates them from other parks.

To some extent, gaps are mitigated by green space on school properties, which the map does not show. For the Spencer-Sandringham area, however, the gap is significant. Possibilities for a new park in this area are discussed later in this section.

5.2 Park Features

Playgrounds

Orangeville has 26 playgrounds distributed throughout the Town. The comparative analysis revealed an average playground number of 34.5 (and a median of 29), indicating Orangeville is somewhat below other municipalities in playground provision.

Community and staff consultations revealed very few complaints about the number and quality of playgrounds. One comment was received noting a need for a new play structure at Lions Club Sports Park, a couple comments emerged on the need for a playground downtown, and multiple comments were received regarding upgrades to play equipment at Rebecca Hills Park. These parks will be discussed further in the Existing Parks and New Parks sections below.

Splash Pads

Orangeville has two splash pads, one each at Fendley and Harvey Curry Parks. The comparative analysis showed an average of 4 (median of 3) splash pads in comparable municipalities, indicating Orangeville is relatively low in splash pad provision.

The splash pads are well used according to community and staff consultations. Fendley and Harvey Curry Parks were the most frequently used parks, as reported in the online survey (at 12%, tied with Rotary Park), and the second most used park according to the telephone survey, with 15% of residents visiting the two parks most often. The splash pads are the main features at both parks, suggesting that residents are visiting these parks for that specific feature. While actual numbers were not available, staff mentioned that visitors come from out of Town to use the splash pads.

The splash pad at Harvey Curry Park is undergoing an extensive renovation that will include accessible amenities for kids of all abilities. Possibilities for adding a third splash pad will be discussed further in the Upgrades to Existing Parks section below.

Skate parks

Orangeville has one skateboard park located in Rotary Park. Supply is in line with the comparative analysis, which showed an average of 1.5 skateboard parks per municipality. Consultations indicated the skateboard park is very popular, with considerable interest in the possibility of adding a second skateboard park, or mini skateboard pads.

Bike Pump Tracks

The bike pump track was constructed by the Lions Club at the Alder Parklands, with the original plan involving a bike club that would maintain it. However, it has fallen into disrepair and is often unusable, according to consultations. The Lions Club is in discussion with the Town to convert it to an asphalt pump track. In addition to converting the Alder dirt pump track to asphalt, consultations revealed some desire for adding a second pump track at a different location. The average frequency of bike skills parks in the comparative analysis was 0.3, indicating that Orangeville is currently relatively well supplied with these facilities.

LEGEND

- Alder Parklands
- Idyllwilde Park
- Rotary Park
- Fendley Park
- Harvey Curry/Every Kids Park
- Kay Cee Gardens
- Orangeville Lions Club Sports Park

(32)

(13)

7

(20)

(17)

(22)

(33)

(1)

(10)

(24)

(4)

(27)

- Murray's Mountain Park
- Off-leash Dog Park
- Princess of Wales Park Springbrook
-) Park
-) Erindale Park
- Kin Family Park
- O Mother Teresa Park
- Myr Morrow Park
- O Rebecca Hills Park
- 🔘 Ryan Meadows Park
- O Dragonfly Park
- Island Court Parkette
- O Young Court Parkette
- PH 9/10 Park
- Parkinson Park
- Alexandra Park
- Bennett Street Park
- Cedarstone Park
- Credit Lake Park
- Haley/Morrow Cres. Parkette
- Karen Court Park
- Maywood Park
- Mill Street Park
- 🔵 Railway Parkette
- Ridgewood Park
- Tweedy Parkette
- Village Green Park
- Walsh Crescent Park



Dog Parks

Orangeville has one designated off-leash dog park on Hansen Boulevard. It is located on land that will soon be developed as a 600-unit condominium. Part of the development plan includes a new, smaller (1.6 hectare /4 acre) dog park on the same parcel of land, but in a different location. Consultations indicated an interest in a second dog park, in another part of Town, preferably the southwest. Dog parks were not included in the analysis of comparative municipalities.

Outdoor Rinks

Orangeville has four outdoor skating rinks at Idyllwilde Park, Lions Park, Princess of Wales Park, and beside Tony Rose Memorial Sports Centre (five, if including skating at Island Lake). The rinks are natural ice, and are built and maintained by Town staff. Additional volunteer-supported ice rinks may be available in varying numbers and locations from year to year, depending on volunteer interest. Multiple comments were received during consultations requesting an outdoor rink, which could mean that many residents are not aware of the outdoor rinks available. There were also requests for a skating trail, which Orangeville does not currently have. Average outdoor rink provision in comparable municipalities was 4.9, meaning Orangeville's supply is in keeping with the norm.

Exercise Equipment

Orangeville has adult exercise equipment at Kay Cee Gardens and Lions Club Sports Park. Anecdotally, staff mentioned equipment at Kay Cee Gardens was very popular with seniors, but it was not mentioned in other community consultation.

Community Gardens

Orangeville currently has one community garden located on Dufferin County property at the Edelbrock Centre. There are 24 plots, with one dedicated to growing food for the food bank. There is a waitlist of residents who are interested in renting a plot, when one becomes available. There are plans to develop a bus station on the property, and shifting the location of the garden. However residents have expressed resistance to this plan, not wanting the garden to be close to the bus station and road. In consultations, staff mentioned other possible sites for the garden were provided, however, garden volunteers rejected the suggested locations on the grounds that they are not easily accessible and they feel the garden should remain downtown.

Trails

New trails, connections, and maintenance was a clear priority in consultations, and can be summed up in two main requests:

- more maintenance in the winter
- a connected trail system throughout the Town

The Town adopted a new Cycling and Trails Master Plan in 2019, which assessed trails in depth. As this Master Plan was just recently completed, the Town has only begun to act on its recommendations. Trails are also outside of the scope of the Recreation and Parks Master Plan. However, due to the overwhelming number of comments received pertaining to trails, they are clearly of primary interest to Orangeville residents and should be prioritized.

5.3 General Park Considerations

Accessibility

Parks need to be upgraded over time to address the need for accessible and safe paths of travel, with connections to amenities. Infrastructure needs to meet AODA requirements regarding seating (benches and picnic tables), playground equipment, playground safety surfaces, and pavement surfaces/paths of travel (including tactile warning strips, handrails, and ramps).

As a matter of community health and safety, adequate shade needs to be provided in each park, either through tree canopy or a built structure. This is particularly important in playgrounds where young children and their caregivers often spend considerable time, and should be protected from prolonged sun exposure.

Priority should be given to improvements to parks based on public/user safety and accessibility as per the Canadian Standards Association's requirements (CSA), Accessibility for Ontarians with Disabilities Act (AODA) requirements. This includes but is not limited to:

- playground safety (protective fall surfaces and CSA approved equipment)
- accessible routes through parks
- seating (location and configuration)
- wayfinding and user information
- shade (built structures and planting)
- bicycle parking

The Town is in the process of making accessibility upgrades to parks as part of ongoing maintenance and upgrades.

Naturalization

Naturalization is the process of allowing natural plant growth to occur, while managing that growth typically by removing/limiting nonnative and invasive species, and planting and encouraging the growth of native species. Naturalization is an important strategy for improving ecosystem health, and in turn, building climate change resilience (both goals in the Town's Sustainable Neighbourhood Action Plan (SNAP), and Climate Change Adaptation Policy). Naturalization, for all its benefits, comes with two main challenges. First, some residents interpret naturalized landscapes as messy and unkempt, leading them to complain and lobby the Town to remove it. Second, contrary to appearances, in the early stages of plant growth, naturalized spaces can require more maintenance and specialized knowledge than mowed lawns, increasing demand on already stretched staff resources. However, over time naturalized spaces will require less maintenance and resources than mowed fields.

Municipalities are often caught in the middle as they attempt to moderate between residents who complain about naturalization in parks, and/or on their neighbour's yard, and residents who want more naturalization. Indeed, the Town of Orangeville has received complaints from residents who do not support the naturalization implemented at Morrow Crescent Park. Joan Iverson Nassauer is a landscape architect in the field of ecological design, who has studied this problem extensively:

"Novel landscape designs that improve ecological quality may not be appreciated or maintained if recognizable landscape language that communicates human intention is not part of the landscape. Similarly, ecologically valuable remnant landscapes may not be protected or maintained if the human intention to care for the landscape is not apparent. Landscape language that communicates human intention, particularly intention to care for the landscape, offers a powerful vocabulary for design to improve ecological quality. Ecological function is not readily recognizable to those who are not educated to look for it. Furthermore, the appearance of many indigenous ecosystems and wildlife habitats violates cultural norms for the neat appearance of landscapes."²

A key direction from that paper that could support the Town's efforts in naturalization is to increase the intentionality of naturalized spaces so that it is obvious the Town is caring for and grooming them – referred to as "cues to care" in her study. Some of those 'cues' or grooming practices are:

- mowing: consider a mowed strip around the border
- bold patterns/clean lines: while naturalized areas will naturally drift and change over time, the initial plantings

² Nassauer, J. I. 1995. Messy ecosystems, orderly frames. Landscape Journal. 14(2): pp. 161-170.

should be laid out and confined to clear patterns or lines. This will help slowly introduce the idea to residents who request neat gardens

- bird feeders and pollinator gardens:
 bird feeders and plants for pollinators
 (e.g. butterfly and bee gardens)
 communicate the intention of the
 place (a place for nature), and reinforce
 the fact that it is not abandoned or
 neglected. Also, encouraging birds
 could increase wildlife sighting and
 appreciation by residents
- borders: borders have the quick ability to make any collection of plants look neater, and can be made by fences, plantings, shrubs, or by mowing as mentioned above.

Educational signage describing the plants and/or process in the naturalized area, may also help increase community understanding and, therefore, acceptance. The Town should implement some of these practices in their naturalized areas to increase resident support and acceptance.

Potential sites for naturalization should be chosen in consultation with the community. Consultation is an opportunity to educate about naturalization, and to come up with a design plan that pleases residents. Island Court Parkette, Ryan Meadows Park and Railway Parkette are potential suitable sites for naturalization, as they include large grass areas that are not likely used for sports or recreation. A naturalized garden, border, or section could be added to almost any park if the resources are available. Erindale Park, Bennett Drive Park and Kin Family Park, for example, could accommodate naturalized borders or gardens.

Tree Canopy

The Town is taking action to increase the tree canopy to 40% by 2040, (from a current estimated 30%), as outlined in the recently adopted Municipal Tree Canopy Policy. The policy identifies seven key directions for achieving the goal: inventory of trees, plantings, types of plantings, maintenance, open space/conservation areas, planning and development, and education.³ During consultations, comments were received requesting the Town to protect mature trees, and not remove them for park redesigns/ upgrades (e.g. one comment referred to the loss of trees during the construction of Every Kids Park). This policy, along with the also recently adopted Sustainable Neighbourhood Action Plan (SNAP, 2019), which includes direction to maintain existing open space, park and street trees, indicates the Town is taking actions to protect trees and increase their numbers.

³ https://www.orangeville.ca/news/2020/02/12/ council-highlights-february-10-2020

Native Edible Plants and Fruit Trees

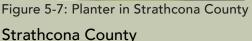
The Orangeville SNAP also contained a recommendation to include native edible plants and fruit trees in Town landscaping, for the role they play in improved ecological function, habitat for pollinators, food security and building community. Given the long-term commitment required for growing fruit trees, policy and formal agreements are usually required before planting. Edible plant gardens on the other hand could be piloted for one growing season without the requirement for a long-term commitment.

Other municipalities have approached edible planting with varying degrees of municipal involvement, from providing and maintaining the plants (high municipal involvement), to allowing community groups to plant and maintain edible plants/trees on public land (low municipal involvement). One example of such a program is from Strathcona County, Alberta (see sidebar:

These arrangements are appealing in that they provide programs that would otherwise be impossible with limited municipal staffing and funding. However, a sophisticated and dedicated group of volunteers is required to make it work. Also, the amount of effort required on behalf of the volunteers is considerable, and may deter groups from taking on the responsibility.

There are grants available to support growing food in public spaces. For example, Tree Canada offered grants up to \$4,000 to





Stemming from their Urban Agriculture Strategy, the County started the Edible Plants in Public Places Pilot, that comprises planters of vegetables at different locations (Figure 5-7), free for the public to pick:

"Vegetables, such as peas, tomatoes, carrots and lettuce, herbs and edible flowers, have been planted in seven planters near the spray park entrance at Broadmoor Lake Park. Each planter is unique, with different edible plants!

Pick some leave some

Visit the planters spring, summer and fall to see how the plants are growing. The edible planters are for the you to enjoy. Bring a bag and garden scissors, and help yourself to some of what's growing. Each planter will have a plant list so you know what's growing." ¹4

It is not clear from the website how provision and care of the planters is divided, aside from mentioning that they are cared for by 'various groups'.

¹ https://www.strathcona.ca/agricultureenvironment/urban-agriculture/edibleplants/

municipalities, schools and community gardens to purchase, plant, and maintain fruit and nut trees, through their Edible Trees program. Park People also provides grants to community groups that host nature-based activities that foster environmental education, sustainability and stewardship through their TD Park People Grants.

A simple way to test municipally-provided edible gardens, is to replace some annual ornamental gardens with vegetables, in a suitable location with high foot-traffic (e.g. near recreation centres, in the downtown). Ornamental gardens require a similar amount of work as vegetable gardens, so the Town could make this switch without adjusting staffing levels, and monitor the success of pilot projects to inform longer term initiatives. If the edible gardens are replacing already existing Town-maintained ornamental gardens, this pilot can be implemented by the Town alone. A second phase of the pilot could include expanding the number and locations of gardens with the help of volunteers. Partnerships and agreements with community groups/volunteers are encouraged, and policies to support such arrangements are discussed elsewhere in the Plan.

Community Gardens

The Orangeville SNAP includes direction to "pursue partnerships for the continued development and ongoing maintenance of community gardens" (p. 60), in order to increase equitable access to, and affordability of, healthy food. The Orangeville SNAP identifies Sustainable Orangeville (a Committee of Council) as the municipal lead for community gardens, but this does not preclude the Facilities and Parks and Recreation and Events Divisions from taking an active role in providing community gardens.

Municipalities across Ontario follow a variety of models in providing community gardens, based on where they are situated (municipal lands, school, or other institutional lands), the role of community partners, and the department's capacity to provide oversight or facilitate the delivery of programs. The direction the Town wishes to take on community gardens will depend on the interest of local champions and community groups, and the capacity of the Town to provide required administration.

For example, the City of Kingston's Recreation Department allocates land for community gardens on municipal properties, including parklands. The City works with the local Community Garden Network that is responsible for its operations. The City's responsibilities include providing annual funding to address enhancements, maintenance, and providing information regarding development and maintenance. Other communities, such as the Town of Milton, engage in partnerships with local schools with onsite gardens by incorporating community gardening as part of its summer day camp programs.

Given the strong connection between growing food, well-being, and food security, food banks and public health units are obvious potential partners for community garden developments. This is already the case in Orangeville, where the garden is located at a Dufferin County social service hub, with dedicated plots for the food bank. The Town can contribute by offering municipal land (including but not limited to parkland) as space for gardens, and in discussion with possible partners (e.g. the food bank, the County, Sustainable Orangeville) define its role in, and types of support provided to, community gardens. Also, as discussed in the Programs section, programs related to food (eg. gardening, cooking, preserving, etc.) are growing in popularity, and Town-owned gardens at Alder and Tony Rose would provide easy access to food for these activities and a site to host gardening and related programs.

Outdoor Programming at Parks

As discussed in the Programs section, the Town should look for opportunities to develop new/ move existing recreation programs outdoors (for example fitness classes, sports and physical activities, drawing/sketching, etc.), providing there are suitable spaces and amenities. Currently the Town partners with CVC to run camps at Island Lake in the summer, where there is ample space, washrooms and shade structures available to support campers and staff.

Parks for programs should have the following amenities at minimum:

- parking for pick-up and drop-off
- washrooms and a water fountain
- shade (either by mature trees, or a structure)
- seating

Existing parks that meet these criteria include (Table 5-4):

- Rotary/Idyllwilde, Fendley, Lions and Island Lake (continuing partnership with CVC) are suitable as-is to host outdoor programming.
- Alder Parklands and Murray's Mountain could be suitable provided participants are able to access Alder Recreation Centre and Tony Rose Sports Centre, respectively to use washrooms, and access drinking water and shade.
- Kay Cee Gardens is directly across from the Seniors Centre, and it features outdoor exercise equipment that,

according to consultations, is popular with seniors. A partnership with the Seniors Centre for programs held in Kay Cee Gardens would be feasible as long as participants have access to the Seniors Centre for washrooms, water, and shade.

For all of these parks, the amount/capacity/ quality of the amenities would need to be assessed to determine if they are adequate to support programming, and if so, what intensity of programming (e.g. full day summer camps versus a one-hour program). The Town could then decide which locations are ideal, and any required improvements to amenities to accommodate programs.

Additional options for outdoor programming that would require partnership with school boards include:

- Springbrook: has seating and parking (at school), no washroom or playground
 however there are playgrounds and washrooms at the school (Ecole Elementaire des Quatre Rivieres), and the day care (Garderie Petit Baobab).
- Princess of Wales: playground, seating, parking, no washroom, although there are washrooms at the school on the same site, Spencer Avenue Elementary School.

The Town may be able to establish an agreement with the schools to use the washrooms and drinking fountains and potentially locate programs at these sites. A consideration to note however, is that Springbrook, Princess of Wales, and Rotary Parks are all used frequently by sports organizations on evenings and weekends throughout the summer. At these locations, opportunities for programming may need to focus on weekday summer/school break activities.

Park	Parking	Washrooms	Shade	Seating	Additional Features
Rotary/ Idyllwilde Park	У	У	Structure, trees	У	Skateboard park, playground
Harvey Curry Park	у	У	Trees	У	Accessible playground Splash pad
Fendley Park	у	У	Structure	У	Splash pad, playground
Lions Park	У	У	Structure	У	Multi-sport court, exercise equipment, playground,
Kay Cee Gardens*	у	У	Trees, structure	У	Exercise equipment, playground
Alder Parklands*	У	У	Recreation centre	У	Possibility of joint indoor/ outdoor programming at Alder
Tony Rose/ Murray Mountain*	У	У	Recreation centre	У	Possibility of joint indoor/ outdoor programming at Tony Rose
Island Lake	У	У	Structure, trees	У	Nature-based programming

Table 5-4: Orangeville Outdoor Programming

*-washrooms and parking available at adjacent buildings

Pop-Up Parks

Pop-up parks are gaining in popularity, as a way to bring new activities and play equipment to residents around the community, rather than committing it to one location. Pop-up parks come in many forms, for example popup skateboard parks (Figure 5-9), adventure parks, 'loose parts' parks that feature movable items (such as tires and boxes etc.), and obstacle courses. Portable parks add interest and excitement to parks, and can spawn organized activities and events, such as mobile skateboard workshops. With the ability to move the equipment to different locations, it can be made easily accessible to everyone in the community, including neighbourhoods that feel disconnected from the rest of the Town.

The Calgary mobile adventure playground (Figure 5-8) consisted of old bathtubs, tires, boxes, tubes and more. A 2016 pilot project by the City of Calgary, it was made possible through a donation of \$160,000 from the Lawson Foundation. Most of the equipment was donated or acquired fairly inexpensively, but there is a cost in moving it around the city, and staffing the site for safety reasons. The pilot had many visitors, and lasted one summer, with rotating visits to 5 different parks.



Figure 5-8: Calgary Mobile Adventure Playground




Figure 5-9: Kitchener Pop-up Skate Park

- Considerations that are applicable to all, or multiple (depending on suitability) parks include accessibility, naturalization, tree canopy coverage, native edible plants and trees, community gardens, outdoor programming at parks, and pop-up park equipment.
- Parks need to be upgraded over time to address accessibility and AODA requirements regarding: safe and accessible paths of travel through parks, with connections to amenities, seating, playground equipment and safety surface, pavement surface/path of travel, and adequate shade.
- Naturalization is an important strategy for improving ecosystem health, and in turn, building climate change resilience. Some residents interpret naturalized landscapes as messy and unkempt. Establishing naturalized spaces can require more staff resources in the early stages, however, over time they require less maintenance and resources than mowed fields.
- Summary
- The Town is taking action to increase the tree canopy to 40% by 2040, (from a current estimated 30%), as outlined in the recently adopted Municipal Tree Canopy Policy. During consultations, comments were received requesting the Town to protect mature trees, and not remove them for park redesigns/upgrades.
- Providing and/or supporting edible plantings and community gardens helps improve food security and community wellbeing, and is in-line with directions from the Orangeville SNAP. Potential partners for these projects include the food bank, County Public Health, School Boards, and other community groups.
- It is recommended in the Programs section to move programs outdoors when possible. In order to host programs, a park should have at minimum, adequate parking, shade, water source, washrooms, and seating.
- Pop-up parks are gaining in popularity, as a way to bring new activities and play equipment to residents around the community, rather than committing it to one location. Pop-up park equipment can also enable outdoor programming initiatives.

Figure 5-10: General Park Considerations Summary and Recommendations

-	Meet minimum AODA accessibility standards for all new Town parks and major park renovations.
-	Develop a strategy and begin to implement improvements to existing parks to achieve AODA compliance by the end of the term of this Plan (2030).
_	Implement naturalization grooming practices in parks and open space areas.
_	Select new sites, and implement naturalization. Site selection and design should be done in consultation with parks maintenance staff and the community.
_	Protect mature trees when possible when upgrading and maintaining existing parks
_	Continue to work towards Municipal Tree Canopy target of 40%.
_	Pilot edible gardens by replacing already existing Town-owned and maintained annual ornamental gardens with vegetable gardens.
_	Support the planting of fruit and nut trees on municipal land by community groups.
-	Investigate the suitability of developing community gardens at Alder and Tony Rose to facilitate food-related programs.
-	Work with Sustainable Orangeville, the Orangeville Food Bank, and Dufferin County to expand community gardens in Orangeville.
_	Work with programming staff to assess the suitability of parks for hosting outdoor programs.
-	If it is determined to be necessary, improve and/or expand park amenities required to support outdoor programming.
-	Consider the potential to establish agreements with relevant school boards for access to indoor amenities to support programs at adjacent park sites.

- Introduce mobile play equipment at parks and other locations.

5.4 Specific Park Considerations

Rebecca Hills Park

Rebecca Hills Park (Figure 5-11) is located in the Rolling Hills neighbourhood, which is separated from the rest of the Town by both Highway 10 and Highway 9. It is a neighbourhood of approximately 700 – 1,000 people, served primarily by this park. The park includes a playground, a half-court paved surface with one basketball net, benches, trees, and an open field.

The residents of Rolling Hills are very engaged and participated extensively in consultations for this Plan. Residents generally need to drive to access other parks in the Town, and the distance to these and major streets bounding the neighbourhood precludes their children from walking or cycling to other parks. Given their reliance on Rebecca Hills Park, therefore, the Town should consider expanding and improving its amenities to better serve the local population. Some examples of potential additions include:

- full-sized multi-sport court that is convertible to a (volunteer-supported) outdoor rink in winter
- additional playground structures, particularly for preschool ages
- soccer goal posts for the field for pick up play
- a trail
- bike skills area (e.g. pump track)
- a mini splash pad

The potential additions listed above are based on residents' suggestions, and considering the need for these park features throughout the Town, it is not unreasonable to introduce additional facilities here. However, whether or not Rebecca Hills Park is the ideal location for a third splash pad or second bike skills area will require further assessment and consultation. As with all park plans, redesigning Rebecca Hills should include consultation with the residents of the neighbourhood.





Figure 5-11: Backstop and basketball net at Rebecca Hills Park

Myr Morrow Park

Myr Morrow Park is located in the southeast area of Orangeville. It is bounded on all sides by houses, and is accessible through footpaths in between houses on the north and south ends. The park has a large open field, a playground, and a full sized basketball court with two nets. However, this court is in very poor shape (see Figure 5-12). During consultations, Orangeville Hawks Basketball indicated interest in collaborating with the Town to improve the court, so that they may use it for some of their practices. Upgrading the court so that it could be used for programming is also supportive of the recommendation in the Programs section to move programs outdoors where possible. In addition to re-paving the surface, supporting amenities could include seating, a shade structure, and drinking fountain. It is important to note, however, that there is no parking at Myr Morrow, and it is located on a quiet residential street, so any programming would have to be sensitive and suitable to the context. For example, the court could host some practices particularly for older children where parents drop-off and pick-up, rather than park and stay for the duration of the program. As usual, upgrades to this park should be planned in consultation with the community, as well as interested sports groups such as Orangeville Hawks.



Figure 5-12: Basketball court at Myr Morrow Park

Rotary and Idyllwilde Park

Rotary and Idyllwilde Parks are a focal point in the Town, and many of those consulted think changes and improvements are needed. Ideas for improvements or redesign ranged from upgrading amenities such as washrooms, spectator seating, and the pavilion; adding fields or diamonds to facilitate tournament play; or removing sport fields altogether and transforming the park to a Town hub with outdoor event space, a splash pad, and a skating trail throughout.

The facilities assessment (Section 4) recommends adding a ball diamond (as well

as additional tennis and pickle ball courts) to Rotary Park to consolidate adult play in one location, and facilitate tournaments opportunities. Figure 5-13 on the previous provides a conceptual design for how this could look. Proceeding with this direction, the Town should also consider upgrading the supporting amenities such as washrooms, spectator seating, and the pavilion. A skate trail could also be added, winding throughout Rotary Park, to further establish the park as a Town-wide and visitor attraction (illustrated in Figure 5-14).

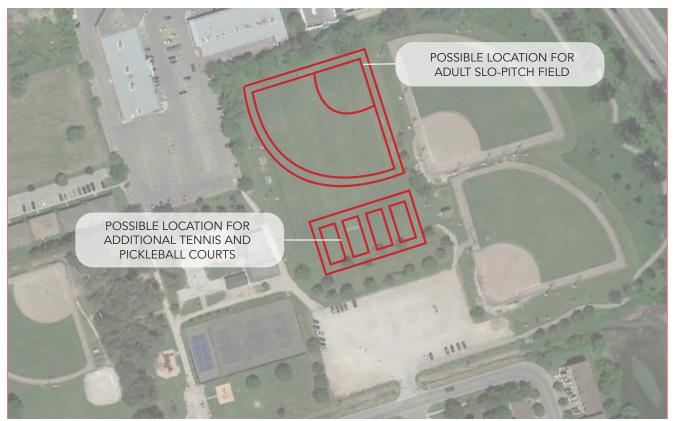


Figure 5-13: Aerial view of additional court and diamond locations at Rotary Park

LEGEND

(1 EXISTING BASEBALL DIAMONDS

PROPOSED SKATING

PAVED SKATE TRAIL ENTRANCE

6 EXISTING PARKING

(7 EXISTING SOCCER FIELD

(3 EXISTING TRAIL

5 SHELTER




Figure 5-14: Proposed skating trail in Rotary Park. Phase 1 (top) and Phase 2 (bottom).

Lions Club Sports Park

The Lions Club Sports Park has a playground, three soccer fields (2 minor and 1 major), and a multi-sport court that converts to a skating rink in winter. Consultations indicated a desire for improved and expanded playground equipment including preschool structures, and baby swings (Figure 5-15).

The facilities assessment (Section 4) found that the Town is well supplied with soccer fields, and has more than enough fields to accommodate use to the end of the term of this Plan – assuming access to school fields remains the same. The existing fields at Lions Park are not used to capacity, particularly the two minor fields, which were used only twice in a typical week in summer 2019. This suggests that Lions could be a potential location for one of the park features requested in community consultations, even if it requires the removal of one minor field. A potential limitation to the suitable uses of this park is that it is surrounded on all sides by residential backyards, so uses should be sensitive to excessive noise and lights in the evening.

Given these considerations, Lions Park could be an ideal location for a community garden, edible garden, edible orchard, and/ or naturalization, as these are not particularly noisy or disruptive uses at night. Actual field use of all soccer fields should be monitored to determine facility requirements including longterm projections. This will identify potential opportunities to intensify use on fewer fields, which would allow existing fields to be repurposed to provide other amenities. Another option that did not come up in consultations but is in keeping with broader trends, would be to supplement the existing playground with a challenge course. These facilities cater to a wider range of ages than typical playground equipment, including teenagers and adults, and can support small scale events like family challenges, as is done at Legacy Park in Lethbridge, Alberta:

"Taking a slightly different approach, Lethbridge opened the first challenge course in Canada at Legacy Park. The outdoor obstacle course is meant to engage the whole family in competitive fun and features a professional-grade timing system and a scoreboard so that people can see how they stack up against their neighbours."⁴

A challenge course at Lions Park would attract residents from all around Town (and likely some from outside of Town), and with parking and washrooms already available at Lions, it should be able to accommodate higher usage brought by the obstacle park.



Figure 5-15: Minor soccer fields (top) and play structure (fenced off due to COVID-19, bottom) at Lions Club Sports Park

Tony Rose Precinct

The Facilities section recommends options for repurposing the Tony Rose facility and surrounding lands (Figure 5-16; Murray's Mountain, Princess Elizabeth Public School and Orangeville District Secondary School, in partnership with the school board), as a Town lacrosse and recreation hub.

Redevelopment of Tony Rose will depend on changes made at Alder, and the results of a feasibility study of the various options for Tony Rose. It is possible that in the medium term, an artificial turf could be added to the Tony Rose Precinct, that could be open or domed. Figure 5-17 show various possibilities for the location of future fields.

A number of potential lacrosse fields are shown in Figure 5-17, and the Town could decide to dome fields 5, 3, or 2 (these options are discussed further in Section 4 Facilities). The addition of the field along McCarthy Street would result in the loss of the outdoor skating rink, though it would be 'replaced' by the proposed skating trail at Rotary Park, so there would be no change in the Town's inventory of outdoor rinks.

Any of these options would likely occur in the medium or long term, once decisions are solidified for Alder, and feasibility studies for proposed changes to Tony Rose are completed (see recommendations in the Facilities section). In the short term, the Tony Rose site would be ideal to pilot an Town-provided and operated edible garden and/or additional community garden site, as many residents already visit the location to attend programs at Tony Rose.



Figure 5-16: Existing Aerial View of Tony Rose Precinct

*Photograph from Google Earth Pro



(7 LACROSSE FIELD

TONY ROSE

MEMORIAL

SPORTS CENTRE

4 EXISTING PARKING

10 MURRAY'S MOUNTAIN PARK

Figure 5-17: Proposed Tony Rose Precinct

Alexandra Park

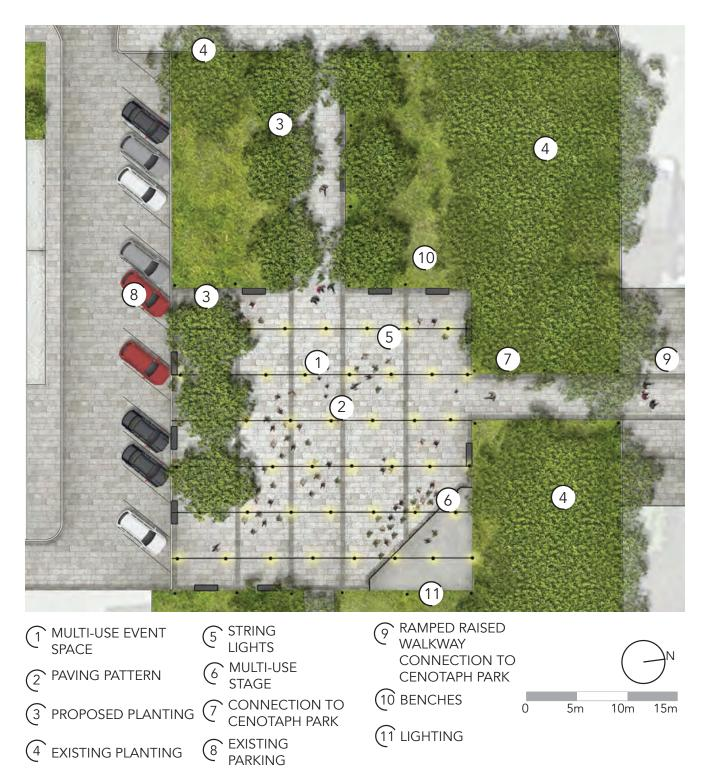
Alexandra Park is located downtown directly behind Town Hall on 2nd Street. The park has a Cenotaph, Veterans Memorial, mature trees, a gazebo, and is often used to host events, such as the Blues and Jazz Festival. However, it is not ideally suited for this purpose due to:

- soil compaction and subsequent grass death due to heavy foot traffic
- limited space/capacity for events
- some residents expressed concern that holding these large events around the war memorial is disrespectful. Staff also need to erect pylons and barricades around the cenotaph during events, creating additional work and further reducing the usable space of the park

There was a strong consensus among staff during consultations that an outdoor event venue in downtown is needed. On the other hand, just under half of respondents (45%) to the telephone survey do not think the Town needs an additional outdoor event space, with 41% responding 'yes' a new space is needed, and14% responded 'unsure'. Support for a new outdoor event space was higher in the online survey, with 48% responding 'yes', 28% responding 'no', and 24% responding 'unsure'. The program section discusses Town events, and the possibilities for attracting out of Town visitors. A park specifically designed for this type of event would play a vital role in the success of visitor-oriented events.

A concept for a new Downtown Event precinct, which includes Alexandra Park, is presented

in the New Parks section. In this concept, the Cenotaph, Veteran's Memorial and other interpretive and memorial elements would be relocated to a new park adjacent to Alexandra Park, on the north side of First Ave. This new Cenotaph Park (discussed below in the New Parks sections) would be a purpose built space designed for ceremony and reflection. Relocating the Cenotaph would free space for large gatherings and special events in a re-designed Alexandra Park (Figures 5-18 and 5-19). However, recommended changes to Alexandra Park would be contingent on relocating the Cenotaph to the new purposebuilt park space across the street.



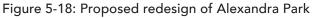




Figure 5-19: Conceptual view of Alexandra Park as an event space

Summary	 Residents in the Rolling Hills neighbourhood need to drive to access other parks in the Town, and the distance to these and major streets bounding the neighbourhood precludes their children from walking or cycling to other parks. Given their reliance on Rebecca Hills Park, therefore, the Town should consider expanding and improving its amenities to better serve the local population.
	 The basketball court at Myr Morrow Park is in disrepair, and community consultations indicated interest in upgrading the court to facilitate use by residents and Orangeville Hawks Basketball.
	 To support tournament use at Rotary and Idyllwilde Parks, the Town should consider upgrading the supporting amenities such as washrooms, spectator seating, and the pavilion. A skate trail could also be added, winding throughout Rotary Park, to further establish the park as a Town- wide and visitor attraction.
	 Residents requested expanded playground equipment at Lions Park. The Facilities section indicated that the Town is well supplied with soccer fields, and that the fields at Lion's are underused.
S	 Given these considerations, Lions Park could be an ideal location for additional features such as a community garden, edible garden, edible orchard, naturalization, and obstacle course.
	 As discussed in section 4 Facilities, a domed artificial turf may be developed on the Tony Rose site. In the short term.
	 This location would be ideal to pilot a Town-provided and operated edible garden and/ or additional community garden site, as many residents already visit the location to attend programs at Tony Rose.
	 Alexandra Park is often used to host events, however, it is not ideally suited for this purpose due to the presence of the Cenotaph, limited capacity, and grass. Redevelopment of Alexandra Park as part of a larger Event Precinct, would protect the Cenotaph, and make the park suitable for hosting events.
	- In consultation with neighbourhood residents, redesign and upgrade Rebecca Hills Park.
	 In consultation with neighbourhood residents, and Orangeville Hawks Basketball, upgrade the basketball court and associated amenities at Myr Morrow Park.
ions	 Upgrade the washrooms, pavilion, and spectator seating to support tournament play at Rotary/ Idyllwilde.
endations	 Undertake a full design process, including community consultation, to assess feasibility of a skate trail throughout Rotary park.
Recomm	 Undertake a full design process, including community consultation, to assess the suitability of adding new features to Lions Park.
Rec	 Implement a Town-provided and operated edible garden pilot project and/or additional community garden plots on the Tony Rose site.
	 Develop a plan and transform Alexandra Park into a civic space for hosting gatherings and special events, as part of the Downtown Event Precinct.

Figure 5-20: Park Specific Considerations Summary and Recommendations

5.5 New Parks Assessment

Downtown Event Precinct

Figures 5-21, 22, 23, and 24 show concept designs of an event precinct in the downtown. It has three main sites (Multi-use Parking/Event Space/Farmers' Market, Alexandra Park, and Cenotaph Park), all of which are connected by special paving to delineate the event precinct area. Each site can be used alone or, for larger events, Broadway and 2nd Street can be closed to create a single contiguous space. Together, they work on a gradient from busier, louder uses (at the Event Space), to quiet, restful uses (at the new Cenotaph Park), with Alexandra Park being a transition space connecting the two. This design is a suggested concept only, and further assessment and community consultation should be undertaken to plan the event precinct and its components. Figure 5-21 shows the space during a farmers market, 5-22 shows the layout from above during a farmers market, 5-23 shows the space being used for parking, and 5-24 shows the entire proposed Event Precinct. The east end of the event precinct between Town Hall and the Festival/Parking space introduces an enhanced downtown streetscape for the length of the commercial core north of this area



Figure 5-21: Conceptual view of multi-use parking and event space

Multi-Use Parking and Event Space

As discussed previously, there is currently a lack of flexible space for hosting special events and festivals in the Town (concerts, farmers markets, celebrations, etc.). The existing municipal parking lot on the south side of Broadway (0.35 ha, 120 spaces) is the ideal site for an event space due to its central downtown location across from Town Hall. In addition, its location allows it to form part of the larger Downtown Event Precinct concept, including the proposed Cenotaph Park, and changes to Alexandra Park. The design for the Event Space would leave the southern half of the site open to be developed into a mixed-use development (at grade retail/office with residential above) to help subsidize development of the Event Space. Development on the southern portion of the site would ideally include underground parking to accommodate the increased use of the site. The north half of the site would be developed into an Event Space including specialty paving to provide a plaza aesthetic, and integrated power and lighting to allow for a wide range of activities and events. The space is designed to accommodate a range of events in terms of size, type and frequency





Figure 5-22: Event Space - Farmers Market

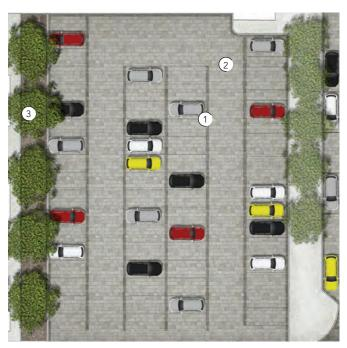


Figure 5-23: Event Space - used for parking outside of event times

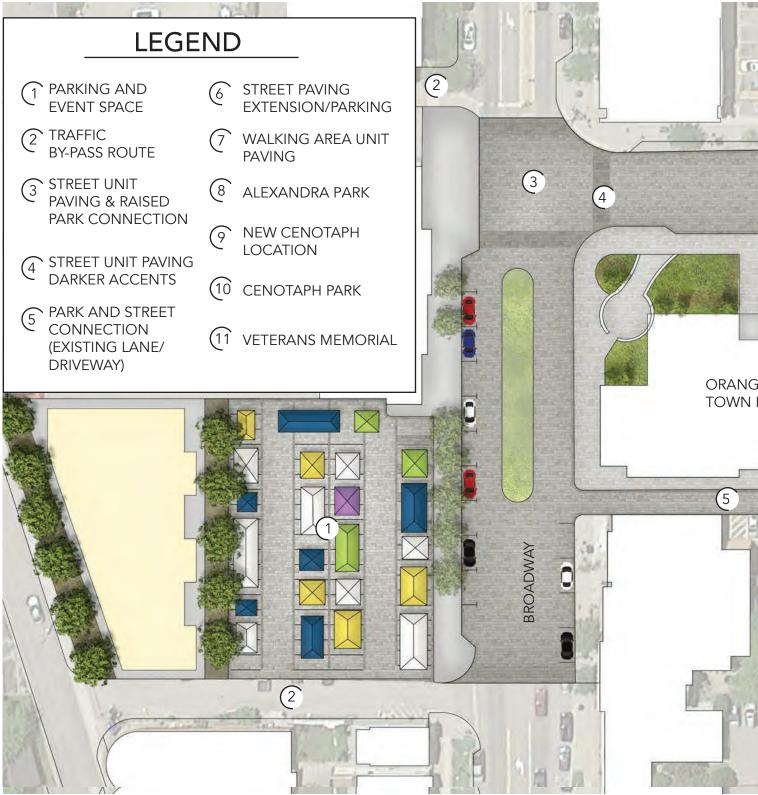


Figure 5-24: Downtown Event Precinct



as well as providing a site for a weekly farmers market. When not hosting events, the space would continue to be used for parking (approximately 60 stalls). The plan for the space should include signage and road improvements to provide vehicle diversion around Broadway during larger events requiring road closure.

Cenotaph Park

The Town owns an underdeveloped parcel of land (approximately 0.1 ha) on the north side of Alexandra Park, on First Avenue. This parcel could be developed as a dedicated space for visitors to pay their respects to veterans and fallen soldiers, with the relocation of the Cenotaph, Veterans' Memorial and other artifacts and interpretive features (Figures 5-25 and 5-26). The park design should be developed in consultation with the community and veterans' groups. The Cenotaph Park will provide a connection to Alexandra Park and form part of a larger precinct plan for the area, with the Cenotaph Park acting as a guiet, contemplative space. As part of the greater precinct plan, the park would be an integrated piece of the area, using similar style and materials.





Figure 5-25: Conceptual view of new Cenotaph Park

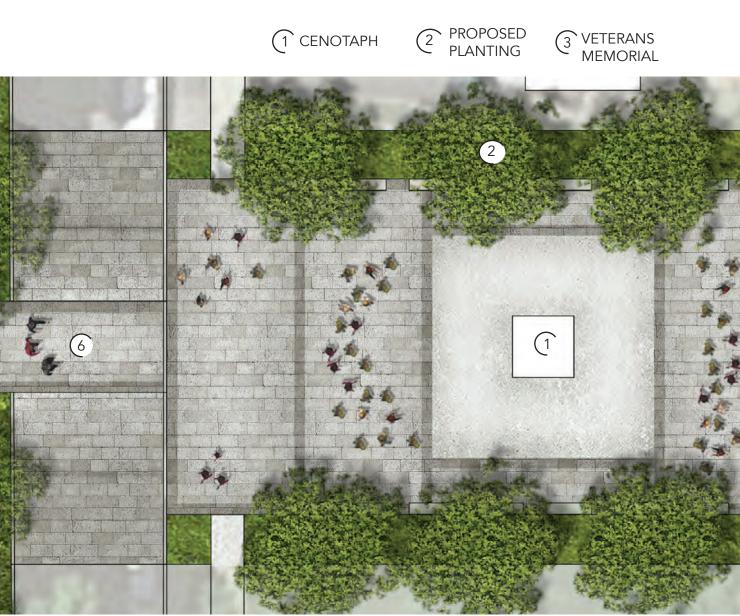





Figure 5-26: Cenotaph Park concept plan (top) and elevation (bottom)



Downtown Streetscape

Given the lack of space for new parks in Town, enhancements to the downtown streetscape can be made such that the public realm acts like a park, or public space. This can be achieved along Broadway by adding enhanced planting, seating, lighting, and other gathering spaces. In addition, the medians along Broadway can be designed to address some challenges identified in the previous Downtown Destination Assessment by Roger Brooks, and at the same time add to the public realm by:

- Removing existing trees in the east and west medians, to improve sightlines across Broadway and visibility of businesses, and addressing tree health issues due to limited soil availability for mature trees
- Introducing additional perennial planting of greater variety for seasonal interest
- Improving pedestrian safety, comfort and space on the medians

Figures 5-27, 28 and 29 illustrate these proposed changes. For additional plans and elevations pertaining to recommended improvements to the Broadway medians, please refer to Appendix E.





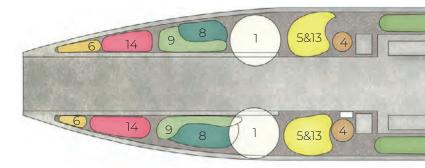




Figure 5-29: Elevation of Existing Median Planting



Figure 5-28: Elevation of Proposed Median Planting

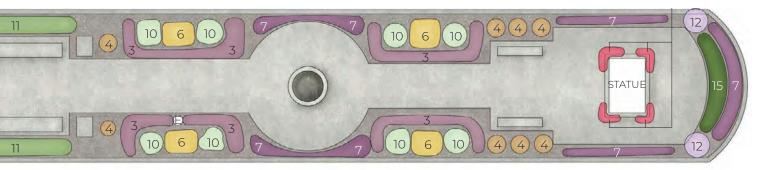


Figure 5-27: Proposed Median Planting Plan

Stormwater Management Ponds (SWM Ponds)

Many municipalities combine SWM ponds with parkland. For example, Lake Aquitaine in Mississauga is a very large pond integrated into a park and trail system. It has a dock for fishing (Figure 5-30), and a playground, splash pad and community centre on its banks:

"This multi-use trail runs south from Derry Road through the scenic Lake Aquitaine Park, an active recreational area that was developed around a storm water management lake. Pedestrian walkways fan from the trail through the neighbourhoods, connecting schools and recreational facilities"⁵

Lake Aquitaine is one example of integrating a very large SWM pond with parkland. However, the majority of SWM pond parks in Ontario, particularly in newer developments, are much smaller and feature a naturalized buffer around the pond, a walking trail, and possibly seating. These examples are more in line with possibilities in Orangeville, since most of the land around existing ponds is already developed.

For new developments, the Town should clarify, by way of a new community benefits and/or SWM pond policy (discussed further in the policy section) if stormwater ponds can be packaged and accepted as a park in development applications.



Figure 5-30: Fishing at Lake Aquitaine

An inventory and assessment of stormwater ponds in Orangeville is beyond the scope of the Master Plan. However, an opportunity to explore the possibility of further developing a park around two stormwater ponds exists in the Spencer-Sandringham area. This area was noted in consultations as being in need of a park, and the map in Figure 5-6 demonstrates that portions of the neighbourhood are beyond a 400-metre walk to a park.

The area has no undeveloped land to build a new park, but it does have two stormwater management ponds. The pond on Sandringham Circle is a naturalized area with mature trees, and a steep slope to the pond. There is already has a trail around it, but because of the grade it may be difficult

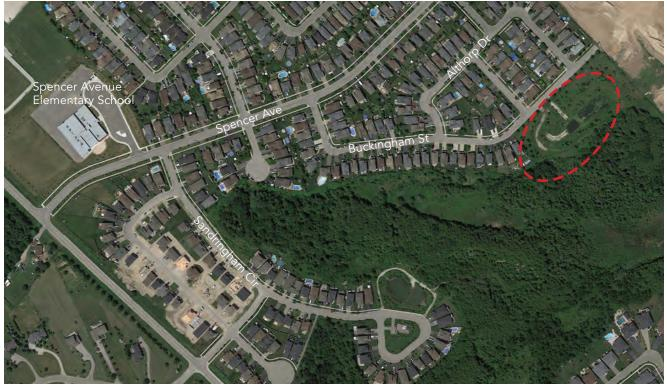


Figure 5-31: Buckingham Street stormwater management pond

to expand the area to include a playground space.

The pond on Buckingham street is within a very large naturalized area that is fenced from Althorp Drive to Northampton Street, with no public access (Figure 5-31). Due to restricted access and mature plant growth that reduces visibility, it is not clear if any part of that area would be suitable to develop for a playground. If development at either SWM pond is possible, they could serve the Spencer-Sandringham area residents who are currently outside a 400 m walk to a park. A feasibility assessment would need to be done to determine if either of these ponds is a safe, suitable location, and if enough space is available, to develop them further into a park that includes a playground at minimum.

Off-Leash Dog Park #2

There is a growing expectation in municipalities by both dog owners and non-dog owners that leash free areas be provided to allow safe areas for people to run their dogs without conflict with other park uses. This was reflected in the consultations for this Plan, as many suggested the need for a second off-leash dog park. The location of a second off-leash dog park should be determined in consultation with the community. Key features to consider in the development of off-leash areas include:

- Proper surfacing with sub drainage to balance maintenance requirements with user experience
- Double gated entry
- Adequate fence height
- Small dog area
- Dog drinking fountain
- Seating
- Shade

Considering both the tendency for residents to reject off-leash areas near their homes, and

the limited land availability in Orangeville, the Town could consider partnerships with public or private landholders for a second location. For example, Orangeville Hydro has a large field that does not appear to be used and is not adjacent to residences (Figure 32). Depending on Hydro's plans/use of that land, they may be willing to partner with the Town to allow an off-leash park on this parcel. A second option could be the large open space at Princess of Wales Park, beside the ball diamond (Figure 33 on the following page). The area is large enough for dogs to run, is not currently used by any sports teams, and is located in the opposite end of Town from the existing dog park, making it more accessible to residents in this area. There are some homes on Alder Street that back on to the parcel, but there is sufficient space that the dog park would not need to be immediately adjacent to their properties.



Figure 5-32: Orangeville Hydro Open Field for Potential Off-Leash Dog Park

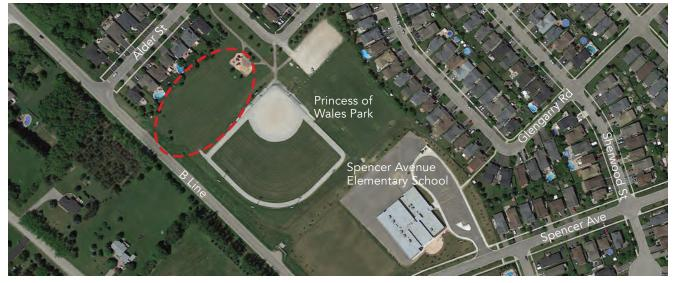


Figure 5-33: Potential Off-Leash Dog Park Area at Princess of Wales Park

Humberlands Park

The Humberlands are a Town-owned parcel of undeveloped land in the northwest portion of Town, on the border of the Township of Amaranth. On the Amaranth side of the border, the land is zoned for estate lots. On the Orangeville side, it is zoned for housing and employment. However, with uneven terrain and a ravine running through the parcel, it poses some challenges for development. The terrain also makes it unsuitable for certain purposes discussed in the facilities section, such as sport tournament facilities. Once developed, this area of Town will require a park, as residents will be outside of a 400 m radius (5-minute walk) to nearby parks. It makes sense, therefore, to set aside a portion of the Humberlands, following the path of the ravine on both sides, for a naturalized linear park with walking trails, benches, signage and a playground (if possible). Ideally the park and trails within it would extend from Hansen

Boulevard and County Road 16 in the south, to Ridgewoods Park in the North, with a connection to Kin Family Park/Credit Meadows Elementary School to the east.

In addition to serving the surrounding community as a neighbourhood park, the Humberlands Park would be an asset to the Town's park supply by adding a second large naturalized park. The only other large naturalized park, Dragon Fly Park, is at the opposite end of Town, so the location of Humberlands is well suited to making natural spaces more accessible to residents in different parts of Town. Adding another naturalized, linear park, that connects to different parks and destinations is supported by directions in the Dufferin County Official Plan, and SNAP, which both recommend creating connections and protecting natural environments.

DESIGN GUIDELINES FOR OFF LEASH AREAS

FENCING AND ENTRANCES



Not all off-leash areas (OLA) need to be fenced. However, for leash-free areas in more urban or high activity parks, fencing should be considered.

- Use high quality latches that can withstand repeated use with minimal maintenance. Latches should also be quiet (especially around residential areas)
- Use a double gated system at all entrances and exits
- ✤ Use 1.5 metre (5') high steel fencing
- Provide a concrete pad at all entry/exit points

AMENITIES



A wide number of amenities should be considered in off-leash areas to improve accessibility and the experience for both dogs and their owners.

- Install dog agility equipment
- 🏖 Accommodate a Small/Shy Dog Area
- Provide an accessible pathway to and within the off-leash area
- Provide recycling, garbage and green bins outside main entry/exits
- Provide accessible seating away from entrances and exits
- Provide by-law signage within OLA and prior to entry

LIGHTING



Lighting increases safety and extends the hours when OLAs can be used in the winter. Lighting should address issues regarding access, safety, environmental impacts, and community concerns.

- Provide user activated lights at entrance(s) to allow lights to turn off when not in use
- Use solar lighting if no electrical service exists
- Provide lighting along paved pathway within OLA
- Ensure lighting does not impact adjacent residences or encourage noise or illicit activities after hours

Off-leash areas have their own unique design and maintenance considerations to ensure a safe, attractive and practical space for dogs and dog owners. While each space is unique and must be assessed for its own merits in regards to its ability to successfully host an off-leash area, the following recommendations are based on best practices employed throughout the world.

SURFACING AND DRAINAGE



Appropriate selection of surfacing is critical from a number of perspectives including maintenance, drainage, health, dog and human comfort, accessibility, safety and cost. Ideally an off-leash area will use more than one surface and will be selected based on site characteristics.

- Provide a minimum of 2% slope to ensure positive drainage and avoid pooling (mud)
- Use multiple surface types, select type based on level of use and budget
- Use durable fescue mix where level of use permits
- Use wood chips or engineered wood fibre in well drained, sunny locations
- Avoid gravel or crushed granite surfaces except in poorly drained locations or small, high intensity use areas

WATER



Water should be provided for: drinking (both dogs and humans); play for dogs; and irrigation (surface dependent). All the water recommendations are dependent on having access to water service and require the installation of gravel/concrete pad at the water source to prevent puddling and erosion.

- Provide an accessible multi-tier drinking fountain
- Install spray feature for cooling and play
- Install irrigation if using crushed granite surfacing to rinse urine and reduce dust

SHADE



Shade is important for both dogs and humans by way of trees and/ or shade structures with special consideration required for longterm tree health:

- Provide a minimum 20% shade coverage within off-leash area
- Protect trees within off-leash area (fencing) to prevent dogs from accessing tree
- Install a shade structure (open on all sides) if tree planting is not possible

 A proposed concept design of an Event Precinct in the downtown has three main sites (Multiuse Parking/Event Space/Farmers' Market, Alexandra Park, and Cenotaph Park), all of which are connected by special paving to delineate the event precinct area. Each site can be used alone or, for larger events, Broadway and 2nd Street can be closed to create a single contiguous space.

 The parcel of land (approximately 0.1 ha) on the north side of Alexandra Park, on First Avenue, is proposed as a quiet, contemplative Cenotaph Park to house the cenotaph, Veterans' Memorial and other artifacts and interpretive features.

The existing municipal parking lot on the south side of Broadway (0.35 ha, 120 spaces) is the ideal site for an event space due to its central downtown location. The design for the Event Space would leave the southern half of the site open to be developed into a mixeduse development (at grade retail/office with residential above). The space is designed to accommodate a range of events in terms of size, type and frequency as well as providing a site for a weekly farmers market. When not hosting events, the space would continue to be used for parking (approximately 60 stalls).

- Given the lack of space for new parks in Town, enhancements to the downtown streetscape and medians can be made such that the public realm acts like a park, or public space.

 Many municipalities combine SWM ponds with parkland. The possibility of further developing a park around a stormwater pond in the Spencer/Sandringham area, could be explored to address the gap in park provision for that neighbourhood.

- There is a growing expectation in municipalities by both dog owners and non-dog owners that leash free areas be provided to allow safe areas for people to run their dogs without conflict with other park uses. Considering both the tendency for residents to reject off-leash areas near their homes, and the limited land availability in Orangeville, the Town could consider partnerships with public or private landholders for a second location.

 The Humberlands are a Town-owned parcel of undeveloped land in the northwest portion of Town, on the border of the Township of Amaranth. The site is ideal for the development of a naturalized linear park along the ravine with walking trails, benches, signage and a playground, that connects the surrounding neighbourhoods.

Figure 5-34: New Parks Summary and Recommendations

_	Create a new Cenotaph Park on First Avenue, with the Cenotaph, Veterans' Memorial, and other artifacts and interpretive features transferred from Alexandra Park.	
_	Create a Multi-purpose Event Space on the north half of the municipal parking lot on Broadway, across from Town Hall. The space should have specialty paving that integrates it with the greater precinct plan, and suitable lighting and power connections to host a variety of events. When not hosting events, the space can be used for parking.	
-	Develop the south half of the Multi-purpose Event Space site as a mixed-use building with underground parking.	
_	Undertake a design process and develop the downtown streetscape, public realm and Broadway median enhancements.	
_	Explore the possibility of developing one of the stormwater management ponds in the Spencer Ave. and Sandringham Circle area as a park with playground and other suitable amenities.	
-	Undertake a comprehensive study and community consultation to determine the need for, and location of, a second off-leash dog park.	
-	Consider partnering with public and/or private land holders in industrial areas, who may have land available for an off-leash dog park.	
-	Consider incorporating dog off leash areas in new park developments or revitalization of existing parks, including both fenced and time-limited off-leash areas	
_	Plan for a naturalized park in the Humberlands that extends from Hansen Boulevard and County Road 16 in the south, to Ridgewoods Park in the North, with a connection to Kin Family Park/ Credit Meadows Elementary School to the east. The park should include a buffer on both sides of the ravine, trails, benches, signage and a playground at minimum.	
		-

5.6 Park Development, Improvements and Maintenance

Concerns about maintenance of parks, facilities and trails were prominent in consultations. Sports groups described soccer fields and baseball diamonds that needed considerable improvements and increased maintenance to facilitate use for games, and the UGDSB requested increased winter trail maintenance to enable their efforts for encouraging active transportation to school. Achieving higher levels of maintenance standards will require expanded staffing and partnerships, as discussed below.

Staffing

As discussed previously, detailed analysis of trail needs was completed in the 2019 Cycling and Trails Master Plan, and the Town will take direction related to trails from that Plan. However, considering the frequency of comments received requesting more trail connections, and the need for clear trails to support other initiatives (e.g. walk to school programs) and recommendations surrounding active transportation (SNAP, Cycling and Trails Master Plan), priority trails should be identified for clearing, and staffing requirements addressed. Likewise, increased maintenance of selected Town and school board-owned sport facilities should be accounted for in staffing levels. Town maintenance of school boardowned facilities will require a formal agreement and partnership between the two, which is discussed further below, as well as in section 6 Service Delivery.

The parks maintenance crew consists of one supervisor and three staff (one lead hand, one horticulturalist, one general labourer), plus additional student hires for the summer months to assist with grass cutting. Staff agreed that in order to improve maintenance of parks, fields and trails, at least one or two more staff is required. Staff also noted that the previous model of having maintenance staff work outdoors for 9 months (April to December) and inside for 3 months (January to March) allowed more time for them to complete park maintenance.

Staff suggested that a new 'parks complaint form' would help improve Town responsiveness

and maintenance levels. The current method (emailing or calling the general line listed on the parks webpage) often does not capture enough information, and they suggested that park complaints should include name, phone number, and detailed descriptions, particularly the location within the park. Staff mentioned that residents often take to social media (Facebook and Twitter particularly) to mention issues, and that it can be a very effective way to receive complaints because it is realtime – the complaint/comment is posted, and maintenance staff can see it right away rather than having to wait for someone to relay a message sent to the general mailbox.

Partnerships

This section discusses partnerships specifically related to parks. The service delivery system (Section 6) provides additional discussion on partnerships and agreements that include, but also extend beyond, parks.

The possibilities for partnerships are many, and are not limited to those discussed in the Master Plan. However, this section identifies a number of current or potential opportunities for collaboration in parks provision, such as:

- playing field improvements and maintenance
- park improvements
- community gardens/edible gardens/ fruit/nut trees
- naturalization and tree planting
- dog parks

Potential partnerships are summarized in Table 5-5.

Playing Field Improvements and Maintenance

As discussed in the facilities section, sport teams that use Town and school boardowned soccer fields and ball diamonds reported concerns about the conditions and maintenance of some of these facilities. For Town-owned facilities, maintenance falls to Parks staff, and for facilities that are schoolowned, maintenance is sometimes divided between the school and municipality. Schools fields require greater maintenance to maintain their quality due to daily use (recesses, gym class etc.). Sport clubs interviewed for this Plan mentioned that certain fields and diamonds are not currently used due to poor condition, but could be if maintenance (and safety measures) were improved. Groups also expressed willingness to participate in maintaining designated facilities, if the baseline condition was improved. All three partners in this case (Town, school board, sports clubs) would benefit from identifying priority facilities and coming to a maintenance arrangement in which responsibilities and costs for improvements and maintenance are equitably distributed, to improve the usability and quality of the facilities.

The Town, School Boards and the Sports Council (if reinstated, as discussion in Section 6) could collectively negotiate such an agreement to:

1. Identify which school fields will be required to meet needs over the

term of the Plan, and potential Town-School Board agreements for joint improvements/use/maintenance.

- 2. Specify required improvements (some of which the OHMBA have already identified).
- 3. Come to an agreement about sharing the costs of facility improvements and ongoing maintenance. A multiyear improvement plan and annual maintenance program could be developed to guide incremental investment in facilities in terms of priorities, and to maintain them once upgraded.

Park Improvements

The Orangeville Lions Club and the Rotary Club of Orangeville have been active in providing recreation opportunities in the Town for many years. In addition to supporting Rotary Park and Lions Club Sports Park, both clubs have contributed to many park development projects including the Fendley Park Splash Pad, Murray's Mountain, Tony Rose Memorial Arena, and the BMX Park at Alder Parklands (Lions). Both clubs have well established relationships with the Town, and there are ongoing discussions on a number of improvements: paving the BMX track, converting the old pool house at Lions Park to a storage area and upgrading the multipurpose court, and potential upgrades to Rotary Park. In consultations, the Clubs expressed they would like to see the Town take the lead on projects, with the clubs acting primarily as funders. Apart from service clubs, local businesses and nonprofits may also be interested in contributing to park improvements. The Town should continue to work with interested organizations to improve and expand parks, including optimizing policies and procedure to support these partnerships (discussed further in the policy section below).

Community Gardens/Edible Gardens/Fruit/Nut Trees

As discussed previously, the food bank and the County are natural partners with which the the Town could pursue the development of community gardens/edible gardens and the planting of fruit/nut trees/orchards. In addition, private partners may be interested in donating space on their land, donating funds as part of their corporate social responsibilities and/or for naming rights/advertising. Small businesses may be interested in contributing funds or helping with fundraising in return for publicity. Community groups, either existing or new ones that form for that specific purpose, are often the primary drivers that keep community gardens/orchards thriving. This is discussed in more depth below.

Naturalization and Tree Planting

The Town may wish to seek support from the County and Credit Valley Conservation Authority for naturalization and tree planting efforts, as these activities impact the whole County and CVC ecosystem. Other municipalities often also work with community groups dedicated to specific parks or environmental issues to clean up, plant trees, and restore degraded landscapes (Figure 5-36). Engaging the community in tree planting promotes environmental stewardship while also mobilizing residents to take an active role in addressing climate change.

A major benefit of partnering with established nature-based community groups, is that any naturalization/tree planting event or initiative by the Town, or supported by the Town, will be amplified through an established organization's list of contacts. The Town in turn can support their efforts with funding, marketing resources, planting supplies and more. Headwaters Nature, a chapter of Nature Ontario, is a community group that operates in the Town, and may be interested in developing a partnership with the Town in this regard.

"Headwaters Nature organizes a variety of field trips (Birds, Flowers, Amphibians, Butterflies, Animal Tracks, Woodland Walks, etc) throughout the year, including the ever-popular Spring and Christmas bird counts. The regular monthly meetings are a cornerstone activity of the club at which top-notch speakers are brought in to inform and delight all who attend. These informal and friendly meetings are open to the public, and are held at 7:30 p.m. on the last Tuesday of the month (September through November and January through April) at the Orangeville and District Senior Citizens Centre at 26 Bythia Street in Orangeville. The club produces a quarterly newsletter which contains further information and field trip reports."⁶



Figure 5-35: Nature Network in Great Lakes West

Orangeville already has a tree planting event organized by the CVC and Sustainable Orangeville that occurs annually. With the new Municipal Tree Canopy Policy, the Town may want to increase the number of tree planting events. The City of Mississauga has a similar initiative, One Million Trees, with the goal of planting one million trees over a 20year period. It is supported by a partnership between the City, Association for Canadian Educational Resources (ACER), CVC, LEAF (Local Enhancement & Appreciation of Forests), Toronto and Region Conservation Authority, and Conservation Halton. On the One Million Trees website, individuals, community groups, churches, schools, companies etc. can sign up to attend a tree planting event, or set up their own planting event (with help from One Million Trees). Even individuals who plant a tree on their property can register their tree to have it counted in the initiative's tracking. This flexible arrangement that reaches everyone in the community (including residents, schools, nonprofits, small businesses, community groups, etc.), could be successful in Orangeville.

A 2019 Canadian City Parks Report by Park People suggested that one way to engage volunteers and support community groups is by implementing a formal park program for community groups:

"While many cities offer opportunities for residents to volunteer at events like park clean-ups or tree-plantings, only 52% have a formal park program for community groups. These programs differ from eventbased volunteering by providing the opportunity for community members to self-organize and take on responsibility for a park in an ongoing way-whether through stewardship or programming. Some of these groups are adoptapark groups, while others are focused on a specific feature, like Delta's adopt-a-rain garden program. Generally, these programs allow volunteers to sign up directly online and may require volunteers to commit to a formal policy or agreement that outlines roles and responsibilities for both city and group (for example, Mississauga's Community Group Registry Program). The group may also benefit from the support of a city staff liaison or access to special grants and permit discounts. If your city runs a program like this, you can find a link to it in the City Profiles. (p56)"⁷

Such an arrangement could help the Town mobilize volunteers to be able to proceed with fruit/nut tree plantings, community gardens, and naturalization efforts at different parks throughout Town.

Dog Parks

Given the limited land-base in Orangeville, and the importance of maintaining existing park spaces for the growing population, it may be challenging to site a second dog park. However, as second dog park is needed, a possible solution is to reach out to private and institutional land holders who may be willing to lease a portion of their land for that purpose. A scan of satellite imagery of industrial/ commercial areas of Orangeville shows a number of apparently unused parcels of land that could be assessed for suitability for a dog park, and the owners approached to determine their interest in an agreement.

Community groups, such as dog owners associations can play an important role in the success of off-leash areas, as they create an avenue to communicate dog owners' needs, maintenance requests, and other relevant issues with the Town. In the City of Toronto, for example, an individual dog owners association often adopts a specific off-leash park and may help with the funding and/or management of the park. Working with an association also ensures there is adequate demand for an off-leash park, and that the potential users of the park are involved in its development. In Orangeville, The Orangeville and Area Dog Owners group has a Facebook page with 366 members. The group description reads, "This

group is for dog owners in the Orangeville area to get together and discuss issues and share dog/pet related information. While the Dog Park is one topic, this group is not just about the Dog Park!". This group should be consulted, and engaged in the provision, of a new dog park in Orangeville.

Dufferin County	 Community gardens, edible gardens, edible trees, naturalization, tree planting
Credit Valley Conservation Authority	 Naturalization, tree planting
Community/service Groups	 Community gardens, edible gardens, edible trees, naturalization, tree planting, park improvements/ maintenance
Institutions: Upper Grand District School Board, Dufferin-Peel Catholic District School Board, local churches	 Community gardens, edible gardens, edible trees, naturalization, tree planting, field maintenance
Private Sector	 Community gardens, edible gardens, edible trees, naturalization, tree planting, dog parks, park improvements
Non-profits: Food bank, park organizations	 Community gardens, edible gardens, edible trees, naturalization, tree planting, park improvements

Table 5-5: Summary of Potential Partnerships

- To achieve higher levels of maintenance standards in playing fields and ball diamonds, and increased trail clearing, additional staff resources will be required. A new park complaint process/method should be established that ensures detailed information is recorded, with a streamlined path between complaint submittal (via form, social media, email etc.) and park staff.
- There are many opportunities for partnering with community groups, agencies, sports clubs, non-profits, business, etc. for park provision, including for: playing field improvements and maintenance; park improvements; community gardens/edible gardens/fruit/nut trees; naturalization and tree planting; and dog parks.
- The Town should take the lead in pursuing partnerships, and developing formal programs and policies, in consultation with potential partners, to guide these relationships.
- Hire at least one more full-time parks maintenance staff person to support implementation of parks and trails maintenance requirements identified in the Master Plan and other related plans and policies.
- Consider new methods, including social media, for receiving park maintenance comments and complaints that will capture more detailed information, and relay the information more quickly to maintenance staff.
- Work with sports groups and relevant school boards to develop partnerships for joint improvements and maintenance of selected fields and diamonds.
- Collaborate with community groups and service clubs that wish to make contributions to park improvements, and take the lead in these initiatives.
- Approach the Orangeville Food Bank, Dufferin County and interested community groups to partner in expanding community gardens, edible gardens, fruit/nut tree cultivation, naturalization and tree planting initiatives.
- Put a call out to businesses, institutions, and non-profits in Orangeville interested in partnering in/contributing to community gardens, edible gardens, and fruit/nut trees.
- Approach the CVC, Dufferin County and community groups to partner in naturalization and tree planting initiatives.
- Develop a formal park volunteer program for individuals and community groups.
- Include the Orangeville and Area Dog Owners group in consultations on, and operations of, a new dog park.

Figure 5-36: Park Development, Improvements and Maintenance – Summary and Recommendations

5.7 Parks Policy

This section reviews existing Town policies related to parks, identifies recommended updates to existing policies, and provides recommendations for development of new policies.

Urban Forestry Policies

Overview

This policy provides guidelines for the planting and maintenance of trees in the Town of Orangeville. It is based on the principles of accessibility, equity, health and well-being, environmental sustainability and community cohesion and vitality - principles the urban forest fosters.

It reviews the benefits and importance of an urban forest generally, and reports on the economic value of the Town's boulevard trees in stormwater management. The directives of the policy are outlined under four main urban forestry categories: Boulevard Trees, Natural Areas, Parks and Open Spaces, and Site Plan and Subdivisions. Each of these sections contains guidance to relevant parties (e.g., Town staff, developers, landowners) under the following headings:

- Definition
- Goals and objectives
- Approved species list
- Planting guides and sizes
- Prohibited/undesirable trees

The policy's section on Town Parks stipulates that "It is the Town's intention to preserve active park spaces and balance it with noto-low maintenance areas for passive park activities. A diversity of tree species is recommended to protect against blights, pests and adverse weather conditions." It further instructs Town staff to focus tree planting in parks in naturalized areas, and to create canopied areas near sports fields.

Appendices comprise: planting details, prohibited or undesirable trees, and Credit Valley Conservation's Regulation Area map, since CVC's Regulated Area may encompass all or parts of the various areas of the policy, and CVC generally requires the use of non-invasive, common (i.e. not rare) species that are native to the watershed in their Regulated Area.

Assessment

The policy supports the Official Plan directives for: enhancing and preserving the urban forest; maintaining a pleasant residential setting; promoting sustainability, health, quality of life, and parks/trail-based recreation; and increasing the forest cover through native species plantings on private lands as the community develops. The policy is also intended to be used to further the Town's low impact development strategies. At this time, an update to this policy is not required, as it continues to uphold Official Plan directives, and in addition, the Town recently adopted a Tree Canopy Policy that complements and builds on this policy, with the aim to help the Town achieve 40% canopy cover.

Parkland Dedication By-Law (47-2012)

Overview

This By-law was put in place in accordance with Section 42 of the Planning Act, and contains the standard provisions outlining how much land is required to be set aside for parkland in any given development:

- 2% of the area of the lot where the development or redevelopment is for commercial or industrial purposes;
- 5% of the area of the lot where the development or redevelopment is for purposes other than commercial or industrial; or,
- despite Section 5(b), 33.3 square metres per dwelling unit, where the development or redevelopment on its own lot has a density exceeding 15 dwelling units per hectare

It then specifies that the Town may accept cash in lieu of land, and describes how the amount will be determined.

Assessment

This by-law may need to be updated/replaced if the Town opts into the new Community Benefits Charge (CBC), per the *More Homes*, *More Choices Act*, 2019. If the Town does not opt-in to the CBC, they will still be able to collect parkland dedication and cash-inlieu under s.42, with some restrictions (which have not been released at the time of this writing). However, in either case, the Town will no longer be able to collect payments under section 37. The loss of s.37 benefits means many municipalities are left with little choice than to opt-in to CBC to recoup funding lost from the cancellation of s.37.

The CBC is not yet in effect, as regulations have not been released. Once they are released (which is anticipated to be in 2020), the Town will likely have one year to transition, and develop a CBC Strategy and by-law (if opting-in).

The most important impacts to consider regarding how the More Homes, More Choices Act will affect parks are:

- The CBC has a cap, whereas Parkland Dedication did not. Previously, with increased density, park dedication or cash-in-lieu would also increase. Under CBC, density may continue to increase but CBC will hit a cap.
- The proposed CBC/development charge system increases the development charges of low-rise developments, and decreases the charges for high-rise developments.

Collectively the changes encourage higher density, high-rise development, and less park space. As Orangeville develops by higherdensity infill, the Facilities and Parks Division should work with the Planning Department, and be an advocate for sufficient park land to meet community needs.

This policy change could reduce the amount of funds or land the Facilities and Parks Division receives. A Community Benefit Charge ByLaw that protects park provision targets and sets expectations for future funding/land is required for the Division to budget and plan accordingly.

Community Matching Fund Parks Improvement Program

Overview

This policy allows the Town to support community groups interested in enhancing neighbourhood parks, by matching contributions for community-based projects. Funds are allocated through a competitive application process. 'Parks' includes parks, town-owned open spaces, and trails.

The fund awards up to \$5,000 in matching grants to eligible project, which can be used for professional services, materials and supplies, shipping and delivery expenses, equipment rental, administrative costs (up to 2.5%), and a mandatory plaque/sign acknowledgment of participants, including the Town.

Funds received from other Town grants or programs cannot be used as a match. The number of projects funded overall is by the amount of funding available, the number of applications received per region, and the amount requested by the applicants. Every effort is made to share the money as equitably as possible throughout the Town.

Eligible Projects:

Projects should build a sense of community through implementation and enhance the park once complete. Proposals should be for

General Eligibility Requirements to be Met (5)	Review Criteria Used to Score (8)
Be contained within the Town of Orangeville boundaries.	The budget is realistic, appropriate, secure, and supported with quotes
Be for a Town of Orangeville public park, open space, and/or trail.	The match is realistic, appropriate, secure, documented, and comes from various sources.
Be sponsored by a community-based organization.	The organization is capable of completing the project.
Include a timeline to be completed within three to six months.	The work plan is detailed, specific, and feasible.
Include a match that equals or exceeds the amount requested	The project is supported by the community partners.
	The project implementation process will build a sense of community.
	The completed project will enhance the park making it more welcoming fun, and safe.
	The application overall is clear and logical.

Table 5-6: General Eligibility Requirements

physical improvements aimed at making parks more welcoming, fun, and safe. Although other types of projects may also be considered if they meet general eligibility requirements, all proposals must be consistent with established Parks and Recreation policies and objectives. The process is competitive and the maximum amount of funding available is determined prior to the application submission date as part of the annual Town budget process.

Applications are accepted from:

- community based organizations that can be one of two types: a recognized organization or association based in the Town of Orangeville
- an informal group of five or more individuals that reside or own property within the Town of Orangeville and have formed a group solely for the purpose of completing a park improvement project. The application requires the listing of a Head of Organization and a Project Manager, which must be separate individuals. Partnerships with other entities are encouraged for contributions such technical assistance, volunteers for the project, donations of materials and services, and/or cash.

The five general eligibility requirements must be met before a project can be scored against eight criteria, described in Table 5-6.

Town staff process the applications, the Parks and Recreation Committee reviews scores the applications, and a report recommending projects to be funded is submitted to Council. Successful organizations sign a Letter of Agreement, and funds are disbursed either by reimbursement or directly to a vendor.

Assessment

There are two potential partnerships discussed in this Plan that would not be covered under this policy in its current form:

- Partnering with the OHMBA to make improvements to the Springbrook Diamonds
- Partnering with community groups or other agencies for the development of edible gardens, community gardens, and edible tree plantings.

The OHMBA's interest in helping to finance improvements at the diamonds they use should also be documented in an agreement that outlines the process, responsibilities and financial commitments of both the Association and the Town in implementing a facility improvement program. The general intent of this type of agreement falls under the existing Town policy Community Matching Fund Parks Improvement Program. At the same time, the Springbrook diamonds do not meet eligible projects since they are not on Townowned property. The policy also states that eligible projects, "may include such things as landscaping projects, tree plantings, benches, flower planters, trash receptacles, signs, kiosks, and/or play equipment." It is not clear if improvements to sports fields could be the basis for a proposal or if eligibility is limited to amenities of the types described above. The policy itself could be revised to accommodate a broader range of projects. Alternately, the OHMBA and the Town could enter into a separate agreement to cover a Springbrook diamonds improvement program.

Additionally, the partnerships discussed earlier between a municipality and community group or other agency to plant, program, maintain, etc. edible gardens and community gardens could also be covered by this policy. The policy in its current form best covers discrete improvements that 'end' once construction is complete, unlike an edible/community garden that requires ongoing involvement. However, it would only require the addition of one or two review criteria (for example, to include an ongoing maintenance and operating plan for such projects), and the policy could accommodate edible or community garden projects.

Edible tree planting on the other hand, as discussed previously, requires a much longer commitment, with various stipulations on the type and locations of trees etc. that such agreements would be better served by their own policy and agreement.

Commemorative Tree and Bench Policy

Overview

This policy allows residents to honour individuals who reside/resided in Orangeville through dedication of "a bench, tree, park facility, flowerbed, etc.". The cost of the amenity, installation and renovation, must all be covered by the proponent. The policy was approved in 2001, and should be updated.

Assessment

The City of Greater Sudbury's Parks Services Donation and Memorial Program is a similar policy, but the wording is more detailed, and provides additional clarity on the purpose of the program, and kinds of amenities that can be donated: "to commemorate a special person, a momentous occasion or simply donate as a philanthropic gesture to beautify a community park. Donations towards the purchase of park enhancements or memorial gifts can include: park benches, trees, bike racks, picnic tables, sun shelters, sports equipment (basketball standards, tennis nets, soccer goals, etc.), playground structures, other options to be discussed with Parks Services." The policy also notes that donations for parks amenities are guided by site-specific plans.

Orangeville's Commemoration Policy does not currently mention site-specific plans in their selection criteria (the criteria are that the person must have contributed in a tangible way, and that the person being commemorated, or their next of kin, is in agreement with the method). Orangeville may wish to add site-plan considerations to this set of criteria. For example, Strathcona County's (Alberta) Parkland Memorial Program notes:

"The Parkland Memorial Program provides individuals, groups and organizations with the opportunity to beautify Parkland in Strathcona County by planting trees or installing Parkland Amenities in remembrance, observance or acknowledgment of an appropriate event, occasion or individual. Approval of applications will be based on aesthetic considerations. improvements to the level of service to our Parkland users and with the intention of facilitating planned development in our Parkland. "Amenity" means any bench, table, park furnishing or other structure or development that increases the physical or material comfort of the park. It may include a memorial plaque."

The policy should also clearly state which department/division/committee is responsible for receiving and approving applications under this policy. Examples of more specific policies to donate parks-based amenities show that fees vary considerably by municipality.

Land Sale and Purchase Policy

Overview

This policy sets out the procedure and stipulations for the sale or disposition of municipal land. It states that Council may declare land surplus by by-law or resolution and does not detail any factors that Council should consider in their decision; the decision is open to Council discretion. Public notice must be given once declaring land surplus, with the opportunity for the public to submit comments.

The policy describes how valuation should be undertaken, and lists exemptions (both land exempt from the sale procedure laid out in this policy, and land exempt from valuation). It states that sale price, terms of disposition, timing, and ultimate purchase, are all for Council consideration and approval. It is a lean, minimalistic policy written to comply with section 270 of the Municipal Act, 2001, S.O. 2001, c.25, which requires a municipality to adopt and maintain a policy with respect to its sale and other disposition of land, indeed it states that "The procedures set out in this policy are minimum requirements, and at their discretion Council or staff may exceed the requirements".

Assessment

In an effort to protect land for community services (including recreation and parks), some municipalities have included policies in their Official Plans that stipulate certain restrictions on the sale/use of surplus lands. For example, the Orangeville Official Plan contains a policy whereby institutional land deemed surplus by the appropriate school board may be developed for low density residential or open space recreation, subject to review by Council and in consideration of the Town's parkland needs (E6.3.1).

Aside from this one consideration for institutional lands, there are no detailed considerations for deciding to sell or otherwise dispose of Town land in the Official Plan, or in this Land Sale and Purchase Policy. For this reason, the Town may wish to update this policy to offer more guidance to Council in these decisions, particularly to protect existing and potential parks and open spaces, as well as recreation services. For example, the policy could specify that Council consider:

- The park needs in the Town/ neighbourhood of the parcel of land in consideration
- The recreation and/or community wellness needs of the Town/ neighbourhood of the parcel of land in consideration

Such considerations may help prevent the disposition or sale of needed community services such as parkland, recreation facilities, community gardens etc.

5.8 New Policies

Park By-Law

The Town should adopt a Park By-law that outlines acceptable/prohibited activities, and information on permits, enforcement and penalties. For example, most park by-laws cover the following topics:

- General conduct (violence, nuisance, firearms, fireworks)
- Vandalism/removal of park property
- Encroachment (building on park property)
- Alcohol
- Smoking
- Campfires and barbecues
- Activities and special events (size of gatherings, speakers, furniture etc.)
- Swimming and sunbathing
- Sports and activities (golf, model aircraft, gliders and hot air balloons, team sports, skiing, tobogganing, kite flying, tennis, skateboarding)
- Vehicles (bicycles, motorized recreational vehicles)
- Animals (dogs, horses, wildlife, fishing)
- Commercial enterprises (merchandise, business, trades, film and photography)
- Regulations, Enforcement and Penalties

A sample Parks By-law from the City of Kingston is provided in Appendix F.

Stormwater Management (SWM) Ponds in Parks Policy and Design Guidelines

If the Town is interested in developing some of their SWM ponds as parks, and/or providing this as an option in new developments, it would be beneficial to have a policy and design guidelines in place to support it.

The Town of Oakville for example, has a Stormwater Management Pond Policy and Procedure that recognizes SWM ponds may be integrated into parks, but the content of the policy and procedure is focused on safety:

"Stormwater management facilities have been incorporated into parks and open space areas in accordance with the Ministry of Environment, Conservation and Parks Guidelines and Best Management Practices. The design is intended to allow public accessibility to trails and park lands adjacent to and surrounding these facilities. The promotion of safe use of SWM ponds is intended to protect workers and the public. The use of safety signage and perimeter fencing shall be carried out in accordance with the established procedure."

The accompanying procedure outlines the required signage, prohibited activities in SWM ponds, fencing requirements, maintenance, monitoring, and responsibilities. The policy and procedure are included in Appendix F for reference.

Further, the Town could establish its own set of design guidelines for the integration of SWM ponds with parks. These guidelines could be an appendix to the SWM pond policy, or could be added to the Official Plan's Design Policies. Design considerations include, but are not limited to:

- minimum amount of publicly accessible greenspace around pond
- amenities and facilities provided around pond (seating, trails, lookouts, playground structures, picnic areas, open space etc.)
- safe design of pond such that water level does not experience large fluctuations or flooding in locations with public amenities
- enhanced warning and educational signage and safety equipment

By setting down the requirements and expectations of SWM ponds in parks, the Town is well positioned to ensure that future developments/redevelopments that seek to integrate SWM ponds and parks will have sufficient direction to create safe, quality spaces for the community.

Fruit/Nut Tree Policy

The Town should develop a Fruit/nut Tree Policy and Agreement to direct and support such projects by community groups. The policy can include specifications such as approved locations for planting, acceptable species, design recommendations, community consultation requirements, maintenance expectations, and the roles and responsibilities of each party and anything else pertinent to the Town. An example is the City of Kingston's Community Orchard & Edible Forest Policy, which "establishes a framework to permit community led planting, management and harvesting of fruit trees, nut trees and/or shrubs on City owned lands". The City provides considerable assistance to groups who wish to establish a community orchard, including:

- assisting interested groups in determining the suitability of land, and design, for Community Orchards
- providing grants
- assisting with public consultation process (the Town requires this as part of the application process)
- providing at least one accessible path, or flat surface, to the Community Orchard.
- from the applicants, the City requires considerable contribution including (not an exhaustive list):
- a design plan
- Evidence of community consultation and support
- Proof of general liability insurance
- A 10-year agreement with the City
- Long term operational and maintenance plan approved by the City

The full policy is included in Appendix F for reference.

- The Urban Forestry Policy provides guidelines for the planting and maintenance of trees in the Town. The directives of the policy are outlined under four main categories: Boulevard Trees, Natural Areas, Parks and Open Spaces, and Site Plan and Subdivisions. The plicy supports enhancing and preserving the urban forest; maintaining a pleasant residential setting; promoting sustainability, health, quality of life, and parks/trail-based recreation; and increasing the forest cover.
- The Parkland Dedication By-Law may need to be updated/replaced if the Town opts into the new Community Benefits Charge (CBC), per the More Homes, More Choices Act, 2019. Unlike section 42, the new CBC introduces a cap on the amount of CBC that can be charged. This policy change could reduce the amount of funds or land the Parks Department receives.
- The Community Matching Fund Parks Improvement Program allows the Town to support community groups interested in enhancing neighbourhood parks, by matching contributions for community-based projects up to \$5000. Projects should build a sense of community, and make parks more welcoming, fun, and safe. This policy should be amended to clarity the inclusion of projects to improve sports fields, and ongoing projects such as community gardens.
- The Land Sale and Purchase Policy sets out the procedure and stipulations for the sale or disposition of municipal land. It states that Council may declare land surplus by by-law or resolution and does not detail any factors that Council should consider in their decision.
- Many municipalities have a Park By-law that outlines acceptable/prohibited activities, and information on permits, enforcement and penalties. Orangeville does not currently have such a By-law.
- If the Town is interested in developing some of their SWM ponds as parks, and/or providing this
 as an option in new developments, it would be beneficial to have a policy and design guidelines
 in place to support it, and guide the appropriate development of SWM pond parks for public
 use.
- A Commemorative Tree and Bench Policy is designed to encourage citizens to commemorate people or events through donations that 'purchase' parks- based amenities (such as park benches, trees, bike racks, picnic tables, sun shelters, sports equipment, playground structures etc.), some of which are eligible for charitable tax receipts.
- The Town should develop a Fruit/nut Tree Policy and Agreement to direct and support such projects by community groups. The policy can include specifications such as approved locations for planting, acceptable species, design recommendations, community consultation requirements, maintenance expectations, and the roles and responsibilities of each party and anything else pertinent to the Town.

Figure 5-37: Parks Policy Summary and Recommendations

Summary

	 Update the Parkland Dedication By-law or replace with a new policy for the collection of Community Benefits, and include stipulations for the inclusion/exclusion of stormwater management ponds in parks in the calculations of community benefits.
tions	 Update the Community Matching Fund Parks Improvement Program to accommodate a broader range of projects, including projects related to sports fields, projects on non-municipal land that are for public use and enjoyment, and projects that include ongoing partnerships.
enda	 Update the Commemorations Policy to add further details on types of acceptable amenities, and approval criteria.
Recommendations	 Update the Land Sale and Purchase Policy to include considerations for protecting land required for community services, parks, and recreation.
Red	 Consider developing a policy and associated design guidelines for integrating stormwater management ponds with parks and trails.
	- Develop a general Park By-law outlining acceptable and prohibited activities in parks.
	 Develop a Fruit/nut Tree Policy and Agreement to direct and support such projects by community groups.

305

Service Delivery





6.0 Service Delivery

6.1 Introduction

The delivery system comprises the network of organizations, and their respective roles and day-to-day work in providing parks and recreation services to Orangeville residents. The municipality is the primary provider of services, both directly and indirectly: directly through staff delivered programs in municipal facilities and spaces, and indirectly by supporting other organizations in providing their programs using municipal facilities, support services, and financial assistance.

This section considers the Town's role in providing recreation services to the community, and its relationship to other service providers. It addresses opportunities to improve and enhance the Town's position within the community-wide delivery system, and the policies, partnerships, and human resources to strengthen this role. In addition to considering service delivery at the Town level, it looks at the potential for a regional approach to providing facilities and programs. The discussion is presented under the following main headings:

- the Town's role in recreation service provision
- review of existing and suggested new policy
- partnerships and agreements
- updating policies and agreements
- regional collaboration in service planning and provision
- human resources

6.2 Town's Role in Recreation Service Provision

Municipal Role in Recreation

A Framework for Recreation in Canada - 2015 - Pathways to Wellbeing¹ defines recreation as, "the experience that results from freely chosen participation in physical, social, intellectual, creative and spiritual pursuits that enhance individual and community wellbeing (p.4)."

In the Canadian Sport for Life (CS4L) publication Recreation and Collaboration (2013), municipal recreation is positioned as a key provider of opportunities for the whole community, and all its residents, to participate in this broad range of experiences.

Through direct programming, supporting the volunteer sector in providing programs, developing amenities for self-directed pursuits, or a combination of these, municipalities provide recreation services on what can be viewed as a continuum comprising the three elements of sport, physical activity (PA) and non-sport/PA experiences (Figure 6-1). Each of these components of the municipal role is briefly described below.

Sport

The municipal role in providing opportunities for participation in sports is long-standing and well instituted. As noted by CS4L, "In most communities the greatest single benefactor of (municipal) support has been the sport delivery system - especially in terms of the use of municipally owned indoor facilities and outdoor sport fields." ² In addition to facilities for community-level activity, some municipalities provide these for sport hosting/sport tourism.

In addition to providing facilities that serve as a 'home' to volunteer community sport groups, other municipal supports to this sector typically include subsidies and allocation policies, joint use agreements with other providers such

2 Canadian Sport for Life. Recreation and Sport Collaboration. 2013. p. 5.



Figure 6-1: Continuum of municipal recreation services

as the education sector, coordination and communication, and volunteer development. Among municipalities that provide programs directly, community sports groups benefit through residents' early exposure/introductory and skills development programs, and municipal assumption of responsibility for providing sport programs not supplied by volunteer groups.³

Physical Activity (PA)

In addition to the traditional role in supporting community sport, the municipal role in providing opportunities to be physically active extends to other areas. Engaging residents of all ages and abilities in active lifestyles has become a priority in the last 15 to 20 years, as physical activity levels have declined and associated health issues have increased. To this end, municipal facility provision extends to those such as fitness centres, rooms designed for aerobics and other classes, and pre-school program spaces. Parks and trails have also taken on more importance in terms of providing infrastructure and amenities for self-directed outdoor pursuits such as walking, cycling, skate boarding, in-line skating, pleasure skating, etc.

Non-sport/PA

Recreation services in these areas include performing, visual and decorative arts, culture, learning, skills development, personal improvement, environmental stewardship, themed events, built and natural heritage, etc. Municipal facility provision in non-sport/ PA recreation can range from support to community groups in accessing municipal or other spaces, to developing dedicated, purpose-built arts and culture venues. In line with sport hosting/sport tourism, there is also a growing role for municipalities in providing infrastructure for event hosting/event tourism.

Balancing the Three Elements

The capacity of individual municipalities to provide a full range of facilities and direct programming in all three areas varies widely. The level of service provision tends to be directly related to a community's size. At the same time, each municipality in Ontario is autonomous in prescribing its role in recreation relative to its capacity to provide these services while meeting other legislated responsibilities. Municipal councils, therefore, make policy decisions on the scope and delivery of recreation services in their communities. The result is a variable landscape of municipal recreation services across the Province. Historically, however, the emphasis has been on the provision of sport facilities. Almost all municipalities in Ontario, no matter how small, provide a community park with a ball diamond.

Typically, only larger communities generate both the market and tax base needed to support significant investment in recreation infrastructure for community sport, physical activity and non-sport/PA, and to operate in the areas of both direct and indirect programming. Some municipalities are also home to highly sophisticated facilities for competitive sports, which rely on funding from other levels of

³ Canadian Sport for Life. Recreation and Sport Collaboration. 2013. p. 9.

government and are positioned to serve a significant population base. On balance, however, there are not many communities in Ontario that are large enough to provide such a wide range of services.

National sport policy and the Canadian Sport for Life (CS4L) model of engagement help frame the mandate of municipal recreation departments in service provision.

> The Canadian Sport Policy (CSP, 2012) sets a direction for the period 2012-2022 for all governments, institutions and organizations committed to realizing the positive impacts of sport on individuals, communities and society. F/P/T Ministers responsible for Sport, Physical Activity and Recreation endorsed the policy in June 2012. CSP sets out 5 broad objectives, including "Recreational Sport: Canadians have the opportunity to participate in sport for fun, health, social interaction and relaxation". Participants are introduced to the fundamentals of sport through programs delivered primarily by clubs, schools and local recreation departments. Participants develop sport-specific skills with an emphasis on fun, a positive attitude, healthy human development and remaining active for life.⁴

The 2012 policy "earmarked a fundamental shift in sport"...away from excellence to..."a broader focus...that placed greater emphasis

on building participation, interaction, and support systems."⁵

The 2012 policy directions are reflected in the Canadian Sport for Life (CS4L) development model, which proposes that a solid foundation in 'physical literacy' for all is the prerequisite to producing high performance competitive athletes within the larger population that is active for life - from infancy to the senior years. Alongside its corollary that describes Longterm Athlete Development (LTAD) ranging from 'Fundamental Movement Skills' to 'High Performance Sport', the former aligns with the early phases the CS4L's 7-stage progression:

- 1. Active Start, beginning in infancy
- 2. FUNdamentals, with the emphasis on 'fun'
- 3. Learn to Train
- 4. Train to Train
- 5. Train to Compete
- 6. Train to Win
- 7. Active for Life, continuing into late life

The model "has considerable strengths and principles that can be embraced by municipal recreation. Perhaps the areas of greatest connection are within Physical Literacy (stages 1-3) and Active for Life (stage 7), as well as through providing the supports...for sport training and competition in stages 4-6".⁶

⁴ Canadian Sport for Life. Becoming a Canadian Sport for Life Community 2.0. 2013. p.15

⁵ Canadian Sport for Life. Recreation and Sport Collaboration. 2013. p. 16

⁶ Recreation and Sport Collaboration 2013, p. 19.

The areas of focus that the CS4L model assigns to municipalities are in keeping with their long-established involvement in community recreation services, which are largely funded through taxes paid by all residents. They are locally based, designed for/open to all regardless of skill level/ability, comprise introductory experiences/basic instruction in a wide variety of activities, and promote fun and social interaction. It is important to keep in mind that 'activities' include those related to PA and non-sport/PA as well as sport, and that activities other than sport - such as performing arts - can contribute equally to objectives such as teaching 'fundamental movement skills.'

Relevance to the Town of Orangeville

The Town is well engaged in all three components of the municipal role in providing recreation services, which must continue to be balanced in future service development. To some extent, expanding services in the physical activity (PA) and non-sport/PA areas will be needed to improve the balance across the continuum.

Over the Master Plan's term, the Town of Orangeville is expected to grow from 29,220 (2020) to about 36,490 (2031). While it will remain a moderately sized community, it will also continue to function as a regional service centre within Dufferin County. Its total market population will increase from an estimated 67,500 (2020) to approximately 86,500 (2031). Pressure to provide an increasingly sophisticated level of service will grow, but the municipality will be limited in terms of the extent to which it can expand services via the local tax base alone. Recommendations on developing a regional approach to program and facility provision [Sections 3 and 4] are directed to sharing the costs of service provision among all users. At the same time, the Town should articulate its role in recreation service provision to clarify its own focus in the years to come.

As noted above, the Canadian Sport Policy and the CS4L model position municipal recreation largely within the context of physical literacy in sport and life-long physical activity. At the same time, municipalities have latitude to position themselves in the delivery of recreation services. They are not limited, therefore, to providing community recreation only. The municipality, therefore, should consider developing a policy or policies to clarify and document its intended role in recreation service delivery, and relating it to the three elements identified here to: ensure PA and non-sport/PA are formally recognized and included as distinct components of the recreations system; distinguish between sport in promoting physical literacy and as elite training and competition.

Physical literacy is the cornerstone of both participation and excellence in physical activity and sport. Individuals who are physically literate are more likely to be active for life. Becoming physically literate is influenced by the individual's age, maturation and capacity. Ideally physical literacy should be acquired prior to the adolescent growth spurt. Thus the physical literacy of its citizens should be of high priority to every community.

Source: Canadian Sport for Life. Becoming a Canadian Sport for Life Community 2.0. 2013. p.2

Policies on the role of municipalities in recreation services are not common. The Town of Canmore's Recreation Services Operating Policy [provided in Appendix G] is an example of this type of statement for reference in developing a Town-specific policy. As discussed in Section 4 on facilities, policy that relates to municipal provision of competitive sports facilities is also required to address a complete range of potential facility interests in the community.

	 Although municipalities in Ontario are autonomous in prescribing their roles in recreation relative to their capacity to provide these services, historically the emphasis has been sports.
Summary	 Municipalities now typically provide recreation services on a continuum comprising three elements: sport, physical activity (PA) and non-sport/PA experiences, and the focus now is to improve the provision of programs/activities outside the area of sport to better balance the whole.
	 The policy-based Canadian Sport for Life (CS4L) sees municipal recreation as responsible for 'Physical Literacy' and 'Active for Life' components of its development model.
	 The areas of focus that the CS4L model assigns to municipalities are in keeping with the notion of 'community recreation services', which are largely funded through taxes paid by all residents. They are locally based, designed for/open to all regardless of skill level/ability, comprise introductory experiences/basic instruction in a wide variety of activities, and promote fun and social interaction.
	 The Town of Orangeville has a strong sports community, with a network of well-established organizations that are supported by the municipality. While continuing its commitment to the sports community, further development in PA and non-sport/PA programming is required. In all three areas, however, the Town's role in community recreation should be framed by the CP4L's suggestion for a municipal focus on: Active Start, FUNdamentals, Learn to Train, and Active for Life.
Recommendations	 Develop an overarching policy that defines the meaning of community parks and recreation and articulates the role of the Town in providing these services.
	 Position this policy in relation to others related to providing competitive sports [see Section 4] facilities and other relevant municipal departments.

Figure 6-2: Town's role in recreation service provision summary and recommendations

6.3 Review of Existing and Suggested New Policy

As noted above, recreation services at the non-sport/PA end of the continuum include arts, culture and heritage programming. In Orangeville, responsibility for culture services is assigned to Economic Development and Culture (ED&C). With respect to policy, therefore, there may be some overlap between those of ED&C, Recreation and Events, and Facilities and Parks, especially in the areas of events and visitor-related attractions. This discussion focuses on policy of/for Community Services, and assumes that arts, culture and heritage related community programming will become an increasing component of the department's responsibilities. This may require some realignment with policies that guide ED&C. For example, municipal grants for all visitor-related events - sports, physical activity or arts related - might require a policy that is administered by the ED&C. Events that fall under this 'umbrella' could include: regional tournaments/meets (sports); major fundraising runs/walks (physical activity); regional theatre festival (performing arts).

Existing Community Assistance Policies

Registered Minor Sport Groups Fee Reduction Policy (no date)

This policy (sometimes referred to as a community affiliation policy) outlines the benefits accruing to volunteer sports groups in Orangeville that meet the criteria for eligibility to register. Application must be made each year and is reviewed by the Town for compliance.

Benefits to qualifying groups include:

- 20% reduction in the base prime-time facility rental fee;
- free Town space for annual general meetings when elections are held;
- free access to semi-annual central registration events hosted by the Facilities and Parks Division;
- access to Town of Orangeville advertising and promotion opportunities;
- opportunities to participate in volunteer' training and recognition as available.

Eligibility criteria are:

- the primary mandate of the organization must be to provide equal opportunity and access for Orangeville residents under the age of 18 to participate in sport and recreation activities;
- the organization must be a non-profit organization and operate under the

authority of a volunteer board or committee;

- the organization must be operated in an open and democratic manner through the holding of an annual membership meeting and elections of an executive/ board from the membership to carry out the wishes of the general membership;
- the organizations base of operation must be in the Town of Orangeville;
- the organization must have a minimum of 60% of its registrants as residents/ rate payers of the Town of Orangeville or (if less than 60%) it must be the only organization providing the activity to Orangeville residents;
- the organization must be in good financial standing with the Town.

The Town should consider enlarging the scope of this policy to include other types of volunteer organizations that offer community programming, with the intention of building services in the areas of physical activity (PA) and non-sport/PA. Opening up applicability to other types could encourage organization in activity areas not currently offered, and facilitate the entry of new activities as they emerge.

Facility and Venue Allocation Policy (March 20, 2017)

This policy governs the distribution of use on the Town's recreation facilities and venues by organized user groups to ensure equitable access, optimum usage and programming. As required, local parks and smaller venues are also allocated using this policy. The intent of the policy is to:

- achieve a coordinated allocation of facilities and venues to make the most effective and efficient use of such facilities;
- provide appropriate time slots and opportunities for all levels and types of users;
- promote and allow growth toward optimization of facilities;
- serve the demand and warranted change resulting from changing demographics and recreation/leisure trends by maintaining sufficient flexibility of scheduling;
- accommodate local community user groups; and
- establish clear priority for allocation of available facility time.

The process occurs annually and recognizes the contribution that volunteer organizations make to providing community recreation, while allocating access to a limited number of facilities that are publicly funded community resources. Allocation is determined by balancing a number of factors. Factors that are assigned priority are the user profile and the function profile. Other more general factors are also considered and may affect placements based strictly on priority assignment. These factors and priorities are tabled in Appendix G.

In reviewing this policy, the Town should consider the following changes:

- removing specific reference to sports organization, to align with enlarging the scope of its application to other types of volunteer organizations;
- expanding the description/intent of achieving equity, and include other factors such as cultural diversity, social inclusion, etc.;
- past performance indicators could include relevant facility use monitoring data discussed in Section 6 (these would not be applicable to new groups applying for facility time/space);
- in keeping with other directions

 in the Master Plan, assigning local
 tournaments and special events priority
 over national and provincial meets,
 particularly as a significant economic
 benefit to the Town from hosting a
 major event would likely prompt a
 specific, time-limited adjustment to a
 community-first priority;
- multi-purpose rooms may need to be further categorized and priorities assigned by type of space, given that in some types of space community

programming will be the best fit, and should also be encouraged;

- differentiating between adult and youth playing fields for the purpose of matching users to facilities when assigning priority;
- removing reference to gymnasiums, as there are no regulation municipal facilities.

Depending on the facilities that are added to supply over the term of the Master Plan, the policy will need to be updated periodically to include these, and reflect any specific criteria related to assigning priority to their use.

Additional Policies to Consider

The discussion in Section 6.2 on the Town's role in service provision and a policy to support it forms the basis for shaping other, more specific policies. Municipal practices often operate like policy. It is beneficial, however, to create formal policy wherever the Town wishes to: clarify for the community the parameters of its role/ philosophy/capacity in providing parks and recreation services; provide Council and staff with guidelines for consistent decision-making in its application. While additional policy needs may emerge during the term of the Master Plan, this section identifies areas that should be considered.

Events/Festivals

Municipal policies and procedures addressing community and visitor-attractive events serve to provide consistency in the planning and delivery of events and festivals held on municipal property, as well as those held on non-municipal properties that could impact municipal services. Items addressed can include:

- defining an event/festival
- differentiating between community and visitor-oriented events and festivals
- articulating the municipality's role in the planning and delivery of events and festivals
- providing details on municipal supports and services such as in-kind staffing, service provision, cost recovery, and

grants to community groups through the relevant programs

 supporting inter-departmental teamwork and clarifying roles and responsibilities for municipal staff and volunteers for event planning, promotion, attendance, and management (inter-departmental teams may include Community Services, Clerk's Office, By-law Enforcement, etc.)

As discussed in Section 3 Programs and Events, differentiating between community and visitororiented events can include identifying their respective purposes, and the levels of support the Town is willing to provide in each case. It also provides the framework for determining the support to be provided by Recreation and Events or Economic Development and Culture in relation to the type of event, as well as tracking resources directed to community vs. visitor attractions.

Policies and procedures vary and can be directed internally to clarifying municipal staff support and inter-departmental collaboration and establishing cost recovery approaches, or oriented externally to organizations on guidelines and fees, adherence to municipal by-laws, and impacts on municipal service requirements. The externally published policy components could include a procedural guide or manual on how to ensure the event meets all requirements related to risk management, health and safety. This special events manual could include both an introductory section stating the policy, and the detailed procedural guide to organizing/executing events.

User Fees

While the Town has a schedule of fees for recreation services, a comprehensive user fees policy is not in place. Municipalities are increasingly being requested to provide more high-quality parks and recreation services with limited resources. While senior government and private sector capital funding for recreation infrastructure is periodically available, these programs cannot accommodate the amount of demand for new and replacement infrastructure. Moreover, when funding does become available, eligibility criteria are specific to each program and application periods are often very short. Unless municipalities are prepared with "shovel ready" projects that anticipate funding opportunities, there is often insufficient time to prepare the required studies and applications.

While service expectations rise, local taxpayers continue to resist increases in their assessments for municipal services. This perspective also prevails in Orangeville, as evidenced by the household survey results. Municipalities, therefore, are challenged to generate a larger share of capital and operating funds from sources other than the local tax base, to maintain and expand community access to parks and recreation services. At the same time, affordability needs to be addressed. Ideally, therefore, a user fees policy should be developed in consultation with the community, within the larger framework of affordability and with the following points in mind:

 a clear rationale for the policy, and cost recovery objectives should be stated

- costs to be covered should be consistent across all types of facilities, keeping in mind that municipal costs are directly related to level of service provided to users, and service levels can be altered to reduce costs
- fees should recover some specified portion of municipal costs without unduly restricting community access to services; while initial costs may be too high to be recovered through fees, revenues can be generated to cover at least some portion of operating costs
- determining the desirability of differential fees for prime and nonprime time at all scheduled facilities to help optimize use and reduce pressure for additional capacity
- working with community partners to align program fees for comparable services can help preclude competition among different sectors, while balancing equity and cost recovery objectives. In particular, fees within the municipal corporate structure (e.g., Recreation, Library) should be comparable.
- The Town of Canmore's Recreation Services User Fee & Rental Rate Policy (provided in Appendix G) is an example of this type of statement for reference in developing a Town-specific policy.

Inclusion and Access to Recreation

Inclusion policy is often developed at the corporate level to recognize a broader need for social inclusion, of which recreation is one part. Implementing inclusion policy in parks and recreation services works to ensure all who want to participate in programs/activities are provided with safe opportunities to do so. Awareness of the various populations in need in any community is a prerequisite to reaching everyone and encouraging participants/ potential participants to convey their needs/ interests at the point of program and facility design and development. Municipalities can help foster inclusion by:

- supporting staff training and development opportunities
- maintaining safe spaces (through training, marketing, and signage)
- providing opportunities for free and low-cost activities (discussed further below)
- showcasing inclusive programs broadly in the community to increase awareness of availability
- sharing and posting messages about respectful behavior in facilities ⁷

There are publicly available resources that the Town can use in staff training to elevate the inclusiveness of programming, and in turn



Figure 6-3: Freedompass example layout

increase the participation of at-risk groups. For example, the Canadian Association for the Advancement of Women and Sport offers practical resources for training coaches/ recreation staff for working inclusively and respectfully with LGBTQ athletes and for increasing/supporting participation of girls as they reach their teens and beyond. The Canadian Mental Health Association (CMHA) Ontario is another organization that offers online recreation staff training.

Service accessibility comprises several elements: geographic distribution; affordability; physical access to facilities, programs and activities by people with limited mobility or other disabilities. Improved physical access to serve all age groups and abilities is addressed in the AODA. The Town of Orangeville addresses this aspect of accessibility through Integrated Accessibility Standards Regulation Policies and Procedures. It addresses how the Town of Orangeville achieves accessibility by meeting the regulation's requirements and provides the overall strategic direction that the Town will follow to provide accessibility

⁷ https://sportforlife.ca/portfolio-view/qualitysport-for-communities-and-clubs/

supports to Ontarians with disabilities. Of particular importance to recreation services are the standards related to information and communications and the design of public spaces.

This discussion relates to affordability. In practice, the Town of Orangeville ensures that economic barriers do not preclude residents' participation in recreation programs and activities. A policy that provides the rationale and approach to facilitating access to recreation services would be in keeping with what other municipalities are doing (for example, see Figure 6-3).

Affordable access relates to all service areas and is a current provincial policy initiative. The Provincial framework⁸ sets out a vision,

8 Affordable Access to Recreation for Ontarians Policy Framework: Every One Plays. The Ontario Task Group on Affordable Access to Recreation for Low-Income Families, supported by Parks and Recreation Ontario

The following links, active at the time of writing, provide examples of Access to Recreation policies.

Municipality of the District of Shelburne Affordable Access to Recreation Policy

https://www.municipalityofshelburne. ca/375-affordable-access-to-recreationpolicy/file.html

Corporation of the Township of Otonabee-South Monaghan Access to Recreation Policy

http://www.osmtownship.ca/en/townshiphall/resources/Documents/Access_to_ Recreation_Policy.pdf objectives and strategic directions to guide public policy development, and related service decisions, to establish affordable access to community recreation. It is intended to provide municipalities with the framework to "encourage the creation of access policies and to inform decisions related to recreation programs, spaces and community outreach" (p.7).

The scope of this policy framework includes access to spaces (i.e., facility rental fees), increasing provision of opportunities for selfdirected activity, new program development, partnerships between the municipality and other providers to ensure affordability, and a proactive approach to building awareness of affordable opportunities to participate in recreation. It recommends developing a policy for recreation fee reduction for lowincome participants, as well as providing a core set of free, universal programs available to all. Municipalities are encouraged to spearhead initiatives in these areas, and to work with community partners to ensure that participation fees are designed within the larger "affordability" framework.

> with funding from the Ontario Ministry of Health Promotion. https://www.prontario.org/ public/policy/RecAccessPolicyFinal.pdf

Community Financial Support

Donation Programs

A more general donation program could also be considered in Orangeville, although parks, trails and recreation services would be only one of a number of areas to which residents could donate. The City of Toronto includes an opportunity to donate to specific service areas in its tax mailouts. This Voluntary Contribution program notes, "You can make a voluntary contribution (donation) to support a variety of City programs and services that matter to you. You can make a donation in any amount from \$1 up to \$50,000 [which include]: children; youth and parenting; history art, and culture; parks, gardens and beaches." These are only four of 12 categories listed on the insert, including general revenues. Potential categories for Orangeville could include recreation services in general or further refined to allow contributions to be directed to parks or specific facility or park projects, trails or trail segments, signage, etc. Table 6-1 contains more examples of community financial support policies.

Although it represents a different type of donation, opportunities for corporations or

Location	Options	Fee (excludes tax)
Town of	New branch and plaque	\$1,800.00
LaSalle (2019) ¹	engraved plate only on existing bench	\$1,000.00
(2017)	new tree (species options outlines in application form)	\$600.00
	memorial brick	\$100.00
Township of	commemorative bench and plaque	\$550.00
Tiny (no date) ²	commemorative stewardship project	varies
City of Windsor	new tree (includes tree, planting, watering, mulching and trimming)	\$500.00
(no date) ³	tree and bronze plaque	\$1,080.00

Table 6-1: Examples of community financial support policies

1 http://www.lasalle.ca/town-hall/resources/Policies/MEMORIAL-PROGRAM.pdf

2 https://www.tiny.ca/Shared%2-Documents/Recreation/Policy%20and%20guidelines%20bd.pdf

³ https://www.citywindsor.ca/residents/parksandforestry/Commemorative-Programs/Pages/ Commemorative-Tree-Program.aspx

qualified individuals to contribute professional services and/or materials for parks or facilities projects could also be part of such a policy.

Summary	 Existing policies should be reviewed and updated, and new policies developed, to support Master Plan recommendations in service development and delivery.
	 The current focus on sports groups and sports facility allocation in existing facilities should be broadened to include other areas of recreation while addressing any areas of overlap between Facilities and Parks and Economic Development and Culture.
Su	 While additional policy needs may arise during the term of the Master Plan, areas that should be addressed include: events/festivals; user fees; access to recreation; community financial support.
ions	 Review and update existing policies including Registered Minor Sport Groups Fee Reduction Policy; Facility and Venue Allocation Policy.
endat	 Develop new policies for Events/Festivals; User Fees; Access to Recreation; Community Financial Support.
Recommendations	 Address additional policy needs as they emerge.

Figure 6-4: Review of existing and suggested new policy summary and recommendations

6.4 Partnerships and Agreements

The nature of partnerships for parks and recreation services varies, both by definition and complexity. For the purposes of this discussion, partnerships are defined as working collaborations in which each party commits resources and assumes some risk in a proposed venture. As such, partnerships should be supported by formal agreements that identify each party's position in relation to resource commitments and risks. By this definition, other types of arrangements that are often called partnerships are more appropriately called informal agreements. For example, use of municipal recreation facilities and/or outdoor spaces that is guided by policy alone does not require formal agreements.

This section reviews existing partnerships between the Town and other service providers, and agreements that support these arrangements. It identifies areas for potential improvements to these and provides direction on new agreements that might be needed to implement the Master Plan.

Existing Partnerships and Agreements

Springbrook Park Ball Diamonds

As noted in the facilities discussion, the municipality operates the Springbrook ball diamonds under an agreement with the Le Conseil Scolaire Viamonde. The recommendation to purchase (now or in future) the land on which the diamonds sit for a municipal park would require a severance and a purchase agreement. The option to continue the current arrangement and implement capital improvements would require reviewing and updating the agreement to ensure its duration covers the life of any investments by the Town and/or the OHMBA.

Orangeville Tennis Club

As noted in the facilities discussion, the Orangeville Tennis Club operates under a lease agreement with the Town. Assuming demand for additional courts is verified, and the Town expands the facility, the lease should be renewed and ensure that non-members of the Club can access dedicated weekly prime and non-prime time on the courts for casual use and that junior programs continue as a core service offered by the Club.

In the short term, the Town should assess the condition of the courts to determine and implement needed upgrades to surfaces (repairs and resurfacing) and fencing, and opportunities to integrate shade and seating on the site. This work should be done in such a way as to anticipate the possible court expansion, if it is implemented as a separate project. Options for arranging Club contributions to capital improvements through fundraising/advertising could also be considered as, similar to the OHMBA's relationship to Springbook Park, the courts and clubhouse are a 'home base' for the Club.

Potential New Partnerships and Agreements

Facility Development, Use and Revenue Generation

Lacrosse Centre

The facilities recommendations contained several future development options that would require new partnership agreements:

- Should the Tony Rose site, Murray's Mountain Park, Orangeville District Secondary School (ODSS), and Princess Elizabeth Public School be jointly developed as a community lacrosse hub, the Town and the UGDSS would proceed on the basis of a joint development and use agreement.
- Accessing the football field at Westside Secondary School for community use, or redesigning it to also accommodate lacrosse, would also require agreements with the UGDSS. An agreement to use the existing field for football only might be between the organized user group and the School Board, with no need for Town participation. The latter, however, would involve both the Town and the Board in shared development and use of new/repurposed fields.

Developing new fields, whether natural or artificial turf, and potentially covering fields to provide indoor facilities, would be major projects. As community users would be key beneficiaries of these facilities, the Town would be a major partner in their provision.

Pickleball

An agreement with an organized pickleball group would be comparable to the agreement between the Town and the Orangeville Tennis Club. If a pickleball club is established at the site of the Tennis Club, there may be a need to coordinate both leases to clarify any arrangements for sharing the clubhouse.

Advertising Rights

The Orangeville Headwaters Minor Baseball Association (OHMBA) is interested in entering an agreement with the Town granting the Association advertising rights at Springbrook Park, which is their 'home' base. This type of agreement would allow the Association to generate revenue to support capital improvements and programming. The agreement would specify the locations within the park where advertising can be posted, and the rights and responsibilities of the two parties to the agreement, the type of advertising that is appropriate to post, and the expiration/ review term. An advertising rights agreement may need to be supported by a statement that officially designates Springbrook Park as the OHMBA's home base and formalizes the Association's contributions to capital improvements to support its programs.

Facility Operating Agreements

Sports and Recreation Facilities

Municipalities sometimes opt to enter agreements with not-for-profit agencies to operate major recreation facilities. In Ontario, the YMCA operates a number of municipal recreation complexes. The typical approach to these arrangements is municipal provision of facilities, which are programmed and operated as a YMCA. In instances where the complex includes arenas, these facilities are typically not included in the agreement and the municipality continues their operation. This 'split' is referred to as the 'hot side' and the 'cold side' of the facility, with the YMCA taking responsibility only for the former component.

There are advantages and disadvantages to this approach, and the success of individual partnerships will depend on local circumstances and expectations. The key advantage to the municipality is the opportunity to indirectly provide a range of high-quality services and staff to its residents. However, the different operating models of the YMCA and municipalities are not necessarily compatible. The YMCA is a not-for-profit agency that must cover its costs. Fees for services, therefore, are typically higher than comparable municipal tax-supported services. The YMCA also operates on a membership model with fees set according to its financial obligations. As such, there is limited ability to participate in 'a la carte' programming of the type offered by municipal recreation departments. In some communities, residents question the rationale for municipal investment in infrastructure

that is operated by an outside agency whose services are less financially accessible to the taxpayers providing the facilities. While many YMCA-municipal partnerships are successful, the experience of the Towns of Fort Erie and Georgina indicate these arrangements are not necessarily optimal in all situations.

The E.J. Freeland YMCA in Fort Erie closed in early 2020 and the building and property were transferred back to the Town (along with designated equipment) for the price of \$1.00. The facility, which opened in 1990, includes a gym and fitness centre, a cycle studio and indoor track, a three-lane pool with a slide, and squash and racquetball courts. The YMCA indicated the facility had generated more than \$3m in operating expense losses over the last decade and that the building needs \$6m worth of repairs, \$2.3m of which would need to be done within the next three years. Members were able to directly transfer to other YMCAs in Niagara with the lower fees at the Fort Erie location being honoured until the end of 2020. The Town has entered an agreement with the Boys and Girls Club to offer programs at the Freeland location.⁹ In the interests of continuing to offer indoor recreation services to residents and use this municipal infrastructure, the Town assumed the liabilities associated with the property. At the same time, media reports provided no reason for the noted backlog in required capital investment in the complex.

https://www.niagarathisweek.com/newsstory/9778888-transfer-of-fort-erie-ymca-totown-a-done-deal/

In 2019, the Town of Georgina opted to forego a partnership by which the YMCA would operate its \$42m multi-use recreation complex (MURC), which is in the early stages of development. The MURC will feature a 6-lane lap and leisure pool, a small therapeutic pool, full gymnasium, meeting and multi-purpose rooms, and a Discovery Library branch. Partnership options proposed by the YMCA were:

- The YMCA would own the land and the facility. The Town would pay for two-thirds of construction costs and the YMCA would pay operating costs, except for programming that did not fall under its membership model, such as the library, and seniors and youth areas.
- The YMCA would operate a Town built and owned facility, and the Town would be responsible for any operating deficit.

The Town was concerned about the projected need for 7,500 to 9,000 members to generate the YMCA's need for \$3.5m in annual revenue to make its operations viable and sustainable. It was suggested that these numbers would not be attainable and there would be need for subsidies to offset potentially considerable losses. As a Town owned and operated facility, an estimated \$1m annual net deficit was projected, with the understanding that while efforts would be made to reduce that amount, municipal recreation facilities typically operate at a loss. Attempting to operate a break-even facility would put the cost of services out of reach for many residents.¹⁰

These two cases point to the need to carefully consider the potential short and long-term implications of operating agreements on a case-by-case basis. It is interesting to note that the Town of Orangeville's current and build-out population falls between those of Fort Erie and Georgina - at 30,700 and 45,700,¹¹ respectively. While many factors enter into the feasibility of these types of arrangements in service delivery, this immediately suggests that there is a minimum population threshold required to anticipate a successful municipal-YMCA operating agreement, and that populations in this range are likely insufficient. Another consideration in Orangeville in any agreement with a non-municipal operator would be the need to guarantee the Otters Swim Club access to aquatic facilities for their training program.

Arts and Culture Facilities

The potential for, and configuration of, partnerships in providing a cultural centre in Orangeville would be part of a detailed study and business plan to determine feasibility.

The Weston Common¹² project in Toronto is one example of current trends in operating

12 https://www.blogto.com/arts/2019/06/ artscape-weston-common-toronto/

¹⁰ https://www.yorkregion.com/newsstory/9359902-georgina-passes-on-ymcapartnership-for-murc/

¹¹ http://www.forteriecanada.com/development/ demographicsandstats.shtml;http:// population.city/canada/georgina/

agreements for community arts and culture facilities. Artscape is a not-for-profit developer/ manager/operator of community space, with a portfolio of 12 cultural facilities in Toronto - including community cultural hubs, multipurpose creative spaces, artist live/work studio spaces, and 42 performance, exhibition and event spaces. Each of its projects comprises various components and partners.

Opening in spring 2019, Artscape Weston Common is its newest community cultural hub, located in Toronto's Weston-Mount Dennis community. It is the first Artscape project outside the downtown core and is a collaborative venture with the Weston-Mount Dennis community, the City of Toronto and the Rockport Group (residential and commercial property developer). While privately owned, Artscape operates the hub with partners UrbanArts and Shakespeare in Action - tenants that provide community programming and events.

The facility is a redeveloped supermarket that was left unfinished for 40 years. It includes 8,200 square feet of indoor, and 12,400 of outdoor, programming space. A number of amenities are free for use by community members including a bookable boardroom, a Flex Studio, a green room, a catering kitchen, and a performance hall that can be booked for events and shows. A corridor gallery through the building provides exhibit space for emerging artists. As part of the project, Weston Common provides homes for 26 artists and artist-led families, who live and work in affordable units adjacent to the hub, made possible through a partnership with the City of Toronto.

This type of partnership-based approach to providing a cultural hub in Orangeville would have implications for its design, development and programming. As such, it would need to be anticipated as part of the feasibility study/business plan and negotiated at the development stage.

assumes some risk in a proposed venture. As such, partnerships should be supported by formal agreements that identify each party's position in relation to resource commitments and risks.
 Existing agreements should be reviewed and updated, and new agreements developed, to support Master Plan recommendations in service development and delivery.
 The potential for new agreements in terms of type, complexity and partners will depend on the service development options chosen by the Town.
 Facility operating agreements with non-municipal agencies present both advantages and disadvantages, and their suitability depends on a variety of locally specific factors and should be investigated as part of facility feasibility/business plans for future facility development.
 An agreement with the OHMBA for advertising rights at Springbrook Park should be put in place, with the understanding that the Association will assist the Town with financing required capital improvements to the facilities they use for their programs at this location.
 Existing agreements with Le Conseil Scolaire Viamonde, and the Orangeville Tennis Club, should be reviewed and updated as part of facility expansion or improvement plans to ensure municipal capital investment will benefit the Town's community recreation objectives.
 Agreements for the provision of pickleball courts as part of a tennis court expansion will depend on the existence of an organized pickleball group, and the relationship between this group and the tennis club in any shared facility use at the site. An agreement with a pickleball group should be modeled on that recommended for the Tennis Club.
 If the Tony Rose site, Murray's Mountain Park, ODSS, and Princess Elizabeth Public School are jointly developed as a community lacrosse hub, the Town and the UGDSS should proceed on the basis of a joint development and use agreement.
 If access to the football field at Westside Secondary School is needed for community use, or it is redesigned to also accommodate lacrosse, the Town and the UGDSS should enter the appropriate agreements.

- Partnerships are defined as working collaborations in which each party commits resources and

Figure 6-5: Partnerships and agreements summary and recommendations

Summary

Recommendations

6.5 Updating Policies and Agreements

Updating Tasks

The procedure for updating existing, and developing new, policies and agreements should be consistent. All documents should:

- be dated, numbered and, reference other relevant documents; forms, as appropriate, should be appended and contain consistent information on the same topics
- have fixed terms identified, document procedures for review and renewal at the end of the terms, and how it applies in the interim if the review date should be missed; for agreements, negotiating and conflict resolution procedures are needed
- detail accountability requirements / procedures of the agreement holder to the municipality
- include cross-references to other, related policies and forms, etc.

All policies and agreements should be reviewed and updated, as required, on a regular basis. Five-year terms are considered appropriate for management/operations and use agreements. Major agreements would be legal documents and so include all relevant clauses. Policies may have longer cycles. Ideally, policies and agreements should be grouped such that:

- their cycles for review and renewal are sequential (e.g., several each year, on a rotating basis)
- related policies and/or agreements are reviewed simultaneously (e.g., review management agreements and related private rental documents together)

Grouping and rotating will help ensure that work involved in reviewing and updating, etc. is more evenly distributed over time by limiting the number of documents to be addressed in any given year. Reviewing and updating all related documentation together will help ensure cross-consistency in content.

Policy development should also occur in open consultation with residents and organized users to promote understanding on the need for policy, to incorporate community values in the resulting directions, and to generate support for implementation.

Section 6.6 below discusses the possibility of a regional approach to facility planning and provision. The Master Plan cannot anticipate the implications this might have on the Town's current policies and practices. In addition to developing policies specifically related to any regional undertakings, there might be a need to review Town-specific policies and practices to align them with those governing a regional partnership. For example, should the participating municipalities decide to coordinate fees structures, all local practices would need to be reviewed and revised - as appropriate - to conform to the regional policy.

Recommendations	 Develop a coordinated cyclical and rotating process for reviewing and updating policies and agreements.
	 Ensure all documentation is dated, terms are identified, and related policies and agreements are cross-referenced.
	 Develop policy in consultation with the community.
	 Regional service initiatives may require reviewing Town-specific policies and practices to align them with new policies governing a regional partnership.

Figure 6-6: Updating policies and agreements recommendations

6.6 Regional Collaboration in Service Planning and Provision

As discussed elsewhere in the Master Plan, the Town of Orangeville now serves a regional market with many of its parks and recreation services. Moreover, as the population in Dufferin County increases in upcoming years, the Town's role as a regional serving centre will also grow. Notwithstanding the need to consider Town-specific needs for parks and recreation services, this discussion focuses on regional collaboration in service planning and provision where it is appropriate to do so. It considers facilities and programs separately, and looks at collaborative opportunities and approaches, and the Town's role in a regional partnership.

Facilities

Opportunities for Collaboration in Facility Provision

The Town of Mono 2018 Parkland Needs Study refers to Orangeville as a key provider of recreation services to its residents. The Town of Erin's 2019 Parks, Recreation and Culture Master Plan noted Orangeville first among several communities to which 53% (187 survey respondents) of residents travel to use aquatic facilities (p. 57). The Parks Plan contains the following recommendation: "Through discussions with neighbouring municipal pool providers, explore opportunities to better facilitate access for Erin residents to utilize nearby indoor aquatic facilities. This could be done through a variety of means, including negotiating a 'preferred' rate for Erin residents, provision of transportation services to facilities, among others" (p. 58).

This Master Plan looks to better align facility provision with the Town's capacity to both provide existing services and diversify recreation opportunities for its residents while being fiscally accountable. Although current facility-use levels include non-residents, the capacity for the Town to continue accommodating use related to regional population growth will be increasingly limited. Upon consolidation of all pool use at Alder Street Recreation Centre, for example, aquatic facilities in Orangeville will be close to capacity and local population growth will also need to be accommodated. At some point, therefore, it may be necessary to defer non-resident use until residents have ample time to register for aquatic programs. Worst case, there would be no space for non-residents in programs after resident registration.

Realistically, however, individual municipalities in the regional market around Orangeville will not be in a position to develop the major recreation facilities that will be needed. This presents an opportunity to take a regionally collaborative approach to service provision. Municipalities in the region are already familiar with collaborative facility provision and use. As noted elsewhere in the Plan, both Amaranth and East Garafraxa formally contribute to the Grand Valley Community Centre, and Amaranth contributes to Centre Dufferin Recreation Complex in Shelburne. In return, their residents are provided with access to services that is comparable to those who live in the municipalities.

The facilities discussion estimated a total regional market population of about 86,500 by the end of the Master Plan's term, of which 50,000 will live in municipalities surrounding Orangeville. This figure was based on totaling the 2031 populations of municipalities located north and west of Orangeville within roughly a 30-minute drive of Town (see Figure 2-1 in section 2). Further, by about 2031, Orangeville will have achieved its projected build-out population of 36,490. Additional demand for services past 2030, therefore, will be largely generated by growth in the surrounding area. Available information from other local plans and municipal websites suggests that, viewed individually, limited demand is anticipated for new facilities in surrounding communities. Cursory estimates in this Plan, however, indicate demand for additional recreation facilities if future population growth is viewed collectively. While confirming actual demand for facilities will require considerably more work over time, it is anticipated that population growth alone will generate some level of need. Any collaborative initiatives would need to be supported by formal joint development and/ or use agreements, depending the cost sharing method selected.

Approach to Collaborative Facility Planning

Facility Hierarchy

At a high level, it will be necessary to determine the types of facilities that should be deemed regional-serving and those that should be designated local-serving. Those in the former category would comprise major facilities such as indoor or outdoor sports/recreation complexes and, consequently their numbers would be limited to that required to serve the population of the entire regional market. Localserving facilities would be duplicated within each municipality, largely to serve its own population.

For some facilities, distinguishing between regional and local is relatively simple. Based on the potential to support from a use perspective, and to finance from both capital and operational perspectives, it is reasonable to assign facilities such as indoor aquatic centres to the regional category. Conversely, as individual facilities, ball diamonds and soccer fields for community play can reasonably be categorized as local.

Where the distinction becomes less clear, however, is in situations where facilities could 'straddle the line' between regional and local serving. This could occur, for example, in instances where the choice between natural turf or artificial turf fields is an option, or where co-locating a number of fields in a sports complex rather than in dispersed locations is a possibility. To some extent, however, the hierarchy can be developed as part of the planning process. If, for example, two municipalities in the region have established or anticipate the need for an arena, twinning two existing facilities or building a separate twinpad arena emerge as options to consider in the early stages of collaboration. At the same time, this requires coordination in determining the long-term need for facilities. This is particularly relevant for facilities like playing fields, to be able to consider joint complexes.

Assuming the number of needed facilities by type is established, examples of indicators that can be used to allocate facilities to a regional or local category in planning for their provision include:

- possible facility configuration(s)
- population base needed to support
- municipal capacity to provide the facility alone
- availability of municipal land
- land acquisition costs
- capital costs to build
- annual operating costs
- annual operating deficit
- efficiencies to be realized in joint provision
- contributions to costs of potential partners

As noted above, some facilities will clearly fall into one or the other category on the basis of indicator findings. For others, the determination may be the resulting balance of indicators in both categories. Once a regionallocal facility determination is made, other factors can be considered for those that are to be regional serving.

Facility Distribution

If municipal boundaries are overlooked and the regional market is viewed as a whole, it may be reasonable to consider distributing facilities throughout the larger geographic area. As noted elsewhere in the Master Plan, inter-municipal travel in both directions to use facilities is expected to continue. Individual municipalities, therefore, will provide both their own residents, and those of other communities, with certain facilities. Facility distribution can reflect this factor and, by doing so, improve equity of access. It can also be used to better align local needs with facility provision. Consultation for the Master Plan, for example, did not reveal community interest in providing a cricket pitch in Orangeville. The Town of Shelburne, however, has initiated accommodation for cricket on its sports fields, indicating the potential to consider Shelburne the primary market for these facilities. Consequently, it could be the location for any future development of cricket fields for the region.

Facility Location

Again, if municipal boundaries are not considered, the location of facilities within the regional market to optimize access might favour sites in municipalities other than Orangeville. Moreover, given the Town's land constraints, providing a large regional serving facility may preclude an Orangeville location.

Town of Orangeville's Role in a Collaborative Model

As the existing primary provider of regional services, with a formal recreation division, it is reasonable for the Town to take the lead in developing a collaborative approach to facility planning and provision. Approaching other area municipalities to gauge their interest in regional initiatives is the first step. While ad hoc discussions of this nature are occurring now, the Town should extend a formal 'invite' to all area municipalities to begin the process of creating, and committing to, a standing collaborative model for facility provision. Outreach to potential municipal partners and facilitating the process of 'modelbuilding' would require an internal strategy and dedicated staff time to ensure it happens. Moreover, an agreed upon approach will require ongoing staff resources to ensure it is implemented in a way that realizes its purpose.

One of the key reasons for considering a regional approach to facility provision is to leverage potential fiscal efficiencies by working together. For this reason, the decision to build and operate new facilities should be firmly based on actual need among all partner municipalities. This will require a single, coordinated approach to monitoring facility use and tracking unmet demand. Soccer fields are used to illustrate the need to differentiate between uses by type as well as age group, and the types of information that should be regularly collected. Designing the data collection process and tools would occur collaboratively, as would evaluating the outcomes of monitoring on facility

planning and development. Ongoing data collection would be a staff function, with each municipality assigning the task internally for input to a shared platform.

Annual input from organized facility users would supplement the 'hard' data and provide qualitative information that cannot be captured in the monitoring process (e.g. facility improvement/maintenance concerns, interests in scheduling changes, etc.). This process would also permit potential new user groups to initiate scheduled use. Staff would facilitate these sessions and integrate confirmed needs in facility use and provision planning. Working with facility users collectively would help streamline this process. Consultation with user groups for the Master Plan revealed interest in reinstating a sports council in Orangeville to act as the representative of all members in working with the Town. Whether a comparable region-wide body can be effective, or work with groups in other partner municipalities is best done separately, is something to consider. Too many groups could make the process unwieldy. Consulting with region-wide umbrella groups representing different facility users is a possible option to dealing with all groups simultaneously. Annual input from field users in all municipalities, for example, could occur collectively in the winter to plan for the upcoming spring/summer, while the planning session(s) for arena ice and floor users would occur in the summer.

The regional response to facility needs would be the subject of joint municipal planning activities based on relevant indicators (as suggested above), and approaches to cost

sharing. The basis for cost sharing would be part of the model's framework. While a single approach to cost sharing would be the simplest, the best arrangement might vary depending on the initiative. The selected formula would be documented in joint provision agreements. Examples of the basis for cost sharing might be: per capita contribution based on municipal population; percentage contribution based on proportion of total regional population; proportion of use by residents. Regardless of the method chosen, the relative shares of participating municipalities will likely change over time. Contributions based on share of population would likely be the easiest to set with periodic adjustments and would provide the most stability in terms of finance. The proportion shares might apply to all aspects of costs. If, for example, six municipalities were to share equally in providing a twin pad arena their shares of capital and operating costs, as well as hours of use for programming/group access, would be one-sixth each. Prime and non-prime time would be shared on the same basis. Sharing costs based on use levels would vary annually and would either need to be made after the operating year or, if before, have a mechanism for over/under payment adjustments. Fluctuating contributions are also unreliable in terms of budget planning. A process for addressing unforeseen budget priorities in individual partner municipalities that might detract from annual commitments to facility provision/operations would also be required.

Ideally, fees would be consistent across all similar facilities in each partner municipality

and would be based on a common fee setting formula. At the same time, this may be difficult to implement, particularly if facilities are not directly comparable. A key objective in a collective approach should be to eliminate surcharges for non-residents users of facilities in all partner municipalities - either as groups or individuals. The Town currently charges a 20% non-resident fee for all programs and facility/activity passes, and all facility rentals. Cost sharing at the municipal level would eliminate need to charge individual users or user groups a premium to use facilities in communities other than their own.

Policies and agreements to govern the partnership, as well as ongoing facility planning, use, and operating functions, would need to be prepared and adopted, including designated review cycles and conflict resolution procedures. In all of these activities, the Town is in the best position to take a leadership role and would need to commit staff resources to this work.

The potential benefits of reinstituting a Townbased sports council are discussed in Section 6.7. Depending on the extent to which regional planning occurs, it may be desirable for all communities involved to create a regional sports council to replace local bodies. The Northumberland Sports Council (http://www. northumberlandsportscouncil.ca) is an example of a regional-serving organization. From a practical perspective, a regional council may better represent patterns of membership/ participation and facility use, particularly if Orangeville-based groups increasingly draw from other area municipalities and use facilities outside the Town.

Programs

Opportunities for Collaboration in Program Provision

As mentioned previously, it is anticipated that population growth alone (in and around Orangeville) will generate a greater need for recreation services, including formal and informal programs. As the primary - and in certain cases only - program provider in the regional market, opportunities may exist for interested municipalities to leverage Orangeville's support in developing and delivering local services.

In addition to partnering with neighbouring municipalities and Dufferin County, there are other regional agencies, organizations, and commercial facilities that may be interested in collaborative programming with Orangeville. Potential partners include:

- Special Olympics Ontario: the Special Olympics Dufferin County Chapter currently uses Orangeville facilities
- The Teen Ranch in Caledon: Teen Ranch is a Christian not-for-profit that offers non-denominational programming (open to all faiths). Their facilities include a horse ranch, ice arena (home to Dufferin Peel Skating Club), trails, sports field, bunk houses and dining hall
- Orangeville Agricultural Centre: this facility in Mono is used for events, tradeshows, festivals etc.
- Athlete Institute: This facility is located in Mono and provides a field house with

NBA regulation nets, fitness training centre, domed artificial turf, bunk house and dining hall, outdoor basketball courts and soccer field.

 Dufferin County Cultural Resource Circle (DCCRC): The DCCRC is an indigenousled not-for-profit organization dedicated to the restoration and revival of traditional Indigenous Culture in the Dufferin County area, through community building events, educational workshops and spiritual gathering

Program provision depends on available facilities, parks and amenities. Planning around program expansion, therefore, will necessarily involve the nature and capacity of these assets in each municipality. In some areas (e.g., indoor aquatics) area residents will likely continue to travel to Orangeville where facilities are available. In other program areas, however, regional residents - including those from Orangeville - could travel to other communities where the Town would provide (either directly or by facilitating other agencies/volunteer groups' efforts) services for local and regional residents.

Approach to Collaborative Program Planning

Orangeville can collaborate with other municipalities to provide programs both in Orangeville, and in the respective municipalities. In the first case, participants travel to Orangeville to attend programs (and paying a non-resident surcharge to enroll). Demand for these programs by non-residents is captured through enrollment numbers, waitlists, and attendance.

For programs located in other municipalities, Orangeville can take on administration, staffing, training, and program delivery, but the programs take place in the respective municipalities. This would only work where necessary facilities exist and, as this would be a new service, data on demand for various types of programs would need to be collected, as described above in section 6.6.1. Day camp is an option that can be used as an example of how this arrangement might look:

- Orangeville and partnering municipalities would meet to establish camp locations, demand, capacity, and staffing needs
- registration would be centralized through Orangeville's camp registration system
- Orangeville, which is High 5 Certified, would be responsible for staff recruitment and training
- Orangeville would be responsible for all administrative and operational aspects of camp delivery

 partnering municipalities would provide for example, the facilities/space, maintenance of the facilities/space, and marketing/promotion of the camp

Planning for regional programs would include several general tasks that align with annual budget planning:

- Verifying community service needs/ demands
- Determining which of these can be addressed
- Detailing the service response by area (parks, trails, facilities, programs, and/or delivery)
- Determining the service delivery method and organizations to share in provision
- Developing budgets to support the action(s)

Town of Orangeville's Role in Collaborative Model

As with facilities, it is reasonable for the Town to take the lead in collaborative program planning and provision. Its role would include the following activities, to be assigned to Town staff:

 formally approaching area municipalities and other potential partners to gauge their interest in regional programming initiatives

- in consultation with partners, developing a model for ongoing program planning and delivery
- taking responsibility for overseeing the collection of and analyzing, data relevant to planning and evaluation
- developing (in consultation with partners) policies and agreements to govern partnerships

	 Although current use levels of Orangeville facilities include non-residents, the capacity for the Town to continue accommodating use related to regional population growth will be increasingly limited.
lary	 At the same time, individual municipalities in the regional market will not be in a position to develop the major recreation facilities that will be needed. Where demand for regional serving facilities is confirmed, this presents an opportunity to take a collaborative approach to provision.
Summary	 Similarly, program demand could be supported by a collaborative approach to provision, involving the Town, other area municipalities, and other service providers such as the County and not-for-profit/volunteer organizations.
	 As the primary recreation services provider in the area, it is reasonable for the Town of Orangeville to take the lead in extend a formal 'invite' to all area municipalities to begin the process of creating, and committing to, standing collaborative models for facility and program provision and facilitating their implementation over time.
	 Develop an internal strategy with dedicated staff time for developing standing collaborative models for facility and program provision and implementing them on an ongoing basis.
suc	 Formally investigate the interest of municipalities in the regional market in creating, and committing to, a collaborative approach.
ndatio	 With interested municipalities, collectively design and implement a workable model and process for ongoing collaborative facility planning.
Recommendations	 With interested municipalities, collectively design and implement a workable model and process for ongoing collaborative program provision, including ongoing data collection on participant needs and interests, and establishing guiding policies and agreements.
Rec	 Consider establishing a single regional sports council to align with the regional model for facility provision.
	 Activate the models as part of operating procedures to establish facility and programming needs and, as required, to jointly develop and operate facilities and programs.

Figure 6-7: Regional collaboration in service planning and provision summary and recommendations

6.7 Human Resources

Municipal Staff

There are a number of tasks recommended in the Master Plan that will generate additional work for staff. The following summarizes areas where assigning staff will need to occur to implement recommendations:

- Facility recommendations: The Master Plan contains a number of major facility recommendations that will require staff time to implement. Facility redevelopment at Alder Recreation Centre, followed by changes at Tony Rose, will comprise considerable work in planning, executing and managing the work of outside consultants and contractors, while continuing to operate programs though the transition. Feasibility studies/business plans are also recommended for major facility proposals, which will also require administration. Studies that are pursued collaboratively will require staff time to prepare and execute joint RFPs in consultation with participating municipalities.
- Park and trail expansion and maintenance: The parks section contains recommendations regarding expanding park features, and improved maintenance of sport fields and trails, which will require additional staff time.
- Service planning, monitoring and evaluation: This is an ongoing process that currently occurs but will require

review, optimization, and expansion if a regional approach to service planning is to be instituted. It will initially require confirmation of existing/addition of new tools to be used and the day-to-day tasks that will be involved in information collection and application. Once the specifics regarding tools and methods are in place, information collection and evaluation will be an ongoing process. Ideally, a dedicated ongoing research function on trends and promising practices will be part of this process to anticipate/consider needs for new interests/increasing diversity.

Working with non-Town service providers: The Town currently works with volunteer sports groups to meet their facility needs via its allocation policy and day-to-day scheduling activities. It also engages other community partners to provide recreation programs to residents. This will become a larger task in view of efforts to grow Physical Activity (PA) and Non-sport/PA program areas, and to undertake regional collaboration in service provision. In developing more programs/services in the area of PA and non-sport/PA, the Town will be required to expand existing or establish new partnerships, recruit new instructors, etc. and facilitate access to indoor/ outdoor space, equipment and other types of support. New services will also need to be integrated into service planning, monitoring and evaluation practices. As the lead in developing a

regional approach to service provision, the Town will be responsible for engaging with each of the 'partner' municipalities and its local program/ activity providers to initiate and maintain a workable arrangement.

 Policies and agreements: This work will require time and effort in terms of review/updating existing and developing new policy - both internally and in consultation with external stakeholders. Agreements, and particularly those related to joint party collaborations, will require time to negotiate and finalize (including working with municipal legal and financial staff).

Over the long-term, the Town may determine additional staff is required to carry on these tasks (and may seek to share these costs with other municipalities in terms of any collaborative work). Initially, however, there may be opportunities to redeploy current staff to initiate this work, particularly if it is introduced in phases. Current programming areas that are/ will continue to be significant revenue streams for the Town should be provided sufficient departmental staffing to support their growth. Programs/services in other areas should - at least in the short-term - be supported primarily through facilitation and partnerships. This work is part of the current responsibilities of staff in Community Services. The following section discusses a more formal role for the volunteer sector in program/service provision.

Community Volunteers

Sports

Town-based volunteer sports groups that participated in the consultation program for the Master Plan expressed interest in reinstating a sports council to facilitate communication between groups and the Town, and to provide collective representation at the municipal level.

While the specific functions of individual sports councils may vary, Brantford Sports Council's (http://brantfordsportscouncil.ca) mission, vision and goals are generally descriptive of their purpose.

Mission: The Brantford Sports Council is a collaboration of sport organizations that work cooperatively to provide a collective voice for the ongoing education and promotion of the benefits of sport in our community.

Vision: To advocate for local sports organizations and to improve the delivery of sports in our community.

Goals:

- Celebrate the sport achievements of local athletes, teams and the value of volunteers
- Develop partnerships throughout the community that contribute to the betterment of sport and recreation in Brantford.
- Advocate for equitable sport opportunities and facility development.

- Provide opportunities for integrated program development.
- Work towards communication and co-operation among individuals, organizations and sectors.
- Develop opportunities for networking, mentoring and leadership development in the sport and recreation community.
- Work towards maximizing resources, while eliminating duplication.
- Continue to work with Tourism and Parks & Recreation on sports related issues.
- Undertake an ongoing review relating to municipal venues in conjunction with our members.
- Advocate for Fair Play and Sportsmanship in all sports.

In addition to the work involved in furthering these types of goals, there are other functions identified in the Master Plan in which the Town and a sports council could collaborate to facilitate implementation. A key area would be working together to gather the data/information necessary for monitoring and evaluating facility use, with the intent of creating a seamless process for doing so annually. Ideally, the facility allocation process would also be simplified, and this would allow both the Town and sports council more time to address other issues/topics of interest. In the user group survey, about 1/3 of those that responded reported need for municipal assistance, particularly with upgrading/ improving advertising and promotion, and communicating with the Town. In the focus group with sports organizations, it was indicated that: on-line communications (e.g., Town website, Facebook) require improvements; an online platform to submit parks and facilities maintenance requests is needed.

In terms of financing the provision of new facilities, almost half the groups responding to the survey supported assisting the Town with fundraising for new facilities. Slightly smaller proportions disagreed with the other options of paying higher user fees and contributing to capital costs for new facilities. At the focus group, participants indicated their membership base would push back if fundraising efforts were increased, considering current fees to participate, the extent of fundraising they currently support, and high taxes in Orangeville. Some groups have contributed to, or are willing to contribute to, the provision of facilities/amenities for their programs, with the Town taking the lead in project implementation. Participants noted that the availability of facilities to host competitions and tournaments (e.g., swim, soccer, lacrosse) would allow for significant revenue generation, all or some of which could be directed to recreation services. Accessing grants through groups and instituting other revenue generating practices such as skate and helmet rentals, expanded advertising sales, etc. were also suggested by the groups.

All of the issues/topics noted by user groups are areas for further investigation that could be jointly addressed by the Town and a sports council to arrive at plans on how to improve services while limiting additional expenditures by the groups and their memberships.

Arts

The Town of Orangeville is a member of the Dufferin Arts Council, which takes a regional approach to supporting and promoting arts and culture. This structure is in keeping with the facilities discussion on the potential to develop a regional service cultural centre. At the same time, the Cultural Plan Task Force is responsible for local program/service development in the areas of arts, culture and heritage including: monitoring and regularly evaluating all plans and policies which are expected to have an impact on the cultural life of the community; monitoring the strategic directions in the Cultural Plan and advise Council on the progress of these objectives through an Annual Report. This work will continue to help build local community programming, as well as visitor-related events and festivals, in Orangeville. The direction the Town takes in potentially developing a cultural centre will determine the scope of involvement of local versus regional bodies.

Summary	 In addition to ensuring sufficient staff resources to support continued growth in existing areas of programming, the Master Plan's recommendations will require the Town to commit staff to additional work in a number of areas to support Town-based recommendations as well as regional planning initiatives.
	 In the long-term, the Town may determine additional staff is required to carry on these tasks (and may seek to share these costs with other municipalities in terms of any collaborative work).
	 In the short-term, there may be opportunities to redeploy current staff to initiate this work, particularly if it is introduced in phases and it is supported primarily through facilitation and partnerships. This work is part of the current responsibilities of staff in Community Services.
	 Town-based volunteer sports groups that participated in the consultation program for the Master Plan expressed interest in reinstating a sports council, which would provide an opportunity to more formally engage providers in assisting the Town with service provision.
	 Program and service development of arts, culture and heritage are supported by the Dufferin Arts Council and the Town's Cultural Plan Task Force. The scope of local or regional involvement in future cultural facilities will depend on the option chosen at the outset of the study process.
Recommendations	 Recognizing the need to continue growing existing programs/services, formulate work plan to implement Master Plan recommendations, and assign tasks to staff according to their sequencing.
	- Reinstitute Town-based Sports Council as a collaborative municipal-community working group.
	 As appropriate, the Town's Culture Plan Task Force should work with Dufferin Arts Council in planning/developing a cultural centre.
Re	

Figure 6-8: Regional collaboration in service planning and provision summary and recommendations

Implementation





7.0 Implementation

7.1 Introduction

The implementation strategy for the Recreation and Parks Master Plan organizes the plan's 142 recommendations into the following six groups:

- Community Programs (24)
- Parks (36)
- Recreation Hubs (15)
- Events and Tourism (12)
- Collaboration (24)
- Administration (31)

A complete list for all 142 recommendations is provided in Figure 7.5 at the end of this section. For a more complete explanation of each recommendation, please refer to the corresponding analyses in the preceding sections.

Of these 142 recommendations, 83 of these can be considered Operations/Administration

/Strategy based. These recommendations can for the most part be undertaken by staff by using existing resources. In some cases, however, the Town may choose to hire outside specialists (e.g., complex policy development) to support internal work. These initiatives can start in the short term and be implemented throughout the duration of the plan. These recommendations are in Table 7-1.

Of the remaining 59 recommendations, these are organized into 16 projects (Table 7-2):

- 1. Accessibility/AODA improvements
- 2. Parks Maintenance
- 3. Alder Street and Tony Rose Recreation Centre
- 4. New Off-Leash Dog Parks
- 5. Park Programming
- 6. Ball Field Supply Improvements
- 7. Playing Field Supply Improvements

- 8. Rotary / Idyllwilde Park Improvements
- 9. Downtown Festival Precinct
- 10. Rebecca Hills Park Improvements
- 11. Myr Morrow Park Improvements
- 12. Lions Park Improvements
- 13. Stormwater Management Ponds as Parks
- 14. Naturalization
- 15. Edible Gardens/Fruit Trees
- 16. Cultural Facilities

Each of these projects have either planning/ design costs, capital costs or both associated with them. An estimated budget value has been applied to each task. This information is provided in Table 7-3.

Со	Community Programs (24)				
1	CP1	Monitor enrollment and wait lists to identify increases in demand for new/more 'parent and tot' programs.			
2	CP2	Consider adding time slots for popular preschool classes.			
3	CP3	Expand non-sport and sport preschool programs, with a particular emphasis on non-sport programs.			
4	CP4	Aim to align preschool program timing with adult programs on the weekend and evenings after 6:00 pm.			
5	CP5	Consult with teens (surveys, focus groups, creating a youth committee etc.) before developing teen-oriented programming and spaces.			
6	CP6	Partner with school boards in consultation and engagement activities directed to teens.			
7	CP7	Offer programs or volunteer opportunities to teens where they can build their resume or obtain high school volunteer hours.			
8	CP8	Expand teen non-sport and sport programming at the introductory levels.			
9	CP9	Evaluate options to incentivize lifeguarding/instructing positions.			
10	CP10	Expand targeted aquatics recruitment efforts beyond students.			
11	CP11	Expand children's programming at the introductory level in sports, physical games and activities, etc.			
12	CP12	Look for opportunities to develop new, or move existing, programs to outdoor locations for all ages.			
13	CP13	Improve branding and advertisement of adult programs, and include encouraging and inclusive messaging.			
14	CP14	When implementing a new adult program, pilot it as a registered program as opposed to drop-in to assist in evaluating success.			
15	CP15	Expand both sport and non-sport weekend programming for adults.			
16	CP16	Attempt to align children's programming times with adult programs to facilitate participation of adults with children.			
17	CP17	Expand non-sport programming for adults.			
18	CP18	Pilot new adult programs using short-duration workshop-style lessons.			

Table 7-1: Summary list of all 83 Operations/ Administration / Strategy Recommendations

Сог	nmuni	ty Programs (24)
19	CP19	The Town should partner with the Seniors Centre to support seniors programming, using available space in Town facilities and administered and organized by the Seniors Centre.
20	CP20	Continue to provide aquafit classes and facilitate participation by making necessary changes to program schedules/facilities to improve age-friendliness.
21	CP21	Ensure that "family/all-ages" events and programs are accessible and inclusive of seniors.
22	CP22	Expand sport and non-sport programming for families/all-ages.
23	CP23	Train staff and/or hire specialists to develop and implement programs that are suitable for different ages and different abilities to maximize the success of family/ all-ages programs.
24	CP24	Pilot new non-sport programming (particularly for adults, seniors, and family/all- ages) using a short duration model.
Par	ks (9)	
25	P1	Meet minimum AODA accessibility standards for all new Town parks and major park renovations.
26	P5	Protect mature trees when possible when upgrading and maintaining existing parks.
27	P6	Continue to work towards Municipal Tree Canopy target of 40%.
28	P8	Support the planting of fruit and nut trees on municipal land by community groups.
29	Р9	Investigate the suitability of developing community gardens at Alder and Tony Rose to facilitate food-related programs.
30	P10	Work with Sustainable Orangeville, the Orangeville Food Bank, and Dufferin County to expand community gardens in Orangeville.
31	P11	Work with programming staff to assess the suitability of parks for hosting outdoor programs.
32	P33	Monitor use and confirm unmet demand for field time to add a second artificial turf field.
33	P36	Monitor use and track unmet demand for court time on both tennis and pickleball courts, for possible additions to supply post-2030.

 Table 7-1: Summary list of all 83 Operations/ Administration / Strategy Recommendations
 continued

Recr	eatic	on Hubs (1)
34	R1	Community recreation hubs should be the basis for facility distribution in the Town, and co-locate indoor and outdoor facilities in primary and secondary hubs.
35	R9	Monitor use and confirm unmet demand for pool time.
36	R10	Monitor use and confirm unmet demand for ice and floor time at all pads.
Even	nts ar	nd Tourism (5)
37	E1	Continue to work with the Dufferin County, and neighbouring municipalities to strategize, plan, and offer visitor-directed events.
38	E2	The Town should take the lead in determining, along with the Dufferin County, Orangeville's tourism objectives with relevant public agencies, local volunteer groups, interested commercial operators, etc.
39	E3	Work with the Town's Economic Development and Culture Division and support efforts to create a variety of visitor packages.
40	E4	Work with the Town's Economic Development and Culture Division to improve/ expand marketing of existing Town events.
41	E5	The Town should only provide facilities for elite sports if supported by economic development policy related to sport tourism and confirmation of a market for facilities that will be supported primarily by competitive events.
Colla	abora	ation (18)
42	C1	Continue to actively seek out partnership opportunities with community businesses, organizations, and agencies interested in contributing to recreation programming.
43	C2	The Town should take the lead in pursuing, formalizing, and managing programming partnerships.
44	C3	Expand program evaluation and development practices to include focus groups with target populations (e.g. newcomers, low-income residents, at-risk residents, girls and women, teens, people with special needs etc.).
45	C4	Actively pursue partnership opportunities with community organizations and businesses to develop and implement non-sport programming.
46	C5	Consider the potential to establish agreements with relevant school boards for access to indoor amenities to support programs at adjacent park sites.
47	C6	Approach sports groups and relevant school boards to develop partnerships for joint maintenance of selected fields and diamonds.

 Table 7-1: Summary list of all 83 Operations/ Administration / Strategy Recommendations
 continued

Collaboration (18)				
48	C7	Collaborate with community groups and service clubs that wish to make contributions to park improvements, and take the lead in these initiatives.		
49	C8	Approach the Orangeville Food Bank, Dufferin County and interested community groups to partner in expanding community gardens, edible gardens, fruit/nut tree cultivation, naturalization and tree planting initiatives.		
50	C11	Reinstitute Town-based Sports Council as a collaborative municipal-community working group.		
51	C12	The Town of Orangeville should initiate discussions with all municipalities in the regional market to develop a collaborative approach to joint facility planning and provision, where appropriate and feasible.		
52	C13	The Town should consider approaching other municipalities in the regional market to jointly prepare a feasibility study for developing a regional-serving arts and cultural centre.		
53	C14	The Town of Orangeville should initiate discussions with all municipalities in the regional market to identify interest in indoor and outdoor joint community hub options and in commissioning detailed feasibility studies for these.		
54	C15	The 2015 Parks Master Plan recommendations with respect to securing a joint venture and preparing a business case should be the basis of the Town's decision to consider participating in a regional-serving field complex.		
55	C16	Formally investigate the interest of municipalities in the regional market in creating, and committing to, a collaborative approach.		
56	C17	With interested municipalities, collectively design and implement a workable model and process for ongoing collaborative facility planning.		
57	C18	With interested municipalities, collectively design and implement a workable model and process for ongoing collaborative program provision, including ongoing data collection on participant needs and interests, and establishing guiding policies and agreements		
58	C19	Consider establishing a single regional sports council to align with the regional model for facility provision.		
59	C20	Activate the models as part of operating procedures to establish facility and programming needs and, as required, to jointly develop and operate facilities and programs.		

Table 7-1: Summary list of all 83 Operations/ Administration / Strategy Recommendations continued

Administration (23)

- 60 A2 Consider new methods, including social media, for receiving park maintenance comments and complaints that will capture more detailed information, and relay the information more quickly to maintenance staff.
- 61 A3 Work with community partners as well as other Town Departments to identify and mitigate barriers to affordability.
- 62 A4 Invest in specialized inclusivity training for staff.
- 63 A5 Work with marketing to develop inclusive marketing materials and signage for programs and recreation facilities.
- 64 A6 Recognizing the need to continue growing existing programs/services, formulate work plan to implement Master Plan recommendations, and assign tasks to staff according to their sequencing.
- 65 A7 Develop a formal park volunteer program for individuals and community groups.
- 66 A8 Update the Parkland Dedication By-law or replace with a new policy for the collection of Community Benefits, and include stipulations for the inclusion/exclusion of stormwater management ponds in parks in the calculations of community benefits.
- 67 A9 Update the Community Matching Fund Parks Improvement Program to accommodate a broader range of projects, including projects related to sports fields, projects on non-municipal land that are for public use and enjoyment, and projects that include ongoing partnerships.
- 69 A10 Update the Commemorations Policy to add further details on types of acceptable amenities, and approval criteria.
- 70 A11 Update the Land Sale and Purchase Policy to include considerations for protecting land required for community services, parks, and recreation.
- 71 A13 Develop a general Park By-law outlining acceptable and prohibited activities in parks.
- 72 A14 Develop a Community Financial Support Policy to receive donations for park amenities.
- 73 A16 Develop an overarching policy that defines the meaning of community parks and recreation and articulates the role of the Town in providing these services.
- 74 A17 Position this policy in relation to others related to providing competitive sports facilities and other relevant municipal departments (e.g., Economic Development and Culture).

Table 7-1: Summary list of all 83 Operations/ Administration / Strategy Recommendations continued

Adr	ninist	ration (23)
75	A18	Review and update existing policies including Registered Minor Sport Groups Fee Reduction Policy; Facility and Venue Allocation Policy.
76	A19	Develop new policies for Events/Festivals; User Fees; Access to Recreation; Community Financial Support.
77	A20	Address additional policy needs as they emerge.
78	A26	Develop a coordinated cyclical and rotating process for reviewing and updating policies and agreements
79	A27	Ensure all documentation is dated, terms are identified, and related policies and agreements are cross-referenced.
80	A28	Develop policy in consultation with the community.
81	A29	Regional service initiatives may require reviewing Town-specific policies and practices to align them with new policies governing a regional partnership.
82	A30	Develop an internal strategy with dedicated staff time, for developing standing collaborative models for facility and program provision and implementing them on an ongoing basis.
83	A31	Lease agreements with organized not-for-profit clubs should be reviewed/renewed to ensure time is provided for non-members' casual use and that programming addresses municipal objectives.

Table 7-1: Summary list of all 83 Operations/ Administration / Strategy Recommendations continued

7.2 Cost/Budget

An important consideration in forecasting project implementation is understanding the other initiatives that will also need to be implemented within the same budget period. To help balance costs and ensure project implementation is reasonable from a financial perspective, the proposed forecast balances spending across the Plan's ten-year period. This includes the costs associated with project planning/design and management costs as well as capital/construction costs.

Ongoing (increased) maintenance costs are not factored into this budget. Table 7-2 lists the anticipated soft costs and capital construction costs, where applicable.

Prior to implementation of capital projects, further consultation should be undertaken to address specific issues associated with each project. It is anticipated that each capital project would go through a process of concept design (in consultation with the community), detailed design, contract documents, and tendering. The costs associated with this work are included in the budget numbers below (soft costs). The hard costs are high level estimates which are based on an understanding of the project's requirements at this time. Further consultation and refinement of a design concept will result in a more accurate construction estimate.

Planning (Soft Costs)

These costs are based on a percentage of capital construction costs anywhere from 8% to 20% depending on the size and complexity of the project. This includes but is not limited to planning, consulting design fees, permits and approval fees, and internal costs for staff time and resources.

Capital Construction Costs (Hard Costs)

These costs are an estimate only, based on the description/programming described earlier in the plan. Therefore, the numbers provided here should be used for preliminary planning and budgeting purposes only, and should be reviewed and refined once further investigative work is completed. Actual costs will be influenced by community-based decisions on the level of expenditure to be made. High, medium or low expenditures can result for the same project, depending on selections made in design, construction, furnishings, equipment, finishes, etc. For the purposes of the Plan, we have assumed a medium level of expenditure. It is also important to note that there may be some cost savings and efficiencies found by consolidating multiple smaller recommendations/projects into one larger initiative.

Capital

Total

Project Description	Planning	Capital	lotal
Accessibility / AODA Improveme	ents		
Develop a strategy and begin to implement improvements to existing parks to achieve AODA compliance by the end of the term of this Plan (2030).	\$50,000	\$800,000	\$850,000
otal Accessibility / AODA Improvements	\$50,000	\$800,000.	\$850,000
Park Maintenance			
Hire at least one more full-time parks maintenance staff person to support implementation of parks and trails maintenance requirements identified in the Master Plan and other related plans and policies.			\$60,000
			\$60,000
	Develop a strategy and begin to implement improvements to existing parks to achieve AODA compliance by the end of the term of this Plan (2030). Total Accessibility / AODA Improvements Park Maintenance Hire at least one more full-time parks maintenance staff person to support implementation of parks and trails maintenance requirements identified in the Master Plan and other related plans and policies.	Accessibility / AODA Improvements Develop a strategy and begin to \$50,000 implement improvements to existing parks to achieve AODA compliance by parks to achieve AODA compliance by the end of the term of this Plan (2030). otal Accessibility / AODA Improvements \$50,000 Park Maintenance \$50,000 Hire at least one more full-time parks source for the term of parks and trails maintenance requirements identified in the Master Plan and other related	Accessibility / AODA Improvements Develop a strategy and begin to implement improvements to existing parks to achieve AODA compliance by the end of the term of this Plan (2030). \$50,000 \$800,000. otal Accessibility / AODA Improvements \$50,000 \$800,000. Park Maintenance Hire at least one more full-time parks maintenance staff person to support implementation of parks and trails maintenance requirements identified in the Master Plan and other related plans and policies.

Planning

3 Alder Street & Tony Rose Recreation Centre

Project Description

ш

- R2 The redevelopment of Alder Street Recreation Centre and Tony Rose Sports Centre should occur in phases to minimize disruption to service provision as changes are implemented
- R3 Add the two new pads to Alder \$3,000,000 \$19,000,000 \$22,000,000 Street Recreation Centre and keep the existing four pads operating until use at Tony Rose can be relocated and redistributed to the Alder Street pads. When designing the new arena at Alder Street consult with organized users at Tony Rose to optimize replacement facilities and amenities for both floor and ice uses.

Table 7-2: Project Costs by Recommendation

#	Project Description	Planning	Capital	Total
R4	Expand the existing 6-lane lap pool at Alder Street Recreation Centre to an 8-lane facility. Remove the waterslide and reconfigure/expand this area to retain the existing leisure tank, and accommodate the therapy pool and aquatic play area. When designing the new aquatic facilities consult with organized users to optimize potential use of the new lane pool.	\$450,000	\$3,000,000	\$3,450,000
R5	Consolidate the main and branch libraries on the ground floor of the proposed redeveloped Alder Recreation Centre, to comprise between 14,000 and 16,000 square feet including program space. The reconfiguration of Humber College space in terms of the type and design of spaces and their intended use(s) should coordinate and reflect the different programming objectives of the Town and the Library.	\$850,000	\$6,500,000	\$7,350,000
R6	Incorporate the provision of arts and culture of Alder Recreation Centre, coordinating development.	•		
R11	Assess feasibility of repurposing A Rink to indoor fieldhouse/gym. Upon complete transfer of use and full operation of Alder Street, redevelop the Tony Rose Centre. This will include removing the pool and B Rink, and the possible addition of arts programming space.	\$50,000		\$50,000
R7	Remove B Rink at Tony Rose Memorial Sports Centre.		\$250,000	\$250,000
R8	Remove the 6-lane pool from the Tony Rose Memorial Sports Complex.	\$15,000	\$100,0000	\$115,000
	Total	\$4,365,000	\$28,850,000	\$33,215,000

#	Project Description	Planning	Capital	Total
4	New Off-Leash Dog Parks			
P20	Undertake a comprehensive study and community consultation to determine the need for, and location of, a second off-leash dog park.	\$60,000		\$60,000
C10	Include the Orangeville and Area Dog (of, a new dog park.	Owners group in a	consultations on, a	and operations
P21	Consider partnering with public and/or have land available for an off-leash dog	1	ers in industrial ar	eas, who may
P22	Consider incorporating dog off leash ar existing parks, including both fenced ar			evitalization of
	Total	\$60,000		\$60,000
5	Park Programming			
P12	If it is determined to be necessary, improve and/or expand park amenities required to support outdoor programming.	\$75,000	\$500,000	\$575,000
P13	Consider introducing mobile play equipment at parks and other locations.	\$15,000	\$100,000	\$115,000

6 Ball Field Supply Improvements

Total Park Programming

A21 An agreement with the OHMBA for advertising rights at Springbrook Park should be put in place, with the understanding that the Association will assist the Town with financing required capital improvements to the facilities they use for their programs at this location.

\$90,000

- C23 Collaborate with OHMBA to confirm costs, and prepare an improvement program and shared financing agreement to implement needed upgrades.
- C24 Monitor use and confirm unmet demand for ball diamond time, and assess potential to add a third diamond to serve Town-generated demand as part of a partnership-based regional field complex.

Table 7-2: Project Costs by Recommendation *continued*

\$600,000

\$690,0000

#	Project Description	Planning	Capital	Total
C25	A regional-serving field complex that p for community use - for soccer and/or la should only be considered in partnersh Recreation Planning Project #3)	acrosse and whe	ther natural or artific	ial turf -
P30	Light large diamond at Springbrook Park, which is the home of the OHMBA and will provide the equivalent of one additional diamond. This initiative should be based on an agreement with the Conseil Scolaire Viamonde guaranteeing the Town continued access to this park through acquisition or a long-term lease covering the lifecycle of capital improvements.		\$750,000	\$750,000
P31	Consider need for batting cages at fields used by minor baseball to free up diamond time.			\$92,000
P32	Anticipate the need for the equivalent of beyond lighting the Springbrook diamo		t diamonds to be pr	ovided
	Total Ball Field Supply improvements		\$750,000	\$842,000

7 Playing Field Supply Improvements

- A24 If the Tony Rose site, Murray's Mountain Park, ODSS, and Princess Elizabeth Public School are jointly developed as a community lacrosse hub, the Town and the UGDSS should proceed on the basis of a joint development and use agreement.
- A25 If access to the football field at Westside Secondary School is needed for community use, or it is redesigned to also accommodate lacrosse, the Town and the UGDSS should enter the appropriate agreements.
- R12Prepare a business case to provide a
seasonally or permanently covered
artificial turf field in Orangeville to
support both lacrosse and soccer,
with an emphasis on the former to
initiate Town-based lacrosse activity.
Repurposing Tony Rose A rink should
provide more indoor time for soccer.\$25,000

#	Project Description	Planning	Capital	Total
R13	Develop an artificial turf lacrosse field as part of a Tony Rose recreation hub, either on the Sports Centre site or in Murray Mountain Park.	\$260,000	\$3,700,000	\$3,960,000
R14	Add a second artificial turf field (upon c which may require a formal agreement v		mand) at the Tony	/ Rose hub,

Total Playing Field Supply Improvements	\$285,000	\$3,700,000	\$3,985,000
-----------------------------------------	-----------	-------------	-------------

8 Rotary / Idyllwilde Park Improvements

- A22 Existing agreements with Le Conseil Scolaire Viamonde, and the Orangeville Tennis Club, should be reviewed and updated as part of facility expansion or improvement plans to ensure municipal capital investment will benefit the Town's community recreation objectives.
- A23 Agreements for the provision of pickleball courts as part of a tennis court expansion will depend on the existence of an organized pickleball group, and the relationship between this group and the tennis club in any shared facility use at the site. An agreement with a pickleball group should be modeled on that recommended for the Tennis Club.

P25	Undertake a full design process including community consultation to assess feasibility of a skate trail throughout Rotary Park.	\$80,000		\$80,000
P24	Upgrade the washrooms, pavilion, and spectator seating to support tournament play at Rotary/Idyllwilde.	\$30,000	\$200,000	\$230,000
P26	Consider lining the existing single tennis court in Idyllwilde Park for pickleball and monitor use.	\$5,000	\$20,000	\$25,000
P27	Upon confirmation of demand for an additional diamond to accommodate adult slo-pitch, provide a new diamond. Consider locating it at Rotary Park.	\$65,000	\$900,000	\$965,000
P28	Consider lighting the diamond in Rotary Park to add the equivalent of a second diamond.		\$750,000	\$750,000
P29	Add two more tennis courts and eight pickleball courts (equivalent footprint to two tennis courts) at Rotary Park.	\$75,000	\$600,000	\$675,000

P34 Institute tennis court monitoring at Rotary Park to establish demand for additional courts.

#	Project Description	Planning	Capital	Total
P35	Assess the condition of the courts at Rotary Park to determine and implement needed upgrades and opportunities to integrate shade and seating on the site. This work should be done in such a way as to anticipate the possible court expansion, if implemented as a separate project.	\$15,000		\$15,000
Tota	al Rotary / Idyllwilde Park Improvements	\$270,000	\$2,470,000	\$2,740,000

10	Downtown Festival Precinct			
P17	Create a new Cenotaph Park on First Avenue, with the cenotaph, Veterans' Memorial, and other artifacts and interpretive features transferred from Alexandra Park.	\$150,000	\$1,000,000	\$1,150,000
P18	Undertake a design process and develop the downtown streetscape, public realm and Broadway median enhancements.	\$240,000	\$3,000,000	\$3,240,000
E6	Develop a plan to transform Alexandra Park into a civic space for hosting gatherings and special events, as part of the Downtown Event Precinct.	\$150,000	\$1,000,000	\$1,150,000
E7	Create a Multi-purpose Event Space on the north half of the municipal parking lot on Broadway, across from Town Hall. The space should have specialty paving that integrates it with the greater precinct plan, and suitable lighting and power connections to host a variety of events. When not hosting events, the space can be used for parking.	\$75,000	\$500,000	\$575,000
E8	Develop the south half of the Multi-purpo	ose Event Space	site as a mixed-u	ise buildina

E8 Develop the south half of the Multi-purpose Event Space site as a mixed-use building with underground parking.

Total Downtown Festival Precinct	\$615,000	\$5,500,000	\$6,115,000

Orangeville Recreation & Parks Master Plan

#	Project Description	Planning	Capital	Total
11	Rebecca Hills Park Improvements	5		
P14	In consultation with neighbourhood residents, redesign and upgrade Rebecca Hills Park.	\$37,500	\$250,000	\$287,500
	Total Rebecca Hills Park Improvements	\$37,500	\$250,000	\$287,500
12	Myr Morrow Park Improvements			
P15	In consultation with neighbourhood residents, and Orangeville Hawks Basketball, upgrade the basketball court and associated amenities at Myr Morrow Park.	\$37,500	\$250,000	\$287,500
	Total Myr Morrow Park Improvements	\$37,500	\$250,000	\$287,500
13	Lions park Improvements			
P16	Undertake a full design process, including community consultation, to assess the suitability of adding new features to Lions Park.	\$75,000	\$500,000	\$575,000
	Total Lions Park Improvements	\$75,000	\$500,000	\$575,000
14	Stormwater Management Ponds	as Parks		
A12	Consider developing a policy and associated design guidelines for integrating stormwater management ponds with parks and trails.			
P19	Explore the possibility of developing one of the stormwater management ponds in the Spencer Ave. and Sandringham Circle area as a park with playground and other suitable amenities.	\$37,500	\$250,000	\$287,500
To	tal Stormwater Management Ponds as Parks	\$37,500	\$250,000	\$287,500

#	Project Description	Planning	Capital	Total
15	Naturalization			
C22	Approach the CVC, Dufferin County and and tree planting initiatives.	community grou	ups to partner in r	naturalization
Ρ3	Implement naturalization grooming practices in parks and open space areas.	\$45,000	\$300,000	\$345,000
P4	Select and implement new sites for naturalization. Site selection and design should be done in consultation with parks maintenance staff and the community.	\$75,000	\$500,000	\$575,000
P23	Plan for a naturalized park in the Humberlands that extends from Hansen Boulevard and County Road 16 in the south, to Ridgewoods Park in the North, with a connection to Kin Family Park/Credit Meadows Elementary School to the east. The park should include a buffer on both sides of the ravine, trails, benches, signage and a playground at minimum.	\$45,000	\$300,000	\$345,000
	Total Naturalization	\$165,000	\$1,100,000	\$1,265,000

16 Edible Gardens/Fruit Trees

- A15 Develop a Fruit/nut Tree Policy and Agreement to direct and support such projects by community groups.
- C9 Put a call out to businesses, institutions, and non-profits in Orangeville interested in partnering in/contributing to community gardens, edible gardens, and fruit/nut trees.
- P7 Pilot edible gardens by replacing \$15,000 \$100,000 \$115,000 already existing Town-owned and maintained annual ornamental gardens with vegetable gardens.

#	Project Description	Planning	Capital	Total
R15	Implement a Town-provided and operated edible garden pilot project and/or additional community garden plots on the southern portion of the Tony Rose site along McCarthy Street.	\$20,000	\$150,000	\$170,000
	Total Edible Gardens/ Fruit Trees	\$35,000	\$250,000	\$285,000

17 Cultural Facilities

E9 Consider optional uses for the vacated main library building including multi-purpose program space, satellite pick-up/drop-off library, and black box theatre.

E10	Provide a simple black box theatre in one of three potential locations: a repurposed vacated main library, a component of the Alder Recreation Centre development, or as part of the Tony Rose Sports Centre redevelopment.	\$15,000	\$100,000	\$115,000
E11	Prepare a feasibility study and business plan for a dedicated arts and culture facility. The scope of the study should be based on a determination of the potential to collaborate with other municipalities in its provision.	\$60,000		\$60,000

E12 As appropriate, the Town's Culture Plan Task Force should work with Dufferin Arts Council in planning/developing a cultural centre.

Total Cultural Facilities	\$75,000	\$100,000	\$175,000
---------------------------	----------	-----------	-----------

Summary Cost by Project

#	Project Description	Planning	Capital	Total
1	Accessibility / AODA improvements	\$50,000	\$800,000	\$850,000
2	Parks Maintenance			\$600,000
3	Alder Street and Tony Rose Recreation Centre	\$4,365,000	\$28,850,000	\$33,215,000
4	New Off-Leash Dog Parks	\$60,000		\$60,000
5	Park Programming	\$90,000	\$600,000	\$690,000
6	Ball Field Supply Improvements		\$750,000	\$842,000
7	Playing Field Supply Improvements	\$285,000	\$3,700,000	\$3,985,000
8	Rotary / Idyllwilde Park Improvements	\$270,000	\$2,470,000	\$2,740,000
9	Downtown Festival Precinct	\$615,000	\$5,500,000	\$6,115,000
10	Rebecca Hills Park Improvements	\$37,500	\$250,000	\$287,500
11	Myr Morrow Park Improvements	\$37,500	\$250,000	\$287,500
12	Lions Park Improvements	\$75,000	\$500,000	\$575,000
13	Stormwater Management Ponds as Parks	\$37,500	\$250,000	\$287,500
14	Naturalization	\$165,000	\$1,100,000	\$1,265,000
15	Edible Gardens/Fruit Trees	\$35,000	\$250,000	\$285,000
16	Cultural Facilities	\$75,000	\$100,000	\$175,000
	Total All Projects	\$6,257,500	\$45,370,000	\$52,259,500

Table 7-3: Summary Cost by Project

7.3 Implementation Sequence

The implementation sequence is based on the information available at the time of plan development with consideration of the following:

- Project dependencies and efficiencies
- Advancement of projects
- Budget considerations
- Project Forecast

Project Dependencies and Efficiencies

While recommendations are described as individual initiatives, many are interrelated and need to be considered in context. Some recommendations must be initiated and completed before other recommendations, while others may benefit from being undertaken simultaneously for process efficiency.

Advancement of Projects

A number of recommendations have been scheduled early in the timeline to respond to immediate need, closing a gap in service, and making required infrastructure improvements.

Budget Considerations

The implementation sequence attempts to evenly distribute the costs of all recommendations over a ten-year time frame as well as the total cost of all projects undertaken each year. This includes costs associated with both planning/design and implementation. The total cost of all projects over the ten-year schedule is just over \$52 million or an average expenditure of \$5.2 million per year. Over half of this amount is connected to improvements to Alder Street Recreation Centre and changes to Tony Rose Memorial Sports Complex.

7.4 Project Forecast

Figure 7-4 illustrates the proposed roll-out of the 17 projects. The tables include costs for design/planning and implementation, and tallies the estimated budget allocation for each year across the bottom.

Ideally, all recommendations would be initiated in the short-term (1 to 3 years), particularly as most are cumulative/interdependent in nature, and for which the first step has to be taken before any others can commence. As this is not achievable in terms of the resources available in light of work to be done, recommendations are distributed in a rationale sequence over the ten-year period. The plan shows the years in which individual activities are initiated as ongoing activities or are completed as discrete projects.

These tables should be used for staff to establish budgets and to track progress of the Plan's implementation. However, this forecast should be used as a guide only, as there are many external factors that may impact the sequence and timing of projects. Projects may be advanced or delayed depending on these external forces. As other priorities emerge, or efficiencies are discovered, it might facilitate one project's advancement over another.

Staff Resources

The need for staff resources to do the work requires both a distribution of tasks over time and, in some cases, the hiring of additional staff to take responsibility for implementation. It will also require coordinated efforts both internally and externally.

Flexibility

The proposed forecast reflects a reasonable roll-out, assuming no major obstacles to activation. However, it is expected that some projects may need to be delayed due to unforeseen circumstances. There may also be opportunities to 'fast-track' other initiatives and these should be leveraged wherever possible. Ongoing initiatives are carried through each year to the end of the Plan's term. Their applicability throughout the entire period, however, will depend on evolving needs in relation to service development. Program expansion for specific age groups, for example, may be sufficient to meet demand in considerably less than ten years (subject to potential changes based on continuation of monitoring and verification of need). The point at which this will happen, however, is unknown and so not identified as an 'end-date' in implementation. The recommendations shown as time-limited endeavors may also extend beyond the years shown. It may take longer to complete the identified activities and/or completion of a recommendation may result in a new system component or procedure.

Living Document

In monitoring and evaluating the Master Plan, changes that result from work completed should be reflected in systematic reviews that track the initiation, progress and completion of each item as they are implemented in annual work plans and budgets.

Implementation Forecast Table

	Year Number	1	2	3	4	5
	Anticipated Year	2021	2022	2023	2024	2025
	Project					
1	Accessibility / AODA Improvements	\$50,000	\$100,000	\$100,000	\$100,000	\$100,000
2	Parks Maintenance	\$60,000	\$60,000	\$60,000	\$60,000	\$60,000
3	Alder Street Recreation Centre		\$1,250,000	\$11,400,000	\$14,900,000	\$5,250,000
4	New Off-Leash Dog Parks	\$60,000				
5	Park Programming	\$75,000	\$515,000	\$100,000		
6	Ball Field Supply Improvements	\$12,000	\$830,000			
7	Playing Field Supply Improvements					
8	Rotary / Idyllwilde Park Improvements	\$25,000				
9	Downtown Festival Precinct					
10	Rebecca Hills Park Improvements	\$37,500	\$250,000			
11	Myr Morrow Park Improvements					
12	Lions Park Improvements					
13	Stormwater Management Ponds as Parks					
14	Naturalization					
15	Edible Gardens/Fruit Trees					
16	Cultural Facilities					

1	Total Budget Each Year		\$3,005,000	\$11,660,000	\$15,060,000	\$5,410,000

Table 7-4: Implementation Forecast Table

6	7	8	9	10	Beyond	
2026	2027	2028	2029	2030		Total
\$100,000	\$100,000	\$100,000	\$100,000			\$850,000
\$60,000	\$60,000	\$60,000	\$60,000	\$60,000		\$600,000
\$50,000	\$365,000					\$33,215,000
						\$60,000
						\$690,000
						\$842,000
\$25,000	\$260,000	\$3,700,000				\$3,985,000
\$265,000	\$2,450,000					\$2,740,000
\$495,000	\$2,120,000	\$2,000,000	\$1,500,000			\$6,115,000
						\$287,500
			\$37,500	\$250,000		\$287,500
			\$75,000	\$500,000		\$575,000
			\$37,500	\$250,000		\$287,500
				\$165,000	\$1,100,000	\$1,265,000
				\$35,000	\$250,000	\$285,000
				\$75,000	\$100,000	\$175,000
\$995,000	\$5,355,000	\$5,860,000	\$1,810,000	\$1,335,000	\$1,450,000	\$52,259,500

7.5 List of Recommendations

Figure 7-5 provides a complete list of all 142 recommendations organized into the 6 types:

- Community Programs (24)
- Parks (36)
- Recreation Hubs (15)
- Events and Tourism (12)
- Collaboration (24)
- Administration (31)

For a more complete explanation of each recommendation, please refer to the corresponding analyses in the preceding sections.

 Community Programs (24) CP1 Monitor enrollment and waitlists to identify increases in demand for new/more 'parent and tot' programs. CP2 Consider adding time slots for popular preschool classes. CP3 Expand non-sport and sport preschool programs, with a particular emphasis on non-sport programs. CP4 Aim to align preschool program timing with adult programs on the weekend and evenings after 6:00 pm. CP5 Consult with teens (surveys, focus groups, creating a youth committee etc.) before developing teen-oriented programming and spaces.
 'parent and tot' programs. 2 CP2 Consider adding time slots for popular preschool classes. 3 CP3 Expand non-sport and sport preschool programs, with a particular emphasis on non-sport programs. 4 CP4 Aim to align preschool program timing with adult programs on the weekend and evenings after 6:00 pm. 5 CP5 Consult with teens (surveys, focus groups, creating a youth committee etc.) before
 3 CP3 Expand non-sport and sport preschool programs, with a particular emphasis on non-sport programs. 4 CP4 Aim to align preschool program timing with adult programs on the weekend and evenings after 6:00 pm. 5 CP5 Consult with teens (surveys, focus groups, creating a youth committee etc.) before
 A CP4 Aim to align preschool program timing with adult programs on the weekend and evenings after 6:00 pm. 5 CP5 Consult with teens (surveys, focus groups, creating a youth committee etc.) before
evenings after 6:00 pm. 5 CP5 Consult with teens (surveys, focus groups, creating a youth committee etc.) before
6 CP6 Partner with school boards in consultation and engagement activities directed to teens.
7 CP7 Offer programs or volunteer opportunities to teens where they can build their resume or obtain high school volunteer hours.
8 CP8 Expand teen non-sport and sport programming at the introductory levels.
9 CP9 Evaluate options to incentivize lifeguarding/instructing positions.
10 CP10 Expand targeted aquatics recruitment efforts beyond students.
11 CP11 Expand children's programming at the introductory level in sports, physical games and activities, etc.
12 CP12 Look for opportunities to develop new, or move existing, programs to outdoor locations for all ages.
13 CP13 Improve branding and advertisement of adult programs, and include encouraging and inclusive messaging.
14 CP14 When implementing a new adult program, pilot it as a registered program as opposed to drop-in to assist in evaluating success.
15 CP15 Expand both sport and non-sport weekend programming for adults.
16 CP16 Attempt to align children's programming times with adult programs to facilitate participation of adults with children.
17 CP17 Expand non-sport programming for adults.
18 CP18 Pilot new adult programs using short-duration workshop-style lessons.
19 CP19 The Town should partner with the Seniors Centre to support seniors programming, using available space in Town facilities and administered and organized by the Seniors Centre.
20 CP20 Continue to provide aquafit classes and facilitate participation by making necessar changes to program schedules/facilities to improve age-friendliness.

1. Community Programs (24)			
21	CP21	Ensure that "family/all-ages" events and programs are accessible and inclusive of seniors.	
22	CP22	Expand sport and non-sport programming for families/all-ages.	
23	CP23	Train staff and/or hire specialists to develop and implement programs that are suitable for different ages and different abilities to maximize the success of family/ all-ages programs.	
24	CP24	Pilot new non-sport programming (particularly for adults, seniors, and family/all- ages) using a short duration model.	
2. P	arks (3	6)	
25	P1	Meet minimum AODA accessibility standards for all new Town parks and major park renovations.	
26	P2	Develop a strategy and begin to implement improvements to existing parks to achieve AODA compliance by the end of the term of this Plan (2030).	
27	Р3	Implement naturalization grooming practices in parks and open space areas.	
28	P4	Select and implement new sites for naturalization. Site selection and design should be done in consultation with parks maintenance staff and the community.	
29	P5	Protect mature trees when possible when upgrading and maintaining existing parks.	
30	P6	Continue to work towards Municipal Tree Canopy target of 40%.	
31	P7	Pilot edible gardens by replacing already existing Town-owned and maintained annual ornamental gardens with vegetable gardens.	
32	P8	Support the planting of fruit and nut trees on municipal land by community groups.	
33	P9	Investigate the suitability of developing community gardens at Alder and Tony Rose to facilitate food-related programs.	
34	P10	Work with Sustainable Orangeville, the Orangeville Food Bank, and Dufferin County to expand community gardens in Orangeville.	
35	P11	Work with programming staff to assess the suitability of parks for hosting outdoor programs.	
36	P12	If it is determined to be necessary, improve and/or expand park amenities required to support outdoor programming.	
37	P13	Introduce mobile play equipment at parks and other locations.	
38	P14	In consultation with neighbourhood residents, redesign and upgrade Rebecca Hills Park.	

2. F	Parks (3	6)
39	P15	In consultation with neighbourhood residents, and Orangeville Hawks Basketball, upgrade the basketball court and associated amenities at Myr Morrow Park.
40	P16	Undertake a full design process, including community consultation, to assess the suitability of adding new features to Lions Park.
41	P17	Create a new Cenotaph Park on First Avenue, with the cenotaph, Veterans' Memorial, and other artifacts and interpretive features transferred from Alexandra Park.
42	P18	Undertake a design process and develop the downtown streetscape, public realm and Broadway median enhancements.
43	P19	Explore the possibility of developing one of the stormwater management ponds in the Spencer Ave. and Sandringham Circle area as a park with playground and other suitable amenities.
44	P20	Undertake a comprehensive study and community consultation to determine the need for, and location of, a second off-leash dog park.
45	P21	Consider partnering with public and/or private land holders in industrial areas, who may have land available for an off-leash dog park.
46	P22	Consider incorporating dog off leash areas in new park developments or revitalization of existing parks, including both fenced and time-limited off-leash areas.
47	P23	Plan for a naturalized park in the Humberlands that extends from Hansen Boulevard and County Road 16 in the south, to Ridgewoods Park in the North, with a connection to Kin Family Park/Credit Meadows Elementary School to the east. The park should include a buffer on both sides of the ravine, trails, benches, signage and a playground at minimum.
48	P24	Upgrade the washrooms, pavilion, and spectator seating to support tournament play at Rotary/Idyllwilde.
49	P25	Undertake a full design process including community consultation to assess feasibility of a skate trail throughout Rotary park.
50	P26	Consider lining the existing single tennis court in Idyllwilde Park for pickleball and monitor use.
51	P27	Upon confirmation of demand for an additional diamond to accommodate adult slo-pitch, provide a new diamond. Consider locating it at Rotary Park.
52	P28	Consider lighting the diamond in Rotary Park to add the equivalent of a second diamond.
53	P29	Add two more tennis courts and eight pickleball courts (equivalent footprint to two tennis courts) at Rotary Park.

 2. Parks (36) 54 P30 Light large diamond at Springbrook Park, which is the home of the OHMI will provide the equivalent of one additional diamond. This initiative show based on an agreement with the Conseil Scolaire Viamonde guaranteeing 	BA and
will provide the equivalent of one additional diamond. This initiative show	BA and
continued access to this park through acquisition or a long-term lease co lifecycle of capital improvements.	g the Town
55 P31 Consider need for batting cages at fields used by minor baseball to free diamond time.	up
56 P32 Anticipate the need for the equivalent of three new unlit diamonds to be beyond lighting the Springbrook diamond.	provided
57 P33 Monitor use and confirm unmet demand for field time to add a second at field.	rtificial turf
58 P34 Institute tennis court monitoring at Rotary Park to establish demand for a courts.	dditional
59 P35 Assess the condition of the courts at Rotary Park to determine and implei needed upgrades and opportunities to integrate shade and seating on the site. This work should be done in such a way as to anticipate the possible expansion, if implemented as a separate project.	ne
60 P36 Monitor use and track unmet demand for court time on both tennis and p courts, for possible additions to supply post-2030.	bickleball
3. Recreation Hubs (15)	
61 R1 Community recreation hubs should be the basis for facility distribution in and co-locate indoor and outdoor facilities in primary and secondary hub	
62 R2 The redevelopment of Alder Street Recreation Centre and Tony Rose Spo should occur in phases to minimize disruption to service provision as cha implemented	
63 R3 Add the two new pads to Alder Street Recreation Centre and keep the ex four pads operating until use at Tony Rose can be relocated and redistrib the Alder Street pads. When designing the new arena at Alder Street cor organized users at Tony Rose to optimize replacement facilities and amen both floor and ice uses.	outed to nsult with
64 R4 Expand the existing 6-lane lap pool at Alder Street Recreation Centre to facility. Remove the waterslide and reconfigure/expand this area to retain existing leisure tank, and accommodate the therapy pool and aquatic pla When designing the new aquatic facilities consult with organized users to potential use of the new lane pool.	n the ay area.

3. Recreation Hubs (15)
65 R5 Consolidate the main and branch libraries on the ground floor of the proposed redeveloped Alder Recreation Centre, to comprise between 14,000 and 16,000 square feet including program space. The reconfiguration of Humber College space in terms of the type and design of spaces and their intended use(s) should coordinate and reflect the different programming objectives of the Town and the Library.
66 R6 Incorporate the provision of arts and culture program/activity space in the redevelopment of Alder Recreation Centre, coordinating the municipal and library 'sides' of design and development.
67 R7 Remove B Rink at Tony Rose Memorial Sports Centre. Assess feasibility of repurposing A Rink
68 R8 Remove the 6-lane pool from the Tony Rose Memorial Sports Complex.
69 R9 Monitor use and confirm unmet demand for pool time.
70 R10 Monitor use and confirm unmet demand for ice and floor time at all pads.
71 R11 Assess feasibility of repurposing A Rink to indoor fieldhouse/gym. Upon complete transfer of use and full operation of Alder Street, redevelop the Tony Rose Centre. This will include removing the pool and B Rink, and the possible addition of arts programming space.
72 R12 Prepare a business case to provide a seasonally or permanently covered artificial turf field in Orangeville to support both lacrosse and soccer, with an emphasis on the former to initiate Town-based lacrosse activity. Repurposing Tony Rose A rink should provide more indoor time for soccer.
73 R13 Develop an artificial turf lacrosse field as part of a Tony Rose recreation hub, either on the Sports Centre site or in Murray Mountain Park.
74 R14 Add a second artificial turf field (upon confirmation of demand) at the Tony Rose hub, which may require a formal agreement with the UGDSS
75 R15 Implement a Town-provided and operated edible garden pilot project and/or additional community garden plots on the southern portion of the Tony Rose site along McCarthy Street.
4. Events and Tourism (12)
76 E1 Continue to work with the Dufferin County, and neighbouring municipalities to strategize, plan, and offer visitor-directed events.
77 E2 The Town should take the lead in determining, along with the Dufferin County, Orangeville's tourism objectives with relevant public agencies, local volunteer groups, interested commercial operators, etc.
78 E3 Work with the Town's Economic Development and Culture Division and support efforts to create a variety of visitor packages.
Table 7-5: Complete List of all 142 Recommendations continued

4. Events and Tourism (12)		
79	E4	Work with the Town's Economic Development and Culture Division to improve/ expand marketing of existing Town events.
80	E5	The Town should only provide facilities for elite sports if supported by economic development policy related to sport tourism and confirmation of a market for facilities that will be supported primarily by competitive events.
81	E6	Develop and transform Alexandra Park into a civic space for hosting gatherings and special events, as part of the Downtown Event Precinct.
82	E7	Create a Multi-purpose Event Space on the north half of the municipal parking lot on Broadway, across from Town Hall. The space should have specialty paving that integrates it with the greater precinct plan, and suitable lighting and power connections to host a variety of events. When not hosting events, the space can be used for parking.
83	E8	Develop the south half of the Multi-purpose Event Space site as a mixed-use building with underground parking.
84	E9	Consider optional uses for the vacated main library building including multi- purpose program space, satellite pick-up/drop-off library, and black box theatre.
85	E10	Provide a simple black box theatre in one of three potential locations: a repurposed vacated main library, a component of the Alder Recreation Centre development, or as part of the Tony Rose Sports Centre redevelopment.
86	E11	Prepare a feasibility study and business plan for a dedicated arts and culture facility. The scope of the study should be based on a determination of the potential to collaborate with other municipalities in its provision.
87	E12	As appropriate, the Town's Culture Plan Task Force should work with Dufferin Arts Council in planning/developing a cultural centre.
5. Co	ollabo	ration (24)
88	C1	Continue to actively seek out partnership opportunities with community businesses, organizations, and agencies interested in contributing to recreation programming.
89	C2	The Town should take the lead in pursuing, formalizing, and managing programming partnerships.
90	C3	Expand program evaluation and development practices to include focus groups with target populations (e.g. newcomers, low-income residents, at-risk residents, girls and women, teens, people with special needs etc.).
91	C4	Actively pursue partnership opportunities with community organizations and businesses to develop and implement non-sport programming.
92	C5	Consider the potential to establish agreements with relevant school boards for access to indoor amenities to support programs at adjacent park sites.

5. Collaboration (24)		
93	C6	Approach sports groups and relevant school boards to develop partnerships for joint maintenance of selected fields and diamonds.
94	C7	Collaborate with community groups and service clubs that wish to make contributions to park improvements, and take the lead in these initiatives.
95	C8	Approach the Orangeville Food Bank, Dufferin County and interested community groups to partner in expanding community gardens, edible gardens, fruit/nut tree cultivation, naturalization and tree planting initiatives.
96	С9	Put a call out to businesses, institutions, and non-profits in Orangeville interested in partnering in/contributing to community gardens, edible gardens, and fruit/nut trees.
97	C10	Include the Orangeville and Area Dog Owners group in consultations on, and operations of, a new dog park.
98	C11	Reinstitute Town-based Sports Council as a collaborative municipal-community working group.
99	C12	The Town of Orangeville should initiate discussions with all municipalities in the regional market to develop a collaborative approach to joint facility planning and provision, where appropriate and feasible.
100	C13	The Town should consider approaching other municipalities in the regional market to jointly prepare a feasibility study for developing a regional-serving arts and cultural centre.
101	C14	The Town of Orangeville should initiate discussions with all municipalities in the regional market to identify interest in indoor and outdoor joint community hub options and in commissioning detailed feasibility studies for these.
102	C15	The 2015 Parks Master Plan recommendations with respect to securing a joint venture and preparing a business case should be the basis of the Town's decision to consider participating in a regional-serving field complex.
103	C16	Formally investigate the interest of municipalities in the regional market in creating, and committing to, a collaborative approach.
104	C17	With interested municipalities, collectively design and implement a workable model and process for ongoing collaborative facility planning.
105	C18	With interested municipalities, collectively design and implement a workable model and process for ongoing collaborative program provision, including ongoing data collection on participant needs and interests, and establishing guiding policies and agreements.
106	C219	Consider establishing a single regional sports council to align with the regional model for facility provision.

5. Collaboration (24) Activate the models as part of operating procedures to establish facility and 107 C20 programming needs and, as required, to jointly develop and operate facilities and programs. 108 C21 Approach the CVC, Dufferin County and community groups to partner in naturalization and tree planting initiatives. 109 C22 Collaborate with OHMBA to confirm costs, and prepare an improvement program and shared financing agreement to implement needed upgrades. C23 Monitor use and confirm unmet demand for ball diamond time, and assess 110 potential to add a third diamond to serve Town-generated demand as part of a partnership-based regional field complex. 111 A regional-serving field complex that provides fields in numbers beyond those C24 required for community use - for soccer and/or lacrosse and whether natural or artificial turf - should only be considered in partnership with other area municipalities.

6. Administration (31)

- 112 A1 Hire at least one more full-time parks maintenance staff person to support implementation of parks and trails maintenance requirements identified in the Master Plan and other related plans and policies.
- 113 A2 Consider new methods, including social media, for receiving park maintenance comments and complaints that will capture more detailed information, and relay the information more quickly to maintenance staff.
- 114 A3 Work with community partners as well as other Town Departments to identify and mitigate barriers to affordability.
- 115 A4 Invest in specialized inclusivity training for staff.
- 116 A5 Work with marketing to develop inclusive marketing materials and signage for programs and recreation facilities.
- 117 A6 Recognizing the need to continue growing existing programs/services, formulate work plan to implement Master Plan recommendations, and assign tasks to staff according to their sequencing.
- 118 A7 Develop a formal park volunteer program for individuals and community groups.
- 119 A8 Update the Parkland Dedication By-law or replace with a new policy for the collection of Community Benefits, and include stipulations for the inclusion/exclusion of stormwater management ponds in parks in the calculations of community benefits.
- 120 A9 Update the Community Matching Fund Parks Improvement Program to accommodate a broader range of projects, including projects related to sports fields, projects on non-municipal land that are for public use and enjoyment, and projects that include ongoing partnerships.

6. A	dmin	istration (31)
121	A10	Update the Commemorations Policy to add further details on types of acceptable amenities, and approval criteria.
122	A11	Update the Land Sale and Purchase Policy to include considerations for protecting land required for community services, parks, and recreation.
123	A12	Consider developing a policy and associated design guidelines for integrating stormwater management ponds with parks and trails.
124	A13	Develop a general Park By-law outlining acceptable and prohibited activities in parks.
125	A14	Develop a Community Financial Support Policy to receive donations for park amenities.
126	A15	Develop a Fruit/nut Tree Policy and Agreement to direct and support such projects by community groups.
127	A16	Develop an overarching policy that defines the meaning of community parks and recreation and articulates the role of the Town in providing these services.
128	A17	Position this policy in relation to others related to providing competitive sports facilities and other relevant municipal departments (e.g., Economic Development and Culture).
129	A18	Review and update existing policies including Registered Minor Sport Groups Fee Reduction Policy; Facility and Venue Allocation Policy.
130	A19	Develop new policies for Events/Festivals; User Fees; Access to Recreation; Community Financial Support.
131	A20	Address additional policy needs as they emerge.
132	A21	An agreement with the OHMBA for advertising rights at Springbrook Park should be put in place, with the understanding that the Association will assist the Town with financing required capital improvements to the facilities they use for their programs at this location.
133	A22	Existing agreements with Le Conseil Scolaire Viamonde, and the Orangeville Tennis Club, should be reviewed and updated as part of facility expansion or improvement plans to ensure municipal capital investment will benefit the Town's community recreation objectives.
134	A23	Agreements for the provision of pickleball courts as part of a tennis court expansion will depend on the existence of an organized pickleball group, and the relationship between this group and the tennis club in any shared facility use at the site. An agreement with a pickleball group should be modeled on that recommended for the Tennis Club.
135	A24	If the Tony Rose site, Murray's Mountain Park, ODSS, and Princess Elizabeth Public School are jointly developed as a community lacrosse hub, the Town and the UGDSS should proceed on the basis of a joint development and use agreement.
		Table 7-5: Complete List of all 142 Recommendations continued

6. Administration (31)

136	A25	If access to the football field at Westside Secondary School is needed for community use, or it is redesigned to also accommodate lacrosse, the Town and the UGDSS should enter the appropriate agreements.
137	A26	Develop a coordinated cyclical and rotating process for reviewing and updating policies and agreements
138	A27	Ensure all documentation is dated, terms are identified, and related policies and agreements are cross-referenced.
139	A28	Develop policy in consultation with the community.
140	A29	Regional service initiatives may require reviewing Town-specific policies and practices to align them with new policies governing a regional partnership.
141	A30	Develop an internal strategy with dedicated staff time, for developing standing collaborative models for facility and program provision and implementing them on an ongoing basis.
142	A31	Lease agreements with organized not-for-profit clubs should be reviewed/renewed to ensure time is provided for non-members' casual use and that programming addresses municipal objectives.

Appendix A: Community Consultation





Appendix A: Community Consultation

This report documents the findings of the community consultation program for the Town of Orangeville Recreation and Parks Master Plan, which took place in the fall of 2019. It contributes to the information base that will be used to develop a Master Plan that reflects the "needs of current and future residents and participants for recreation and leisure services" (RFP, P.28).

While this report comprises a stand-alone document, the information presented here will be reproduced or summarized in the Master Plan, as appropriate, to provide the information base for analyses and recommendations. This report documents the consultation process and findings, under two main headings:

- Engagement activities and process
- Consultation findings

It is important to note this report presents findings as they were received by the public and stakeholders. It does not include critical evaluation of the findings to date against background research, and additional inquiries that might be required to clarify/expand on relevant information. As such, the material presented here comprises participants' opinions only, including contradictory views, possible misconceptions; claims that require further investigation; and issues that may be beyond the scope of a Master Plan. The primary purpose of this Appendix is to faithfully reproduce the input gathered through the various consultation activities.

Survey Highlights

These pages offer a quick reference to compare and highlight key data from the phone survey, online survey, and open house (Figures A-1 to A-7). It is notable that across the three different consultations, residents tended to agree on many topics.

Park Use

76%

PHONE SURVEY

90%

ONLINE SURVEY

Percentage of respondents who use parks for unstructured activities

Figure A-1: Survey Response regarding park use

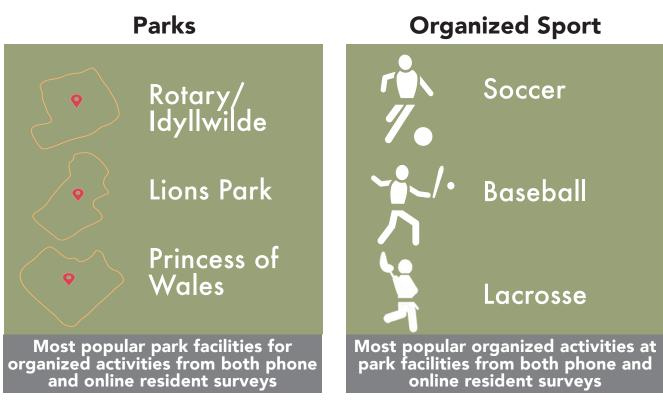


Figure A-2: Survey Response regarding parks

Figure A-3: Survey Response regarding popular organized sports

Alder Recreation Centre 81% 97%

Percentage of respondents who use

the Alder Recreation Centre

Recreation Centre

Survey Response regarding the Alder

ONLINE SURVEY

PHONE SURVEY

Figure A-4:

Tony Rose Centre

66% 76%

PHONE SURVEY ONLINE SURVEY

Percentage of respondents who use the Tony Rose Centre

Figure A-5: Survey Response regarding the Tony Rose Centre




Figure A-6: Survey Response regarding populations in need of programming

Figure A-7: Survey Response regarding popular facilities

Engagement Activities and Process

Interviews & Focus Groups

A series of interviews and focus groups were held during October and November 2019 to collect feedback from Council, staff, and community stakeholders to help direct the development of this Master Plan. The first set occurred on October 8th and 9th, 2019 and consisted of individual interviews with the Mayor and 11 members of senior staff from Recreation, Infrastructure Services, Facilities & Parks, Community Services and Corporate Services as well as Councillors. A workshop was conducted on October 23, 2019 with staff members from the Orangeville Public Library, Economic Development & Culture, Recreation, Planning, and Parks to review previous plans and action items to determine their status in relation to the Master Plan. Two focus groups were held on October 23, 2019, one with Parks and Facilities staff (7 participants), and another with Recreation Programming staff (8 participants), to solicit their input on community use of services, and need for more/improved parks, recreation facilities and programs. The final set of focus groups occurred on November 5th, 2019, with community organizations and sports groups that provide recreation services to residents and use municipal facilities to deliver these services. The Town invited representatives of the groups to participate. The focus groups were held as three separate meetings: community agencies (14 participants), volunteer organizations (7 participants), and sports groups (19 participants).

Public Open House #1

The first public open house was held on November 7, 2019 at Alder Recreation Centre from 7:00 pm to 9:00 pm. It was an informal event, where community members were invited to view panels, fill out comment sheets, and converse with the consulting team and Town staff. The panels included maps and information on the Town's parks, trails, recreation facilities, and programs, and participants were able to write their comments on sticky notes and place them on the panels. Four people provided comments on the sticky notes. Tables were set up with comment sheets, which were filled out by 22 residents.



User group survey

A user group survey was sent to 42 volunteer groups that are major facility or parks users, and offer recreation programming to Town residents. They were invited to participate in an online survey that requested detailed information on their programs, membership/ participation, facility use and needs/interests for improvements, areas of potential municipal support, and ability to help finance future service development. The letters to potential respondents to the survey were issued the week of November 20, 2019 with a deadline for completion of December 6, 2019. Two email reminders were issued during this time frame.

Residents Surveys

The telephone and online resident surveys were designed by the consulting team, reviewed by the Town, and administered by a survey research firm. The two surveys asked the same questions. The random telephone method was used to provide statistically significant results, capturing population from all areas of the Town, and both users and nonusers of recreation services. The online version was made available to the community-at-large via a link on the Town's website. Respondents self-selected to participate and so were more likely to comprise respondents with an active interest in parks and recreation services. The random survey was conducted between November 11 and 19, 2019, while the online survey was posted from November 12 to 29, 2019.



Figure A-8: Public open houses are a popular and effective engagement strategy

Public Open House #2

The second public open house was held on February 12, 2020 at Alder Recreation Centre from 5:30 pm to 8:30 pm (Figure A-8). Like the first open house, it was an informal event, where community members were invited to view panels, fill out comment sheets, and converse with the consulting team and Town staff. The panels at this event included an overview of the project so far, summaries of feedback received from consultations, opportunities and challenges identified, and key directions moving forward. The consulting team was available to discuss the panels and ask questions. There were 16 attendees, and three people filled out comment sheets.

Public Open House #3

A third open house was planned for spring 2020, to present the draft Master Plan to the community for comment and feedback. However, due to COVID-19 restrictions on public gatherings, this open house did not occur, and in its place, the draft Master Plan was posted online for public comment.

Consultation Findings

Senior Staff and Council Interviews

Parks and Outdoor Facility Needs

In Council and staff interviews, most agreed that there is a lack of parkland in the Town to meet future needs, and there was some concern that Lion's park is not being optimally used.

The following outdoor facility improvements were suggested: better trail connections, a second skateboard park and/or pump track, a facility to host tournaments (with multiple fields/diamonds, although it was noted there is no land available for that) and a second dog park. Another point of discussion was the need for a space to host outdoor events. Some ideas included closing off Mill Street to make it a pedestrian only area, using open space on First Street, and/or using the parking lot across the street from Town Hall.

It was noted there is some difficulty with maintaining trails due to the fact that many are not paved and are therefore difficult to maintain in winter, and secondly due to limited staff resources. Limited staffing, particularly in the fall and winter months, was also noted as a main barrier to achieving higher maintenance standards in parks and facilities throughout the Town.

There are also challenges maintaining soccer fields, with the Town having limited control over maintenance since many belong to the school boards.

Library

Council and staff mentioned the recommendation in the Culture Master Plan to expand the library at Alder to provide more programming space for youth, such as a makerspace. This would free the library downtown for other uses such as a cultural central. Similarly, the portion of Town Hall currently being used by Town staff is over capacity, generating interest in moving the Municipal office to a different location freeing up Town Hall to be used by, for example, Theatre Orangeville and/ or a culture centre.

Tony Rose

Council and staff see determining the future of Tony Rose as a key outcome of this plan. There is consensus that due to the condition of the pool and hockey change rooms, the configuration and quality of B-rink, and persistent air quality issues related to the pool, significant re-investment in Tony Rose will be required to keep it operational now and in the future. It was acknowledged that proposing changes to Tony Rose has been difficult in the past due to resistance from residents, and particularly seniors who use the pool for aquafit. The pool at Alder poses challenges to seniors (e.g. the parking lot is further away from the pool at Alder than at Tony Rose). It was suggested that whatever changes are made to Tony Rose, it should remain a recreation centre due to its ideal location in the Town.

Priority Issues

Council and staff were asked to identify priority issues to be addressed by the Recreation and Parks Master Plan. Their responses are as follows:

- Education about recreation
- Future of Tony Rose
- Affordability for the Town, and for residents to participate
- Connectivity in neigbourhoods
- Focus on utilization
- Expand tree canopy

Alder

Council and staff are also expecting clear direction on how to proceed with changes at Alder, especially due to the recent announcement that Humber College will be vacating their significant space on the second floor. Council and staff had various suggestions on how to use this space including for a library expansion, club space, culture centre, youth drop-in space, Town administration offices, and/or as additional programming space. In regards to the lap pool, most agree it should be converted to an 8-lane pool to facilitate training and tournament use by the Otters Swim Club. The Town has already begun some high level planning as part of an infrastructure funding application to make improvements to Alder. The proposed preliminary design includes improvements to the main entrance, reconfiguring the parking lot to provide more direct access to the pool and gymnastics centre, expanding the library, widening the pool to eight lanes, adding a half sized ice pad and adding a third full sized ice pad. However, this proposal is contingent on the funding application currently with the Federal government. Finally, most were in agreement that the Saputo Centre was well conceived, but that use has not yet been optimized, and the Town is looking for ways to maximize use.

Programs

Programming staff indicated that ice pads and fields are not used to capacity, as both hockey and soccer have given back unused time. While swimming is the most popular Town program, there is difficulty hiring lifeguards

and swim instructors, and some conflict over prime time scheduling for Town programs and the Otters' training time. The Town set up pickleball courts (as part of multi-use courts) in Saputo Centre and outdoor at Lions Park, but pickle ball players are still mostly playing outside of the Town, citing the current multipurpose arrangement and floor type as not ideal. Fitness classes, learn to skate lessons, and camps are very well attended, although there is difficulty finding instructors for fitness classes such as yoga and Zumba. Council and staff generally agreed there could be more programs for children; arts or general learning programs for all ages; new sport programs such as basketball, and free or lowcost programs. They noted the need to be strategic in expanding dance and art programs to avoid adversely affecting small businesses in Orangeville.

Events and Tourism

Council and staff generally agreed the Town puts considerable effort into events, and should not expand offerings, but rather focus on further enhancing the existing events (Canada Day, Rib Fest, Blues and Jazz, Family Day, Movie nights etc.). If the Town was to expand events, some staff and Council felt that they should be tourism-generating. There were various suggestions about what these events or attractions might be, some mentioning a soap-box derby, and others a giant water slide. Many agreed the Town could promote and expand offerings related to arts and culture such as food festivals, art shows, and markets. However, the lack of hotels in Orangeville was noted as a significant barrier to increasing tourism.

Service Delivery

Council and staff acknowledged that Orangeville serves the surrounding communities, and will likely continue into the future. This is seen as a positive relationship the Town is happy to continue, but service agreements with the surrounding communities need to be reviewed so that the contribution for use is fair. There was discussion about having neighbouring municipalities contribute to the construction of an expanded regional facility - either at Alder, or a re-developed centre at Tony Rose. Currently non-residents pay higher fees for use, and some Council and staff think this is fair while others do not. There has also been discussion about allowing residents to register in advance of nonresidents, but with no clear consensus on the preferred approach.

Policy

Council and staff identified some areas that could be improved through the development of updated, comprehensive policies such as: allocation for Town facility use; fee structures for residents, non-residents, and organizations; and inclusivity in programming. 10-Year Vision Council and staff were asked for phrases and ideas to describe a 10-year vision for Recreation and Parks in Orangeville. Key themes were:

- Anticipate demographic changes, plan for new expectations and needs
- Recreation and parks services are the foundation of an inclusive, active and healthy community
- Walkability, good fields, nice parks
- Adaptable facilities so they are flexible for differing activities and trends
- What can this town be in terms of recreation?
- Long term in its vision, take opportunities for collaboration and partnership
- Build a complete community
- Inclusivity = Multi-generational and accessible
- Refresh, out with the old

Staff, Community Organizations, and User Group Feedback (Focus Groups)

Ball Diamonds

Baseball clubs noted that while they use municipal diamonds for practice, some are undersized for game use, and/or are lacking appropriate safety fencing. With a shortage of appropriate diamonds, minor baseball indicated that they play many games outside Orangeville. Participants noted that the diamonds are made of limestone screenings which prevents players from sliding due to the risk of injury, and there is need for covering over the dugouts and home mound to shade the players and protect the diamond from rain, respectively. They also mentioned the need for storage at Princess of Wales Park for maintenance equipment. The club mentioned Connorvale Park in Etobicoke, which is jointly maintained by the teams and City ,as a model that they would like to replicate in Orangeville, at an appropriately sized, high quality field. One option discussed was to construct batting cages/hitting tunnels at Springbrook and Princess of Wales, to allow teams to practice there and free up diamonds for game use. The club is willing to work with the Town to fund raise and construct these facilities.

Soccer and Lacrosse Fields

At the focus group, the Lacrosse club indicated they use Orangeville fields for practice only, as they are too small for games. For example, they host tournaments at the Barbour Fields in Hillsburg (Erin). They also requested storage facilities at fields, as they currently secure their nets by tying them to trees, however this does not prevent them from being vandalized.

School fields are an option for game play, but maintenance is a problem. The Upper Grand District School Board mentioned implementing improved maintenance programs at some high school fields in other communities through partnerships between the Board and the municipality.

BMX/Pump Track

The Lions Club constructed a BMX park adjacent to the Alder Recreation Centre a few years ago, with the idea that the Town and a bike club would maintain it. However, it has fallen into disrepair. The Lions Club is interested in contributing financially to repurposing it to an asphalt pump track, and would like the Town to take the lead on the project.

Trails

Student transport planners are working to encourage active transportation, and create a safe routes map for families to consult to walk or cycle to school. Trails have not been added to this map because they are not consistently maintained, and so they can not be promoted as safe routes to school. They could add trails to the map if the Town commits to maintaining them for multiple years in a row, or ideally, indefinitely. Once a trail is added to the safe routes map, it can affect a child's eligibility to be bussed, so it is important that the trail is consistently maintained so the child can use the route daily.

Missing Amenities and Park Upgrades

The Rotary Club has been working on projects with the Town for the past 3 years to improve the skateboard park. Skateboarders are requesting a flat pad for younger skaters at Rotary Park and Fendley Park. The Lions Club is working with the Town to restore the "pool building" at Idyllwilde and convert it to a storage space for use by Lions and the Town, and potentially convert the current tennis court to a multipurpose court.

Arenas

Hockey clubs indicated the biggest problem with the arenas is that the number, size, and quality of dressing rooms are inadequate, especially at Tony Rose. In addition, the spectator areas are too cold at Tony Rose (B Rink) or are not big enough (Alder Green rink). Teams also indicated the need for more storage space.

Lacrosse noted concerns about using the Green rink during the summer months. The configuration of lights around the side walls obstructs players' vision, and makes it very hard to see the white ball. The ability to turn off those wall lights might improve conditions.

Pools

The Otters Swim Club mentioned they cannot hold swim meets in Orangeville, due to Alder having only 6 lanes, so they travel to Markham. They stated there is a 4.5-hour time limit for bookings, and that is not enough time to run a meet with only 6 lanes. They held a meet in December 2018 (outside of Orangeville) with 800-1000 participants, and felt this was a lost opportunity for revenue for Orangeville because it was held in another municipality.

Gymnasiums

The Upper Grand District School Board (UGDSB) reported that their gymnasiums are heavily used by sports groups, with bookings almost every day of the week. Use is concentrated during the school year, with less use in the summer.

Club Space

All of the user groups (sports clubs, service clubs, non-profits, and community agencies) agreed they need some permanent space for their use, such as offices or meeting rooms. All were in favour of the type of agreement that minor hockey has, renting out a storage space as an office at Alder. All are willing to pay rent for the space. Some suggested the upper floor at Alder, in Humber's vacated space, and converting the storage building at Springbrook to a club house. The Dufferin County Cultural Resource Circle indicated need for their own space where they can hold meetings and are able to smudge.

Event and Performance Space

A number of user groups indicated the Town needs a large event space that can hold over 200 people. Some groups envisioned this as a banquet hall-type space for dinners, expos, and other large gatherings. Other groups specified it should be able to host dance competitions and other large performances, and that it would require a removable stage and bleacher seating, to make the space flexible. Currently there is no space like this in Orangeville, the closest options being the Tony Rose Banquet Hall, and the newly remodeled Westminster Church which was considered ideal for performances but not big enough in terms of seating capacity. In terms of location, the Agricultural Centre in Mono was mentioned, as well as the vacant site behind Zhers along 3rd Street.

Tournament Facilities

Sports groups noted the lack of facilities for hosting tournaments, which also relates to the need for another hotel in town. Minor baseball hosted a tournament last year and received many complaints about the quality of fields, and having to move all around town to different locations. Lacrosse had similar concerns, stating they travel to Oakville, Erin and Alliston for tournaments and winter play.

Staff also noted the need for tournament-level facilities of good quality, and having multiple fields in close proximity, but thought this would be impossible without annexing land from a neighbouring municipality.

A community member who organizes hockey tournaments mentioned that Alder is not ideal for tournaments because there is no space in the circulation area for tables for vendors.

Indoor Turf

Most user groups also agreed that sports groups and sports tourism would benefit from having an indoor turf field, particularly for use by lacrosse and soccer for year-round training, winter play and tryouts, and starting the season earlier. Currently junior baseball travels to Brampton or Mississauga to host tryouts, and lacrosse uses school gyms which are not ideal, as there is limited space and a very short time frame for all sports (lacrosse, soccer, baseball) to hold tryouts concurrently. Northmen Lacrosse mentioned they had spoken to the Agricultural Centre in Mono about building an indoor turf field there, and they were open to partnering. Dufferin Peel District Catholic School Board (DPDCSB) noted an example in Mississauga where the City and DPDCSB partnered to build an indoor turf field on school property with shared use, but the City was the primary contributor to the project.

Kitchen Space

Community agencies mentioned the need for a community kitchen, and that Westminster Church might be working on providing one. It was noted however, that both the Orangeville Seniors Centre and Public Health have commercial kitchens available for rent, of which the community may be unaware. Public Health noted their building does not have ample parking which limits the use of the kitchen.

Farmer's Market

Community agencies requested a permanent indoor farmers market building.

Programs

General

All sports groups mentioned the difficulty in scheduling and using non-prime time due to the fact that Orangeville is a commuter town, and it is hard to get anyone on the ice/ field before 6:45 p.m. One participant noted there is a need to consider adults with special needs as well, not just children, on which there is a greater focus. Minor Hockey, Baseball, and Otters Swim Club mentioned they are turning kids away due to insufficient space or availability of time to play/program.

Seniors

The Orangeville Seniors Centre runs approximately 30 programs, and they are looking at running programs out of other facilities, or adding another floor to their building as they are close to capacity.

Youth

Non-profits felt there is no dedicated place for youth to spend time casually.

Swimming

The Otters Swim club indicated that they have high participation rates, and that theirs is a sought-after program with Olympic-qualifying swimmers. However, they are limited in Orangeville due to access to pool time, and having only 6 lanes at Alder.

Baseball

Baseball clubs indicated that they are turning prospective players away because they do not have enough diamonds/time. Due to the low number of lit fields, use of diamonds is limited to only two time slots; 6:00 – 7:00 p.m. and 7:00 p.m. – 8:00 p.m. If more diamonds were lit, particularly at Springbrook, the clubs were confident they could grow their programs.

Skating

Of all the sports groups consulted, Skate Canada was the only one to report declining registration, and suggested this was due to the Town offering Learn to Skate lessons at a much lower price than their program. In addition, they use non-prime time ice, and parents claim they are unable to come at those times, reducing registrations in their programs.

Events

In general, the user groups consulted felt the City organized a sufficient number of events, and should not compete with other providers. The Orangeville BIA did indicate they would like to see Movie Nights hosted Downtown, not just at the recreation centres.

Partnerships

The user groups consulted, including service clubs, non-profits, community agencies, volunteer groups and other public providers all indicated they had positive and productive working partnerships with the Town of Orangeville. Examples of these partnerships include:

- Humber College: successfully contributed to construction of the Saputo Centre and Fitness Centre.
- Dufferin Child and Family Services: inclusion help in camps, swim pass for people with special needs.
- Community Living Dufferin: Consortium of three organizations made an agreement to run the concession stands in Alder and Tony Rose. It has been very successful, with improved service, expanded hours, and funds generated to reinvest in the organization.
- Dufferin County: provides recreation subsidies for low income families and would like to create a directory for residents to easily learn and locate help that is available for funding. The Dufferin Family Directory is a considerable asset that could be used to this end.
- Credit Valley Conservation Authority (CVC): Works with the Town on multiple offerings at Island Lake Conservation Area, such as summer day camps in August, Canada Day celebrations (free parking and access to park, space for fireworks), free park membership passes at library, allowing residents on foot or bike to enter the park for free (through Home Hardware parking lot), floating stage (constructed two years ago, through a partnership with Theatre Orangeville and funding by the Rotary Club) used by Blues and Jazz Festival, Canada Day concert, the Midsummer

Night's Dream performance, etc. CVC is looking to expand shelter areas to provide more space to Town (e.g. for camps), and to improve accessibility of trails.

- Upper Grand District School Board (UGDSB): School facilities (mostly fields and gymnasiums) are available for rent, and hundreds of hours are booked by community partners. Most usage is during school year, less in summer.
- Dufferin Peel Catholic District School Board (DPDCSB): Not as strong of a partnership with Orangeville compared to those with Mississauga and Brampton. School gyms in Orangeville are not rented as much as they could be.
- Georgian College: Non-resident students were mentioned as a potential un-tapped user-base for Town facilities and programs
- Theatre Orangeville: The Opera House is owned by the Town (and part of the building is occupied by municipal offices), and the Theatre Company runs the Opera House portion. The Theatre runs after-school and summer programs, could join with Town for drama camps, and already partners with many other agencies in the Town. The theatre has a good relationship with Town staff, but this could be improved by more consultation and communication on the part of the Town. The Opera House needs HVAC improvements.

- Orangeville BIA: Would like to work on some projects with the Town in the Downtown core. They feel they are not consulted as much as they would like to be.
- Wellington-Dufferin-Guelph Public Health: Collaborated with Town to conduct Neighbourhood Design Survey. Working to promote an expanded idea of recreation in the community (i.e. beyond sports). They provide interactive maps on their website with health data for the region.

A few groups recommended the Town take more of a leadership role in partnerships, and that the Town consult with them earlier on actions that will affect them.

There were also recommendations for new partnerships such as reaching out to Salvation Army and Compass Community Church to run ball hockey and other programs in their spaces; creating partnerships with the Athletes Institute and Teen Ranch; and optimizing use of DPDCSB gyms, which are not fully booked.

Fundraising

When asked about willingness to fund raise, sports groups indicated they think they would get a lot of resistance from their base if asked for more money, considering the fees to participate and high taxes in Orangeville. Minor Hockey indicated that they already do their own fundraising, and Slo-pitch Baseball indicated they want to contribute \$5000 to new dugouts at Rotary North, but they are waiting for direction from the Town. The Otters Swim Club said they have a fair amount of fundraising capability, and have contributed for competition blocks and electronics at Alder. They estimated that if they were able to host meets in Orangeville, the revenue could be substantial (upwards of \$40,000 per meet).

Groups echoed they do not want to do all the work of fundraising, planning and project management – they are willing to contribute financially if the Town will do the rest. They also indicated their members would be more likely to contribute if they see timely improvements being made to facilities, and increased maintenance.

The groups also mentioned they lost revenues from not being able to host tournaments, and not having any facility for winter lacrosse and soccer training. Another suggestion is to offer skate and helmet rentals to increase usage as well as revenues from rentals. It has been suggested to Minor Baseball that they advertise on the inside of the boards.

The Dufferin Country Cultural Resource Circle is willing to partner with the Town as they have access to grant funding that would not otherwise be available to the Town.

Sports groups suggested the Town reimplement the Sports Council to improve communication between the Town and user groups, and to ensure needs are being met. They also agreed that recreation needs should be approached from a County -level, considering the numbers served from neighbouring communities. It was also noted the Town needs to improve its online communications and services, on the Town's website, through Facebook, and by creating an online platform or system for people to submit parks and facilities maintenance requests.

User Group Survey

Program Offerings and Membership

The organizations that responded to the survey mostly serve adults aged 18 and older, and most participants in their programs reside in Orangeville (70-100%). The majority serve both males and females (59%), but there is a disparity in offerings for males only (31.8%) versus females only (9.1%).

Eleven of the 23 responding groups reported stable membership over the last three years. Two reported declines of less than 10%, one showed fluctuation, and the remaining nine groups have experienced growth of between 2.6% and 80%. All groups expected their membership to either remain stable or increase over the next 5 years. The factors that affect participation to the greatest extent were identified as interest in our activity (75%), cost to participate (50%), population growth in the groups served (41.7%), and availability of facility time (41.7%). Groups also noted the positive impact that professional sports teams and Olympics have on registration numbers.

Facility use

lce

Eight organizations use arena ice, and of those, six (75%) use ice at Alder and four (50%) use ice at Tony Rose. When asked to provide the number of hours per week used in each facility, it was found that 85.5 hours of prime time and 1 hour of non-prime time ice are used at Alder. At Tony Rose, the hours were reported as 77 and zero, respectively. Three organizations use the arena floors; for 56 hours of prime time and 4 hours of non-prime time at Alder, and 60 hours of prime time and 10 hours of non-prime time at Tony Rose.

Pools

Two organizations use the pools, for a total of 33.5 hours per week at Alder, and 14.5 hours per week at Tony Rose.

Ball Diamonds

Six groups reported using the ball diamonds, with 55.15 hours of prime time, and 12 hours of non-prime time per week¹.

Soccer Fields

Two organizations use the soccer fields, although only one (Minor Lacrosse) provided the number of hours used per week (16 hours prime time and 15 hours non-prime time).

Tennis Courts

One group reported using the tennis courts, for a total of 100 hours per week.

Gymnasiums

Four groups reported using gymnasiums, for a total of 95 hours per week.

Multi-purpose Space

Three groups reported using multi-purpose space, but only two provided information on the number of hours used per week (72 hours total).

Facilities Outside of Orangeville

Half of responding groups use facilities outside of Orangeville (50%). The three most frequently noted communities were Caledon (50% or five groups), Brampton and Halton Hills (30% or three groups each).

The facilities most used outside of Orangeville include ball diamonds (3 groups), gymnasiums (3 groups), arena floors (2 groups), soccer fields (2 groups), and multi-purpose space (2 groups). The most common reason cited for using these facilities was that there is not enough time at Orangeville facilities (54.6%).

Facility Availability and Suitability

Groups were asked if they required more prime time hours for their activities and 37% replied yes, 42% replied no, and 21% were uncertain. Facilities where prime time was reported as being needed are arena floors, pools, ball diamonds, soccer and lacrosse fields, gymnasiums and tennis courts.

More than half of groups (54%) indicated that Orangeville facilities are not suitable to their needs. The most common reasons cited for unsuitability were: lack of support facilities/ amenities (6 groups), space is too small/not regulation size, inability to accommodate tournaments/special events, and poor and/or insufficient audience/spectator seating (50%)

¹ One group indicated 158 hours of use per week; it is assumed that this represents total seasonal use.

or 5 groups each). Groups recommended improvements to two of the arenas, and the diamonds at Rotary, Princess of Wales and Springbrook Parks; provision of a competitive quality pool; and additional tennis courts with shade structures.

Tournaments

Ten groups indicated that they currently host tournaments in the Town, and 15 groups indicated they would host or host more, if suitable facilities were available. Seven groups would host 1 or 2 events, four groups would host between 3 and 5 events, and four would host 6 or more events.

When asked if the Town could better assist them in hosting events, responses were nearly evenly split with 35% saying yes they need assistance, 35% saying they were uncertain, and 30% saying they did not need assistance. Most commonly selected examples of how the Town could help included upgrading/improving maintenance of facilities (62.5%), advertising and promotion (62.5%), securing office and storage space (37.5%) and communicating with the Town (37.5%).

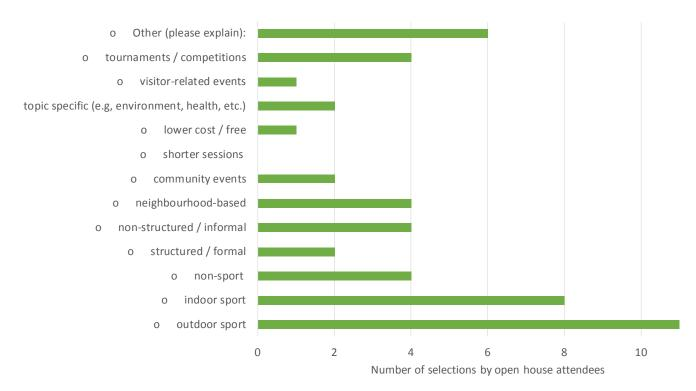


Figure A-9: Public Open House: New or expanded program needs Areas that need new or expanded programming in Orangeville

Financing Service Development

Groups were presented with three financing options and were requested to indicate their support for each. The option the largest number of groups agreed with (47.8%) was to aid the Town in fundraising for new facilities. Similar percentages disagreed with the other options of paying higher user fees (43.5% disagreed), and contributing to capital costs for new facilities (43.5% disagreed).

Open House Resident Feedback

The following summarizes the feedback received on comment sheets and sticky notes during the first open house on November 5th, 2019. The second open house had few written comments submitted (four comments), and they are noted here as well.

Programming Needs

The comment sheet provided a list of programs, and attendees were able to select as many responses as they saw fit. The top three selections for needed programs were 'indoor sport', 'outdoor sport' and 'other' (Figure A-9). Those who selected 'other' were asked to explain, and answers provided were more related to facilities than programs: pools, soccer fields, tennis courts, ball diamonds, indoor training facilities (these suggestions were also captured in later questions concerning facilities). After the top three selections, 'tournaments/competitions', 'neighbourhood-based', 'non-structured/ informal' and 'non-sport programs' tied for fourth place with four votes each. The remaining programs (visitor-related events, topic specific, lower cost/free, community events, and structured/formal programs) all

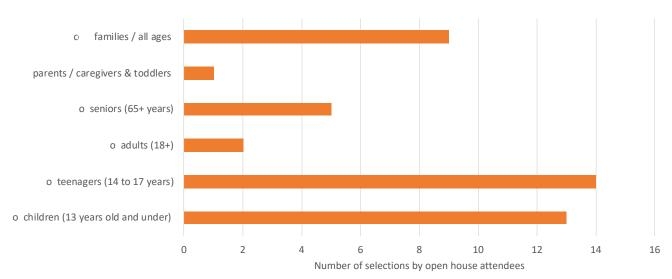


Figure A-10: Populations in need of new or expanded recreation programs

received two votes or less. No one indicated a need for shorter sessions.

Population Group Programming Needs

Attendees were presented with a list of demographic groups (shown in Figure 2 below), and asked which groups were in need of new or expanded programming (with multiple selections permitted). 'Teenagers (14-17 years old)' and 'Children (13 years old and younger)' were the most selected responses with 14 and 13 responses, respectively. 'Families/all ages' was next with 9; 'seniors (65 years old +)' with 7; 'adults (18 years old +)'; and 'parents/caregivers & toddlers' was last with 2 and 1 votes, respectively (Figure A-10).

Facility Needs

Space was provided for attendees to list what they consider to be the top three indoor and outdoor facility needs in Orangeville. Table A-1 on the following page details all the responses received and how many times each response was mentioned. An attendee at the second open house noted the need for indoor a full sized gymnasium, as Saputo is small and there are too many age restrictions, making it difficult to play as a whole family.

Thoughts and Suggestions on the Future of Tony Rose

While a small number of residents did not comment on the future of Tony Rose, those who did unanimously agreed the pool is needed, and should not be removed unless (and not before) it is replaced. Specific suggestions for upgrades to Tony Rose included HVAC for air quality throughout building, upgraded pool and hockey change rooms, improved and expanded seating in B-rink, and repurposing B-rink to a multi-sport indoor training facility. One resident suggested Tony Rose be sold to developers for a high-rise building.

Most Important Improvements to Parks

Attendees' responses to this question fell under four over-arching categories; Baseball Diamonds, Rebecca Hills Park, Trails, and other. 'Other' includes comments given by only one attendee each. Bracketed numbers indicate the number of comments in that category.

- Trails (5): Comments indicated that trails are the most important aspect of Orangeville's parks that need improving. The focus of comments was regarding increased connectivity of trails to parks and to each other to make it easier and safer to get around, cross the street, and get to parks. Improved accessibility, including winter maintenance, and added exercise equipment were also mentioned.
- Rebecca Hills Park (3): Requests included upgraded play structures, a splash pad, a multi-use sports pad (for basketball (2 nets), ball hockey, and ice skating in the winter,) remove of ball diamond and replace with soccer/ lacrosse nets, and trails along the pond
- Baseball Diamonds (3): Members of the baseball club mentioned their leagues are growing, and they need additional

Top three indoor recreation facility needs	Total count	Top three outdoor recreation facility needs	Total count
Washroom facility at Rebecca Hills Park	2	Splash park at Rebecca Hills	3
Competition pool	4	Upgraded full basketball court at Rebecca Hills	2
Squash	1	Replace ball diamond with a soccer field at Rebecca Hills	2
Maintain two pool facilities	3	Swimming pool with 8 lanes plus play area	4
Pool	2	Tennis	2
Maintain two recreation facilities	1	Pickleball	1
Indoor facility for soccer, lacrosse, baseball	4	Soccer complex	2
Teen drop in sports - basketball, badminton, volleyball	1	Connected walking/biking trails	5
Team clubhouse	1	Peewee, bantam, midget sized ball fields	3
Storage for equipment	1	Lit baseball diamonds/batting cages/tunnels (Springbrook mentioned)	2
Sell Tony Rose and Expand Alder	1	New play structure at Diane Dr.	
Pickleball	1	Skating rink	3
Gymnasium	1	Box Lacrosse	1
Change rooms	1	Turf Fields	1
Repair Ice Pads	1	upgraded play equipment at Rebecca Hills	1
		Bike trail/park beside pond (Rolling Hills)	1

Table A-1: Top three indoor and outdoor recreation facility needs

Open House attendees were asked to list their top three indoor and outdoor recreation facility needs. This table summarizes the responses.

diamonds, lit diamonds, and better maintenance

 Other (2): Other comments included accessibility and a sports complex with many fields (soccer/baseball)

Additional Comments

Attendees were given the opportunity to provide "Other Comments", both on the questionnaire and on post-it notes placed on the panels, with regard to parks, trails, facilities and recreation in Orangeville.

- Pools (6): Attendees felt strongly about the need for two pools, and the need to upgrade or replace Tony Rose pool. Comments indicated pool programs (such as Otters Swim Club, swimming lessons and aquafit) are well attended and would improve if the facilities were upgraded. One comment suggested Orangeville invest in additional pools, and pay higher wages to pool staff to support programs and better maintenance. Another pointed to the excellent location of Tony Rose and that they would prefer to use it to Alder, if it was upgraded.
- Tennis (4): Four members of the Orangeville Tennis Club were in attendance and would like to see the partnership the Town has with the Club continue (50-50 shared cost of maintenance). They mentioned the courts need to be re-surfaced within the next couple of years (every 5-6 years),

as well as new/repaired fencing, and there may be a need for more courts with the rising popularity of tennis. They requested that a pergola or shade structure be built adjacent to the court, as there is currently no shade and it is needed, especially for camps and seniors.

- Trails (4): Attendees requested better and more off-road connected trails (specifically to Monora, Island Lake and Dragonfly Park), and to develop the rail trail through Town.
- Rebecca Hills Park (3): Further requests for Rebecca Hills Park include a rubberized safety surface for the playground instead of wood chips, lighting, benches, garbage cans, a bike park behind the reservoir, more activities for kids, movie night in the park, and no parking, as residents wish for this to be a neighbourhood park.
- Baseball (2): Comments included covering dugouts and lighting diamonds (particularly Springbrook and Princess of Wales), improved maintenance, and an additional pee-wee sized diamond
- Youth (2): More opportunities for youth, indoor basketball at Alder is good for teens, but need more space like that.
- Shared facilities (1): Locate improved facilities with high schools and seniors facilities (e.g. Erin District High School)
- Turf Field (1): A turf field for lacrosse, football, soccer and field hockey

- Running track (1): Upgraded rubberized running track for training
- Dancing evenings (1): Bring back the dancing evenings that were held at Tony Rose in the Banquet Hall years ago; no alcohol, a variety of music, perhaps geared to adults and seniors
- Hotel (1): Need to expand hotels in Orangeville to support sports tournaments
- Toboggan Hill (1): A well-designed toboggan hill
- Highway 9 bypass (1): Rather than run along its current path, bypass it to run south of Rolling Meadows neighbourhood. Build parks and housing in current location of Highway 9.
- Soccer (1): More soccer fields, particularly indoor fields
- Alder (1): Fix parking lot, expand centre to include more basketball, badminton, and volleyball for teen drop-in and family play
- Affordability (1): One commenter from the second open house suggested a policy to offer a recreation subsidy for low income families.

Resident Survey

Telephone Survey

A random sample telephone survey of 400 Town of Orangeville residents was conducted to gather community perspective on current provision and use of recreation and parks services, and the need for future improvements and/or addition to municipal services in the Town.

The results from this survey are considered to be statistically significant due to the randomized sampling. This type of sampling ensures that responses reflect the average population of Orangeville, not only those who actively use parks and facilities and/or participate in programs.

Indoor Recreation

Of the 400 respondents to the survey, 65% (N=258) use indoor recreation facilities in the Town. Of these respondents, 81% use Alder, and 66% use Tony Rose. Among users of either facility, more than half use them at least once a week.

At Tony Rose, the most used amenities are the pool (46%), A rink (ice-in, 43%), B rink (ice-in, 30%) and the multi-purpose rooms (24%)(Figure A-11). At Alder, the most used amenities are the leisure pool (49%), library (41%), arenas (ice-in, 38%), lap pool (33%), and walking track (33%) (Figure A-12).

Outdoor recreation

A similar proportion of residents, 63%, use outdoor facilities in the Town, and of that group, about half use them as part of organized activities. The outdoor organized activities that residents participate in most frequently are soccer (43%), baseball (38%), lacrosse (21%), slo-pitch (19%) and softball (17%). These activities mostly take place at Rotary/Idyllwilde Park (56%), Lions Park (36%), Princess of Wales Park (32%), Parkinson Park (21%) and Mother Theresa Park (11%).

Of the group that use outdoor facilities in the Town, 76% responded they use them for unstructured activities such as pickup basketball, socializing, dog walking, photography, community gardening, and using playgrounds and splash pads. The most popular parks for unstructured activities are Rotary/Idyllwilde (18%), Fendley Park (15%), and Every Kids Park (15%). Twenty-four percent of residents reported not using parks for unstructured activities, and cited lack of time (24%) and no interest (18%) as the top reasons.

Program/Activity Needs and Interests

Just slightly more than half (52%) are of the opinion that the Town should provide a wider range of programs and activities (both sport and non-sport). The age groups with the most interest in attending new/expanded programs (sport and non-sport) are families/all ages (46%), children 0-5 years (36%), adults 25-54 years (36%), and children 6-13 years (29%).

Similarly, respondents were asked which age groups are in most need of programs, and

responses included children (35%), teenagers (32%) and parents/caregivers and toddlers (29%) as top choices. Half of respondents (51%) prefer the Town to focus equally on drop-in and registered formats for program delivery.

Participation in Recreation Programs Outside Orangeville

All 400 respondents were asked if they regularly participate in sports and/or recreation programs outside of the Town of Orangeville, and 36% responded yes. The top four sports participated in outside of Orangeville are softball/baseball (18%), hockey (15%), swimming and soccer (tied at 12%). In terms of location, these activities mostly take place in Caledon (23%), Mono (14%), and Brampton (11%).

Need for Additional Recreation Facilities

Just less than half (47%) of respondents agreed Orangeville needs more recreation facilities, 33% felt that no additional facilities are needed, and 20% are unsure. Those who responded 'yes' and 'unsure' were asked which type of facility was needed; 41% indicated outdoor facilities, 33% indicated indoor facilities, and 27% indicated 'both'.

The 47% who said yes indicated that swimming pools (18%), ice pads (14%), and baseball fields (12%) are the most needed. All other facilities mentioned ranged between <1% and 7%. However, it should be noted some responses appear to provide different names for the same thing: "sports fields", "soccer field", "lacrosse", "multi-use complex", "turf field", "football field", "alder field" all largely

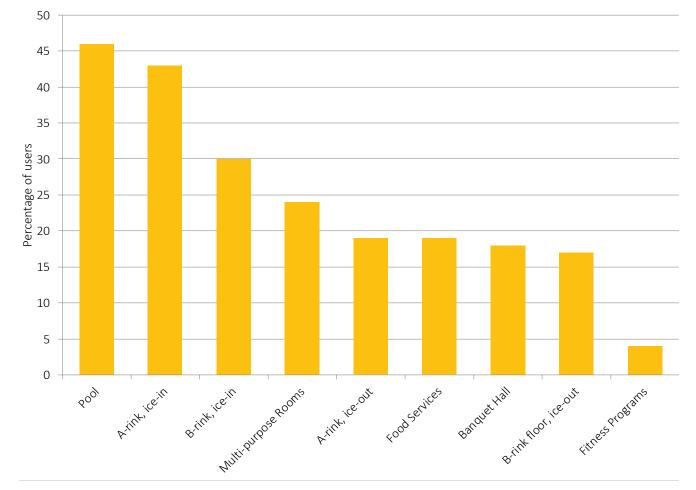


Figure A-11: Relative Usage of Amenities at Tony Rose Memorial Sports Centre

Telephone Survey Results: Relative Usage of Amenities at Tony Rose Memorial Sports Centre. Note: Total does not add up to 100 because respondents were allowed to select more than one option.

reference different types of playing fields, which could point to collective interest in multi-use facilities. If the numbers for each reference to fields are added up, they total n=63 selections, or more than that for all other categories.

Residents support developing Orangeville facilities to attract sporting events and tournaments (73%). At the same time, residents are split on the need for a new outdoor space to hold visitor-attractive events (45% said it is not needed, 41% said it is needed, and 14% are unsure).

Events

Respondents reported attending the following events:

- Christmas in the Park: 73%
- Blues and Jazz Festival: 69%
- Santa Claus Parade: 68%
- Orangeville Rotary Rib Fest: 58%
- Canada Day at Alder Recreation Centre: 35%
- Family Day at Alder Recreation Centre: 26%

Financial Support for Service Development

Regarding funding for recreation development, the tolerance was highest for user fee increases with 52% responding yes. There was strong opposition to tax increases, as 79% said no to this option and 70% oppose a combination of tax increases along with user fees.

Online Survey

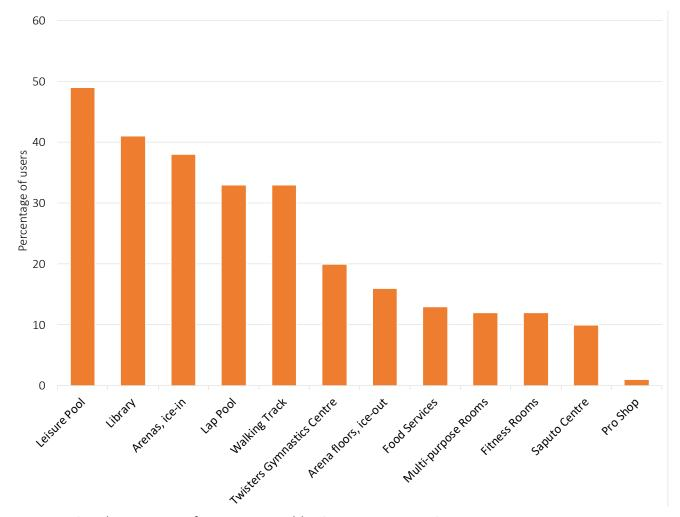
The online survey was the same survey as that administered in the random telephone sample. The online survey was provided to ensure those who did not participate by phone were not precluded from completing the survey if they chose to do so. Response to the online survey was strong with 548 households participating.

Since the Town of Orangeville provides services to a regional population beyond its boundaries, both residents and non-residents were encouraged to complete the online surveyn (unlike the telephone survey, which included only Orangeville residents). Of total responding households, 407 were residents of Orangeville and 141 were non-residents.

Indoor Recreation

A large majority (93%) of the 548 responding households use municipal indoor recreation facilities in the Town of Orangeville, and among these, 97% use these at the Alder Street Recreation Centre. Almost three quarters (73%) reported using indoor facilities at Alder about once a week or more, with much smaller proportions (13%) using them either occasionally or infrequently.

The top used amenities at Alder (with more than 100 responses each) are: the arenas during ice-in (60%), the library (49%), the leisure pool (49%), the walking track (39%), the lap pool (39%), Twisters Gymnastics Centre (36%), food services (30%) and the arenas during ice-out (23%) (Figure A-12).





Telephone Survey Results: Relative Usage of Amenities at Alder Street Recreation Centre. Note: Total does not add up to 100 because respondents were allowed to select more than one option.

Among households that use municipal indoor recreation facilities, 76% use facilities at the Tony Rose Memorial Sports Centre. Two-thirds (66%) reported using indoor facilities at Tony Rose about once a week or more. Smaller proportions use facilities at Tony Rose either occasionally (18%) or infrequently (15%).

The top used amenities at Tony Rose (with more than 100 responses each) are: A-rink during ice-in (65%), B-rink during ice-in (54%), the pool (38%), and food services (34%).

Outdoor Recreation

A large majority (96% or 470) of the 548 responding households use municipal outdoor recreation facilities and parks in the Town of Orangeville.

Almost two-thirds of 470 responding households (61%) use outdoor facilities or parks in the Town of Orangeville as part of organized recreation activities (e.g., soccer, baseball, tennis), and the remaining 39% do not.

Baseball and soccer were by far the most frequently reported organized outdoor recreation activities in which households participate, at 49% and 46%, respectively. Other activities reported by more than ten households included lacrosse, slo-pitch, tennis, softball and 3-pitch.

The most frequently used parks for organized activities are Rotary/Idyllwilde Parks (63%), Princess of Wales Park (48%), and Orangeville Lions Sports Park (41%). A large majority of 470 responding households (90%) use outdoor facilities or parks in the Town of Orangeville for unstructured activities (such as pickup basketball, socializing, dog walking, photography, community gardening, and using the playgrounds and splash pads). The most common reasons reported for not using the parks included lack of time (35%), and lack of interest (29%).

Fendley Park, Rotary/Idyllwilde Parks, and Every Kids Park were reported as the three most frequently used parks for unstructured activities (12%, or between 107 and 109 households). All other parks noted are each used by 45 households or less.

Program/Activity Needs and Interests

About half of 548 responding households (53%) think the Town of Orangeville should provide a wider range of recreation programs/activities.

The balance of respondents were either unsure (26%) or do not think more programs/activities are needed (22%).

Of the respondents who reported a need for a wider range of programs/activities, the three largest proportions indicated the need for both sport/active and non-sport programs for each of the following: children between the ages of 6 and 13 years (70%); families/all ages (56%); and adults aged 25 to 54 years (48%).

Of the 241 respondents who identified a specific group that is most in need of additional recreation programming, the most frequently selected was teenagers between the ages of 14 and 17 years (46%). This group was followed by children 13 years of age and younger (36%), and adults 18+ years of age (29%).

In regard to delivering future programs, over half of respondents (59%) would prefer the Town to place equal emphasis on scheduled and drop-in programs/activities.

Participation in Recreation Programs Outside Orangeville

Slightly less than half of respondents (46%) indicated they or members of their household participate in organized sports in other communities. The four most frequently noted activities were hockey (23%), softball/baseball (15%), swimming/pool activities (12%), and soccer (10%). All other activities mentioned comprised 4% or less of the total mentioned.

The largest proportion of responses (43%) did not specify the name of the community to which household members travel for these programs. The most frequently identified communities were Caledon and Mono (each 7%), and Brampton (6%).

Need for Additional Recreation Facilities

Two-thirds (67%) think the Town needs additional indoor or outdoor recreation facilities to serve existing or future population, with the largest portion agreeing that indoor facilities are most needed (70%).

The three top most needed facilities were ice pads (26%), swimming pools (23%), and ball fields (23%).

A large majority of residents (82%) indicated support for developing new Town facilities in a

way that serves both local, community activity needs as well as attracting sporting events, tournaments and activities to Orangeville on a larger scale. The balance of respondents were either unsure (10%) or did not agree with this approach to facility development (9%).

Just over half of resident respondents (52%) either opposed or were unsure about the Town developing a new outdoor space designed to host community and visitor attractive special events.

Events

Respondents reported attending the following events:

- Christmas in the Park: 81%
- Blues and Jazz Festival: 71%
- Santa Claus Parade: 69%
- Orangeville Rotary Rib Fest: 63%
- Canada Day at Alder: 38%
- Family Day at Alder: 23%

Financial Support for Service Development

The majority of resident respondents were opposed to both options related to increasing property taxes to provide new or improved recreation services in the Town of Orangeville (74% and 63%). Over half favoured paying more user fees for this purpose (58%).

Additional Comments

The following is a summary of comments provided by respondents at the end of the survey.

Parks

- Many comments requesting upgrades to Rebecca Hills Park, such as more lighting, better play equipment, a splash pad, soccer nets, full basketball court, ice rink, and trails connecting the community to the park.
- Additional park space or playground equipment for Spencer/Sandringham area, downtown core/First Street
- Playgrounds for toddler and preschool aged children, and shade structures
- A large park for gatherings, sports, holiday events, such as Harrison Park in Owen Sound

Trails

- All trails do not need to be paved
- Need trails and pathways in neighbourhoods east of Highway 10
- Need to improve linkages between trails to create a more complete network
- Many commenters expressed that they love the trails and use them often (particularly at Island Lake), but would like more trails and better connectivity
- Develop the rail trail to connect to other municipalities

Accessibility

- Family washrooms at Tony Rose

 Clear paths in parks all year round to allow passage with stroller

Environment

- Reduce tree removal when developing parks - very disappointed by loss of mature trees at Every Kids Park
- Please consider residents opinions when selecting areas for naturalization

Programs and Activities

- Would like to see more support for soccer, including winter training space
- Quality of swimming and dance programs has dropped significantly, no longer enroll in them. There used to be flexibility in the programs if lessons were missed they could be refunded or made-up but not anymore. Staff seems unhappy and over worked
- Excellent swimming resources
- Town has always been awesome in creating a platform to raise child athletes
- Many commenters noted the need for more swimming lessons (programs are either not available or full) and pool space. Alder pool is too crowded during lessons
- Ice time (for women's hockey in this case) is too expensive
- Basketball at Saputo has narrow age limits

- Many adult programs are offered during the day - should expand offerings in the evening for working adults.
- Schedule children's programs in the evening - soccer and multi-sport for 4 and 5 year-olds is always scheduled during the day or afternoon, and working parents are unable to enroll their children
- Programs should reflect changes in diversity
- More free skates and swims
- Orangeville's existing programs are pretty robust. We are grateful and appreciative.
- More drop-in programs: yoga, fitness, pool, squash, raquet ball etc.
- More drop-in shinny times for teens (boys and girls)
- Have equal offerings for boys and girls, particularly for teen girls

Service Delivery

- Parks and Rec programs and facilities are a major contributor to the quality of life in any town. Enhancement to these programs will enhance the town itself.
- Frustrating when we've signed up for a program or rented a space and the Town calls us and cancels or asks us to rearrange

- Improvements to online registration portal such as the ability to subscribe to programs and be notified if there is a cancellation/change
- Same price for resident and nonresidents
- Orangeville residents should have the chance to register for programs before registration is opened to non-residents.
- Many commenters noted that taxes are extremely high in Orangeville and that they should not be further raised to facilitate parks and recreation; the funding should come from elsewhere.
- User fees for programs are too high, can be unaffordable for families. If reduce fees, will see increased enrollment
- The process to book ice is difficult must send an e-mail and then wait days for a response.
- I love this Town. Parks and programs are well planned.
- I think the Town should prioritize more schools and roads rather than recreation.

Events, Tourism and Tournaments

- Plot of land behind Zehrs along 3rd
 Street: Connect this with Rotary Park
 and develop them as a tournament
 facility for football, soccer, and lacrosse.
- Need a facility with four high-quality diamonds to host baseball tournaments

- Opportunities for sports tourism are being lost due to lack of hotel accommodations
- Town needs a central downtown square to act as the heart of the Town
- Town needs to offer more events to generate a greater sense of community

Indoor Facilities

- Alder was poorly designed, with the entrances to the pool, gymnastics centre, library, and arena poorly conceived. Parking lot was badly designed, and the concessions stand is in the wrong location.
- Need a new pool in addition to Alder for swimming lessons and to support the rapidly growing Otters Swim Club. The Club has over 200 member families, many of whom volunteer and have developed expertise in event organization and technical skills to support competitions. Competition grade facilities will allow us to bring hundreds of visiting families to Orangeville for multi-day events from October to August.
- Need better facilities for soccer including an artificial turf field and indoor facilities
- Ensure that concessions stands are open when there are tournaments and games in progress.
- Too much ice, too little lacrosse facilities

- The Town, Orangeville Minor Baseball, and the Agricultural Centre should team up to create indoor batting cages
- Indoor facilities should be kept in better repair
- Keep the Alder library
- Invest in a sports dome with turf field: A board member of the Orangeville Minor Soccer league commented that the league has funding to help build and/or operate a new indoor turf facility
- Do not close Tony Rose pool. Rebuild it from scratch. We need two lap pools with 8 lanes.
- Location of Tony Rose is important as it is very accessible to many
- Consider adequate parking when designing facilities with new programming
- Town needs a multi-use gymnasium: Volleyball, basketball, badminton etc.
- Consider the option of bringing in the YMCA
- Consider a climbing wall

Outdoor Facilities

 Ball diamonds are severely lacking. Need more diamonds, and upgrades to existing diamonds including better benches for players and spectators and shaded dugouts

- Replace screenings at Princess of Wales diamond, players cannot slide without injury
- Town has done a great job of improving parks and Tony Rose since 2006
- Need more basketball facilities
- Need outdoor lacrosse fields
- Outdoor pool would be nice
- A paved pump track
- Outdoor skating rink or trail would be used by many residents
- Outdoor facilities need to be adequately lit to allow programming in the evening
- More tennis courts are needed

Appendix B: Inventories



Appendix B: Inventories

Outdoor Major Parks

	Alder Parklands	Idyllwilde Park	Rotary Park
Accessible Playground			1
Ball Diamond	1	1 - small/ medium, lit 1 - tball, unlit	
BMX Park	1	2- large, lit	
Outdoor Rink		1	
Parking Lot	1	1	1
Picnic Shelter		1	1
Playground Equipment			1
Skateboard Park			
Soccer Pitch	5 - mini, unlit		1 - major, lit
Tennis Court		Unlit - 1	Lit - 4
Trails	1		1
Washroom/ Changeroom			1

Table B-2: Major Parks

Community Parks

	Fendley Park	Harvey Curray Park	Kaycee Gardens	Orangeville Lions Park	Murray's Mountain	Off- leash Dog Park	Princess of Wales Park	Springbrook Park
Accessible Playground		1					1	
Ball Diamond							1 - large, lit	1- large, lit 2- small, unlit
Bridge/ Boardwalk			1					
Concessions								1
Gazebo			1					
Multi-Sport Court				1				
Outdoor Fitness Equipment			1	1				
Outdoor Rink				1			1	1
Parking Lot	1	1		1			1	
Picnic Shelter	1			1				
Playground Equipment	1		1	1				
Soccer Pitch	1 - minor, unlit			1 - major, lit 2 - minor, unlit	2- minor, unlit		1 - minor, unlit	
Splash Pad	1	1						
Trails	1		1					
Washroom/ Changeroom	1	1		1				

Changeroom

Table B-3: Community Parks

Neighborhood Parks

	Erindale Park	Kin Family Park	Mother Teresa Park	Myr Morrow Park	Parkinson Park	PH 9/10 Park	Rebecca Hills Park	Ryan Meadows Park
Ball Diamond			1 - Junior, unlit				1 - scrub play, unlit	
Bridge/ Boardwalk	1							
Gazebo								
Multi-Sport Court		1 - half- court basketball		1	1			
Outdoor Rink								
Playground Equipment	1	1	1	1	1	1	1	
Tennis Court		1						
Soccer Pitch			1 - minor, unlit					
Trails	connection to informal dirt bike trails							

Table B-4: Neighborhood Parks

Natural Areas

	Dragonfly Park
Bridge/ Boardwalk	1
Educational Pavillion	
Gazebo	
Trails	

Table B-5: Natural Areas

Urban Greens

	Alexandra Park	Bennett Street Parkette	Cedarstone Park	Credit Lake Park	Morrow	Island Court Park	Karen Court Park	Maywood Park
Accessible Playground	1							1
Bridge/ Boardwalk								
Gazebo	1							
Cultural Features	1							
Multi-Sport Court							1	
Playground Equipment			1	1	1			
Trails	connection to informal dirt bike trails							
	Mill Street Park	Railway Parkette	Ridgewoo Park	od Tweedy Parkette	-	rk Cre	alsh scent ark	Young Court Parkette
Bridge/ Boardwalk	1							
Cultural Features		1						
Program Equipment			1	1	1		1	1

Table B-6: Urban Greens

Off-Road Trails

	East Entrance & Boardwalk	George Douglas Trail	Hansen Boulevard Trail	Amelia Street Trail	Credit Meadows Trail
Location	Dragonfly Park	Rotary Park	Maywood Park	Amelia Street West	Manora Creek
Length	320m paved multi-use	1.6km paved multi-use	840m paved multi-use	230m paved multi-use	440m paved multi-use
Bridge/ Boardwalk	1	N/A	N/A	N/A	N/A
Pavillion	1 interpretive pavillion	N/A	N/A	N/A	N/A
Rest Stops	Yes	Yes	N/A	N/A	N/A
Parking	N/A	N/A	N/A	N/A	N/A
Connections	Tramner Trail	Hansen Boulevard Trail Vicci Baron Lakeside Trail	George Douglas Trail Credit Meadows Trail	Hansen Boulevard Trail	Breden Parkway Wiidvale Court Victor Large Way Hansen Boulevard Maywood Park

Table B-7: Off-Road Trails

Off-Road Trails Continued

	North West Orangeville Trail	Broadway Trail	Mill Creek Trail
Location	West of Hansen Boulevard to South of Preston Dive	Diane Drive to C Line	Montgomery Blvd to Hunter Road
Length	2.5km paved multi-use	700m paved multi-use	2.3km paved multi-use
Bridge/ Boardwalk	N/A	N/A	N/A
Pavillion	N/A	N/A	N/A
Rest Stops	N/A	N/A	N/A
Parking	N/A	N/A	N/A
Connections	Parkinson Crescent Park Ryan Meadows Park Preston Drive	N/A	Fendley Park Riddell Road Trail C-Line Trail

Conservation Trails

	Length	Bridge/ Boardwalk	Pavillion	Washroom	Parking	Connections				
Island Lake Consevation Area										
Vickii Baron Lakeside Trail	8.2km paved accessible multi-use	8	3+	N/A	Yes	George Douglas Trail				
Sugar Bush Trail	2.3km rugged nature trail	N/A	N/A	N/A	N/A	Maple-Beech Forest				
Memorial Forest Trail	1.9km	N/A	N/A	N/A	N/A	Former Meadowland + Nut Plantation				
		Upper Cred	lit Conservat	ion Area						
Tramner Trail	2.6km mowed grass trail	N/A	N/A	N/A	Yes	Credit River Dragonfly Park				
C.P. Rail Trail	112km granular motorised/ non- motorised	N/A	N/A	N/A	N/A	N/A				

Table B-8: Conservation Trails

Conservation Trails Continued

	Length	Bridge/ Boardwalk	Pavillion	Washroom	Parking	Connections				
Monora Park										
Red Trail	7.5km ski only trail (winter)	N/A	1	1	Yes	Blue Trail, Yellow Trail, Orange Trail, Purple Trail Green Connecting Trail				
Yellow Trail	4km ski only trail (winter)	4	1	1	Yes	Red Trail, Blue Trail, Orange Trail, Purple Trail Green Connecting Trail				
Orange Trail	3km ski only trail (winter)	N/A	1	1	Yes	Red Trail, Yellow Trail, Blue Trail, Purple Trail Green Connecting Trail				
Blue Trail	2km ski only trail (winter)	N/A	1	1	Yes	Red Trail, Yellow Trail, Orange Trail, Purple Trail Green Connecting Trail				
Purple Trail	1.5km ski only trail (winter)	N/A	1	1	Yes	Red Trail, Yellow Trail, Orange Trail, Blue Trail, Green Connecting Trail				
Green Connecting Trail	N/A	N/A	N/A	1	Yes	Red Trail, Yellow Trail, Orange Trail, Blue Trail, Purple Trail				

Programs

		SEI	NIC	RS		/	٩DI	JLT		FA	MII	_Y	S	PR CH(E- 00	L		Cŀ	HILC	ORE	N	
	Culture	Fitness	Sport	Learning	Social	Culture	Fitness	Sport	Learning	Culture	Fitness	Intergenerational	Culture	Sport	Learning	Camps	Culture	Sport	Fitness	Social	Learning	Camps
Orangeville		х		х	х		х	х			х		х	х	х	х	х	х	х	х	х	х
Clarington	х	х		х	х	х	х				х		х		х		х	х	х		х	х
Lindsay		х	х	х	х	х	х				х			х		х			х		х	х
Brantford		х	х	х	х		х	х	х	х	х		х	х	х		х	х			х	х
Stratford	х	х	х	х	x			х								х						х
Woodstock	х	х	х	х	х			х			х	х	х	х		х	х	х			х	х
Bradford	х	х	х		x	х	х	х	х		х		х	х	х	х	х	х			х	х
Orillia		х	х	х		х	х	х	х		х		х	х	х	х	х	х	х		х	х
Halton Hills	х			х	x	х	х	х			х	х	х	х		х	х	х		х	х	
Caledon		х	х		х			х	х	х	х		х	х	х	х	х	х		х	х	х
Georgina	x		х	х	x		х	х			х		х	х	x	х		х	х	х	х	х
St. Thomas						х		х					х	х		х	х	х				х

Table B-9: Programs

camps: summer camps, P.A. day camps, march break camps, holiday camps, etc. fitness: zumba, yoga, HIIT, parent & toddler fitness, martial arts, tai chi, etc. culture: art, crafts, painting/drawings, dance, cooking, photography, etc. sport: basketball, hockey, soccer, baseball, volleyball, tennis, pickleball, etc. **social:** games/gaming, book club, spa night, bowling, etc. learning: special interest, language, entrepeneurship, gardening, leadership, etc. intergenerational: yoga, aquafit, story time, taekwondo, etc.

Indoor Facilities

Facility	Total # Provided	Owner/Operator	Location
Ice pads	4	Town	2- Alder; 2- Tony Rose
Pools	3	Town	2- Alder; 1-Tony Rose
Gymnasiums	10	Town, School Board	1- Alder; 9- schools
Walking track	1	Town	Alder
Fitness room	1	Town	Alder
Large multi- purpose rooms	1	Town	Alder, Saputo Centre
Small multi-purpose rooms	10	Town	8 - Alder; 2- Tony Rose
Classrooms	4	School Board	
Banquet Hall	1	Town	Tony Rose
Seniors Centre	1	Town/District Seniors Centre	Seniors Centre
Youth Centre	1	The Door	
Concessions	3	Town/Theatre Orangeville/ Community Living Dufferin	Alder, Tony Rose, Opera House
Social gathering space	1	Town	Town Hall Atrium
Gymnastics club	1	Twisters Gymnastics & Tumbling Club	Alder
Libraries	2	Town	Alder, downtown
Performing Arts Venue	3	Town/Theatre Orangeville (1), Credit Valley Conservation(2), Westmister United Church(3)	 Opera House Island Lake Church space

Table B-10: Indoor Facilities

Comments

Alder size: 200'x85'; Tony Rose size: 185'x85'

Alder: 6-lane, 13m x 25m; 1 leisure with water slide; Tony Rose: 6-lane, 13m x 25m

Alder: Saputo Centre has a non-regulation small-sized gym, 7 elementary school gyms; 2 high school double gyms

In Alder, above Green Rink. 188m/619ft

In Alder, currently shared with Humber; spin bikes belong to the Town; rest of equipment belongs to Humber. Used by Town for spin classes and Otters Swim Club for training

Saputo has 1 large at 5,000 sf. with a court for pickleball, badminton, floor hockey, and three-on-three basketball

Alder: Saputo has 2 small/medium rooms that can accommodate a variety of health and fitness program offerings; and 6 smaller spaces can accommodate between 8 and 70 people

CSB Classrooms: not all are available; type of use is reviewed

Tony Rose, warming kitchen

Contains a main hall, lounge, fully equipped kitchen and a multipurpose room;

Concessions at Alder and Tony Rose are operated by Community Living Dufferin

Used for Town events, not available for general public bookings

Space in Alder is leased to club

- 1. Opera House, seats 273
- 2. Island Lake, Floating Outdoor Stage
- 3. Church space, seats ~300

Appendix C: Comparative Analysis



Appendix C: Comparative Analysis

Municipality	Population (2016)	Land area (km2)
Orangeville	28,900	15.6
Bradford West Gwillimbury	35,325	201.0
Brantford	97,496	72.5
Caledon	66,502	378.6
Clarington	92,013	611.3
Georgina	45,418	287.8
Halton Hills	61,161	276.3
Lindsay/ Kawartha Lakes (KL)	20,713 (Lindsay), 75,423 (KL)	15.6 (Lindsay), 3059 (KL)
Orillia	31,166	28.6
Stratford	31,465	27.0
St.Thomas	38,909	35.5
Woodstock	40,902	43.8

Table C-1:Name, population and land area
of municipalities included in this
comparative research

Introduction

This research was undertaken to provide information on parks and recreation facilities in municipalities comparable to Orangeville. The data collected here will be used to help inform recommendations in the final Master Plan.

Municipalities were chosen to be part of this comparison based on having a relatively similar population size and land area to Orangeville, and being located in southern Ontario. Further consideration was given to including municipalities that may act as the recreational service centre for surrounding municipalities. In consultation with staff of the Town of Orangeville, 11 municipalities were chosen (see table C-1). Some municipalities have considerably larger populations and/ or land areas than Orangeville (in particular Brantford, Caledon, Clarington, Georgina, Halton Hills and Bradford (land area only)), but were deemed suitable for comparison for a number of reasons including acting as a service centre for surrounding municipalities, and still being small enough to not be considered a 'large' municipality. In the following pages, Orangeville is compared to all 11 municipalities, but extra attention is given to the four municipalities most similar to Orangeville in population and/or land area: Bradford (population 35,325; area 201 km2), Orillia (population 31,166; area 28.6 km2) Lindsay (population 20,713; area 15.6 km2), and Stratford (population 31,465; area 27 km2).

The 11 municipalities were contacted by phone from November 2019 to January 2020. The consultant explained the purpose of this study and why their municipality was chosen, and asked if they were willing to complete a questionnaire on their parks, facilities, and programs. Ultimately, two municipalities (Clarington and St. Thomas) submitted completed surveys, and their data was used as-is in this report. The rest either declined or agreed, but did not submit. To obtain data for the municipalities that did not submit, we conducted internet research, using data available on municipal websites, crossreferenced with other sport/community group websites and google satellite imagery.

General limitations to this type of data collection include out-dated information, limited visibility on google satellite, and differences between municipalities in terminology and measurements used to describe amenities/facilities. These and other limitations are discussed in more detail in the following sections.

This report presents the raw data obtained, without analysis or interpretation. Discussion of these data, and how they relate to recreation and parks in Orangeville is contained in the body of the Master Plan in the relevant sections (3.0 Programs & Events, 4.0 Facilities and 5.0 Parks).

	lce Pad	Lane Pool	Leisure Pool	Gym	Fitness Centre	Dance/ fitness studio	Multi- purpose rooms	Library	Banquet Hall
Orangeville	4	2	1	0.5	0	0	8	2	1
Bradford West Gwillimbury	4	1	1	1	1	0	10	1	0
Brantford	6	2	1	5	2	3	14	2*	0
Caledon	5	2	0	1	1	0	18	6	2
Clarington	5	1	2	1	1	1	26	4	2
Georgina	3	1	1	1	2	0	7	3*	13
Halton Hills	7	3	1	0	0	0	10	1*	8
Lindsay	2	1	1	0	1	1	2	1	3
Orillia	3	1***	0	2***	1***	0	11***	1	3
Stratford	4	1	1	1	0	0	2	1	1
St.Thomas	3	0	1	1	0	0	9	1	1
Woodstock	3	1	1	1	0	0	2	1	2
Average	4	1.3	0.9	1.2	0.8	0.3	10	2	3
Median	4	1	1	1	1	0	9.5	1	2

Table C-2: Key indoor facilities in each municipality

* with makerspace

Total tally for program rooms and meeting/board rooms, most available for rent *Opening 2020

Indoor Facilities

Table C-2 displays the total quantity of key indoor facilities provided by each municipality, including ice pads, lane pools, leisure pools (including therapy pools), gymnasiums, fitness centres (with cardio or weight machines etc.), dance/fitness studios, multi-purpose rooms, libraries, and banquet halls.

In the library column, numbers with a single asterix indicate the presence of a makerspace. Numbers provided for multi-purpose rooms represent a total tally for multi-purpose, program and meeting/board rooms, with most available for rent. Due to differences between municipalities in terminology and the types of rooms provided, it was not possible to determine accurate numbers for each type of room (multi-purpose, program and meeting/ board rooms) separately. Numbers for Orillia include a new facility that is scheduled to open in Spring 2020.

The range of numbers for these facilities are generally comparable to Orangeville. Caledon (population 66,502; area 378.6 km2) and Halton Hills (population 61,161; area 276.3) are exceptional in terms of ice pads, pools, libraries and other specialty services not included in the table.

Caledon for example, is the second largest municipality by area in this analysis, which partially explains the provision of more library branches to serve the dispersed population.

In addition to the facilities shown in the table, the Caledon Centre for Recreation and Wellness offers amenities not seen at other recreation centres in this analysis, including two climbing walls, an indoor youth centre with indoor skate park and lounge, fully-accessible sensory garden, and a Snoezelen sensory room. This centre can be reached from Orangeville by car in approximately half an hour.

Halton Hills is unique in that it has three municipal lane pools, where the majority provide one (with Orangeville and Brantford having two). The three lane pools are located in distinct facilities, two at community recreation centres, and the third,

the Georgetown Indoor Pool, is attached to the Georgetown District High School. This pool serves as the primary training location for community swim teams, including the Georgetown Waves (Special Olympics), Halton Hills Blue Fins and the Halton Hills Synchronized Swimming Club. The pool is not open for recreational use, however, the Town operates advanced lifesaving and aquafitness programs from this facility.

Of the 11 municipalities, four provide indoor artificial turf fields: Clarington (1), Woodstock (1), Bradford (1), and Georgina (2 fields, in one facility). In Bradford, the field is a joint partnership between the Town and Bradford Sports Dome, a private entity.

Overall, the facilities provided in Orangeville are in the same range as comparable municipalities, with Orangeville providing equal or slightly more ice pads and lane pools than the average/median, and slightly fewer gymnasiums, fitness centres, and multi-purpose rooms than the average/median.

	Ball Diamonds	Soccer Fields	Artificial Turf	Tournament Facilities*
Orangeville	9	9	0	No
Bradford West Gwillimbury	8: 5 softball, 3 junior	20: 4 mini, 7 intermediate	0	Yes
Brantford	26: 15 softball, 11 hardball	9: 1mini	2	Yes
Caledon	19	38: 12 mini, 10 micro	0	Yes
Clarington	32	56: 28 mini	1	Yes
Georgina	16: 3 softball, 5 youth	22: 14 mini	1	Yes
Halton Hills	21	31: 12 mini	1	Yes
Lindsay	9	10: 1 mini	0	No
Orillia	8	12: 6 mini	1	No
Stratford	8	6	0	Yes
St.Thomas	21	50: 28 mini	0	No
Woodstock	19	24: 10 mini	0	Yes
Average	15.5	23.9	0.5	NA
Median	17.5	21	0	NA

Table C-3: Outdoor facilities available for sport program bookings

* Tournament facilities refers to a conglomeration of 3 or more playing spaces as well as support services such as bathrooms, parking, seating, and possibly concessions.

Outdoor Facilities

Table C-3 compares the number of outdoor facilities available for booking by sports clubs: ball diamonds, soccer fields, artificial turfs, and tournament facilities.

Obtaining detailed information on these outdoor facilities using internet searches and google maps presented some challenges. For one, ball diamonds listed on municipal websites were often not identified by size (e.g. t-ball, junior, adult), sport (e.g. softball, hardball, slo-pitch), or diamond quality for play (e.g. scrub play, lit, unlit etc.). Additionally, actual measurements of diamonds and fields can vary from field to field.

For a detailed comparative analysis of diamonds, this information would be required, but for the purposes of this report, the sum total of all ball diamonds regardless of size, sport or quality was compared. There is a large range between municipalities, with Clarington (population 92,013; area 611.3 km2) having the most diamonds (32), and Bradford (population 35,325; area 201 km2), Orillia (population 31,166; area 28.6 km2) and Stratford (population 31,465; area 27 km2) having the least (8). Orangeville and Lindsay (population 20,713; area 15.6 km2), have 9 diamonds each. Considering the populations and land areas of Bradford, Orillia, Stratford, and Lindsay, which are the closest to Orangeville, it appears that Orangeville's provision of ball diamonds is in line with what similar municipalities provide, if we exclude the rest of the municipalities in this study with larger populations and land areas.

Determining numbers for soccer fields presented similar difficulties as ball diamonds,

in that field size (e.g. micro, mini, youth, adult) and usability (e.g. lit or unlit) was not often specified on municipal websites, so we have relied on the sum total of fields in this analysis. Orangeville has 9 fields, and again the municipalities closest to Orangeville in population and land area also have similar field numbers: Stratford (6); Orillia (12); and Lindsay (10). In this case Bradford has an exceptionally high number of fields relative to population and area (20), and Brantford has an exceptionally low number of fields (9) relative to population (97,496) and land area (72.5 km 2). As with ball diamonds, Clarington has the highest number of fields with 56. The rest of the municipalities' field numbers range from 22-50, in line with their higher population and land areas.

In this analysis, a facility with parking, seating, washrooms/port-o-lets, and three or more fields or diamonds of similar sizes are considered to be tournament facilities. By this definition, Rotary/Idyllwilde Park in Orangeville is not a tournament facility because although there are three diamonds, each is different size (large, small/medium, and t-ball), so could not accommodate tournament play on all three diamonds simultaneously. The majority of municipalities have a tournament facility. However, again narrowing it down to the smaller municipalities, Bradford (yes), Stratford (yes), Orillia (no), Lindsay (no), and Orangeville (no) the majority do not have a tournament facility. Bradford's tournament facilities include Lion's Park and Joe Magani Park, each having three ball diamonds. In Stratford, the Outdoor Soccer Complex has four fields.

	Playground	Splash pad	Bike skills	Skateboard Park	Basketball court	Tennis	Pool	lce rink	Bandshel
Orangeville	26	2	1	1	5 (2 half)	6	0	4	1
Bradford West Gwillimbury	21	5	1	1 (joint with Bike skills)	9	3	0	2	0
Brantford	68	5	1	3 (1 is indoor)	8 (3 half)	10	2	22*	0
Caledon	49	4	0	1	7 (1 half)	22	0	3	0
Clarington	52	16	0	4	24 (13 half)	19	1	0	0
Georgina	31	3	0	2	6 (3 half)	7	0	2	0
Halton Hills	41	3	0	2	6	14	0	3	0
Lindsay	19	1	0	1	6 (4 half)	4	0	8	0
Orillia	27	5	0	1	5	10	0	9	1
Stratford	28	1	0	1	0	8	2	2	2
St.Thomas	22	1	0	1	11	4	1	3	1
Woodstock	31	3	1	1 (joint with Bike skills)	4	9	2	0	0
Average	34.5	4	0.3	1.5	7.5	9.6	0.6	4.9	0.4
Median	29	3	0	1	6	8.5	0	3	0

Table C-4: Key amenities available at parks in each municipality

*Provided by the City of Brantford, joint maintenance with volunteers.

Key Park Amenities

Table C-4 displays the quantities of key park amenities found in each municipality. All of the amenities listed in the table except for one, basketball courts, were typically listed on the municipalities' parks websites. For this reason, google satellite was relied on more heavily to obtain numbers for outdoor basketball courts. The number does not include basketball nets at schools.

Playgrounds are the most prevalent park amenity, with Lindsay (population 20,713; area 15.6 km2) having the least (19) and Brantford (population 97,496; area 72.5 km2) having the most (68). Orangeville, with 26 playgrounds, has less than average (34.5), but is close to the median (29). Again, if comparing only to Orangeville's most similar counterparts (Orillia, Stratford, Lindsay and Bradford), Orangeville's provision of 26 playgrounds is exactly the median.

Numbers of splash pads typically ranged between 1 and 5, with Clarington (population 92,013; area 611.3 km2) being an outlier with 16 splash pads. Orangeville's 2 splash pads are below the average (4) and median (3).

Orangeville has fewer tennis courts than most municipalities, including those most similar to Orangeville (Orillia, Stratford, Lindsay and Bradford). Orangeville has 6 tennis courts, while the average number of courts is 9.6, and the median is 8.5. Likewise, Orangeville has fewer basketball courts than comparable municipalities, although the number of courts in Orangeville (5, with 2 of those being halfcourts), is close to the average (7.5) and median (6). Larger or more specialized amenities such as bike skills parks, skateboard parks, outdoor pools, and bandshells were relatively uniform across municipalities, with the averages and medians being close to zero (0). Skateboard parks were the most numerous, having an average of 1.5 and median of one (1), and again Clarington is an outlier with 4 skateboard parks. Orangeville's numbers fall along the averages/medians for bike skills and skateboard parks, outdoor pools, and bandshells.

Orangeville has an ample supply of outdoor rinks (5, which includes skating at Island Lake Conservation Area). On average, the municipalities studied offer 4.9 rinks, with a median of 3. The outlier in this case is Brantford with 22 rinks - however all of these rinks are volunteer supported, with City staff monitoring them weekly. The locations of these rinks are fixed, and are listed on the City of Brantford website, with considerable City support in their maintenance, so it was determined to include them in this count. However, it should be noted that for the rest of the municipalities, the numbers include only municipal rinks, as it is not known if, or how many, volunteer run rinks are provided.

Overall, Orangeville's park amenities are typical, and close to the averages and medians. Orangeville has comparably lower numbers of splash pads, basketball courts, and tennis courts; and has a comparably higher number of municipally-run outdoor rinks.

	Park Types	Provision Targets	Total Parkland	Conservation Areas (CA)/Provincial Parks (PP)
Orangeville	 Major Parks Community Parks Neighbourhood Parks Urban Greens Natural Areas Trails 	1. 0.8 ha 2. 0.5 ha 3. 0.3 ha 4. 0.1 ha 5. 0.1 ha** 6. NA	1.8	Island Lake CA
Bradford West Gwillimbury	 Community Park Neighbourhood Park Parkettes Parkettes and Woodlots 	1. 1.0 ha 2. 1.0 ha 3. N/A 4. N/A	2	Scanlon Creek CA
Brantford	 City Parks Community Parks Neighbourhood Parks Parkettes/Urban Greens Waterfront/Natural Areas 	1. 0.5 ha 2. 2.0 ha 3. 1.0 ha 4. 0.1 ha 5. 0.8 ha	4.4	Brant CA
Caledon	1. Community and Neighbourhood Parks 2. Parkettes	1. 2.5 ha 2. 1 ha	3.5	Belfountain, Charles Sauriol Glen Haffy, Forks of the Credit River, and Albion Hills CAs
Clarington	 District Park Community Park Neighbourhood Park Parkettes 	1. 0.3 ha 2. 0.5 ha 3. 0.6 ha 4. 0.1 ha	2.4	Ganaraska Forest, Orono Crown Lands, Samuel Wilmot Nature Area Thune Park, Bowmanville Valley, Bowmanville Harbour, Stephen's Gulch CAs
Georgina	 Neighbourhood Park Community Park Village Greens 	1. 1.0 ha 2. 1.3 ha 3. 0.5 ha	2.8	Scanlon Creek C.A. Sibald Point Provincial Nature Preserve Duclos Point Provincial Nature Preserve
Halton Hills	1. Local Parkland 2. Non-Local Parkland	1. 1.2 ha 2. 2.5 ha	3.7	Silver Creek C.A.
Lindsay*	 Neighbourhood Park Community Park Major Parks and Scugog River Parks 	1. 1.8-4 ha 2. 6-10 ha 3. 0.8 ha	8.6-14.8	Ken Reid CA, Balsam Lake, Emily, QE II Wildlands, Indian Point, and Kawartha Highlands PPs

Table C-5: Park types and provision targets in each municipality

Park Types and Provision

This table summarizes the various park types and provision targets of the municipalities studied. It also lists other significant contributors to green space in the municipalities such as Conservation Areas and Provincial Parks. The municipalities in this table did not include Conservation Areas and Provincial Parks in their provision targets, so Island Lake was not included in Orangeville's numbers to facilitate comparison. Most municipalities use some variation of the same park type categories used in Orangeville, for example, they may use fewer categories, or adjust the name of a category (e.g. 'parkettes' in place of 'urban greens'). The 'Neighbourhood' and 'Community' parks designations are the most commonly used, by almost all municipalities. Major Parks (also called City, City-wide, District, or Regional Parks) appear in the majority of municipalities

	Park Types	Provision Targets	Total Parkland	Conservation Areas (CA)/ Provincial Parks (PP)
Orangeville	 Major Parks Community Parks Neighbourhood Parks Urban Greens Natural Areas Trails 	1. 0.8 ha 2. 0.5 ha 3. 0.3 ha 4. 0.1 ha 5. 0.1 ha** 6. NA	1.8	Island Lake CA
Orillia	1. Major Open Space 2. Community Park 3. Neighbourhood Park	1. N/A 2. 1.0 ha 3. 0.8 ha	1.8	Mara and McCrae CAs, Bass Lake PP
Stratford	1. Neighbourhood Parks 2. City Parks 3. Specialized Open Spaces	1. 1.0 ha 2. 1.5 ha 3. 2.5 ha	5	N/A
St.Thomas	 Regional/Community Park Neighbourhood/Sub- Neighborhood Parks 	1. 4.1 ha 2. 1.0	5.1	Dalewood CA, St. Thomas Elevated Park
Woodstock	 Neighbourhood Park Community District Park City Wide Facilities City Natural Park 	N/A	Unavailable	Pittock CA

Table C-5, continued

* Lindsay provision targets are for the whole of Kawartha Lakes

Orangeville Park Type	Orangeville Provision	Average Provision	Municipalities included in calculation
Major	0.78	0.9	Brantford, Clarington, Lindsay**, St. Thomas (regional/community)*
Community	0.5	2 (1.3 without Lindsay)	Bradford, Brantford, Caledon (Community/ Neighbourhood)*, Clarington, Georgina, Lindsay, Orillia, St. Thomas (regional/ community)*
Neighbourhood	0.3	1.1 (0.8 without Lindsay)	Bradford, Brantford, Caledon (Community/ Neighbourhood)*, Clarington, Georgina, Lindsay, Orillia, Stratford, St. Thomas (neighbourhood/sub-neighbourhood)*
Urban Greens	0.1	0.3	Brantford, Caledon, Clarington, Georgina, St. Thomas (neighbourhood/sub- neighbourhood)*
Natural Areas	0.1	0.8	Brantford

Table C-6: Comparison of Orangeville park type provision targets to the average provision of thosetypes in other municipalities.

*For designations that span two types (e.g. "Community/Neighbourhood") the provision target was split evenly between the two types for this calculation. For example Caledon's "Community/ Neighbourhood" park provision target is 2.5, so 1.75 was used for the separate "Community" and "neighbourhood average calculations.

(8); and Parkettes (or urban greens, or village greens) appear in half of the municipalities (6).

Orangeville is the only municipality to include trails in its park hierarchy, and is one of few to include a designation for natural areas (along with Bradford and Brantford). Other notable exceptions are Halton Hills, whose parks hierarchy includes two unique categories, 'local' and 'non-local' parkland; and Stratford which includes 'Specialized Open Spaces'. Overall, Orangeville's park type hierarchy is comparable to others.

Comparing provision targets across municipalities presents a number of challenges:

 It is not obviously apparent if the parkland targets provided here represent actual or aspirational numbers. Determining the actual quantity of each type of park in each municipality was beyond the scope of this exercise.

- Parks do not always fit cleanly into one category versus another, and a certain amount of subjectivity can be used to place a park in a given category, so what one municipality may consider a 'major' park, another may consider it a 'community' park and so forth. For example, Idyllwilde park in Orangeville could be considered a community park, but due to its proximity with Rotary Park, it was placed in the Major Parks category, because functionally, the two parks can be considered as one large park.
- Many of the municipalities combined categories, (for example St. Thomas' category for Neighbourhood Parks also includes 'sub-neighbourhood' parks (presumably similar to parkettes)), so the provision targets for these overlapping categories could be higher than for municipalities like Orangeville, that have separate categories for each type.
- Some municipalities do not provide provision targets for all park types, and without these numbers we cannot use them in comparisons

Given these limitations, it may be simpler to compare the total amount of parkland provided per 1000 people, although parks that fall under a category that has no target will not be counted in this exercise, so numbers will likely be lower than actual.

Using the data available here, the average amount of parkland is 4 ha per 1000 people (calculated excluding Woodstock which has

no targets, and taking the average number of the ranges provided by Lindsay). By this measurement, Orangeville, having a total of 1.8 ha/1000 people (not including Island Lake) is deficient in parkland. In order to better understand where this deficiency is occurring, Orangeville's provision targets have been compared to the average provision of those park types in other municipalities (Table C-6). Only municipalities that use that specific designation are included in the calculations (listed in the fourth column). In addition to the limitations of these data discussed previously, it should also be noted that the averages for Community and Neighbourhood Parks are inflated due to exceptionally high numbers for Lindsay (because it is for all of Kawartha Lakes), so an average excluding Lindsay has also been provided in the table. The comparison shows that Orangeville is deficient in all categories, but to a greater extent in Community, Neighbourhood, and Natural Areas (however, if we were to include Island Lake as a Natural Area, this category would not be considered deficient). Orangeville is only slightly deficient in Major Parks and Urban Greens.

Appendix D: Facilities



Appendix D: Facilities

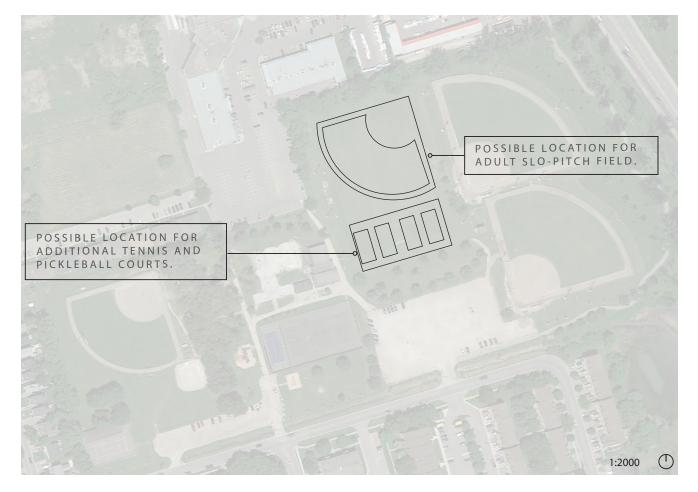


Figure D-1: Possible location of additional tennis and pickleball courts, and slo-pitch diamond as discussed in section 4 Facilities, p136.

Ball Diamond Supply and Primary Uses

Name	Class & Size	Lit	Unlit	Prime-time	Primary Uses/Comments
Municipal					
Rotary North	A - medium	х		M-F: 6:30 - 11pm; Sundays 11am - 2 & 6 - 9pm	adult slo-pitch
Rotary South	A - medium	х		M-F: 6:30 - 11pm; Sundays 11am - 2 & 6 - 9pm	adult slo-pitch
ldyllwilde 1	B - large	х		M-F: 6:30 - 11pm; Sundays 11am - 2 & 6 - 9pm	adult slo-pitch and minor softball
Idyllwilde 2	B - small		Х	M-F: 6:30 - 8pm	minor softball, t-ball
Princess of Wales	A - large	Х		M-F: 6:30 - 11	youth and adults; OHMBA
Springbrook 1	B - large		х	M-F: 6:30 - 8pm	OHMBA; owned by independent French ES and Town operates
Springbrook 2	B - medium		Х	M-F: 6:30 - 8pm	OHMBA; owned by independent French ES and Town operates
Springbrook 3	B - small		Х	M-F: 6:30 - 8pm	OHMBA; owned by independent French ES and Town operates
Mother Teresa	B - small		Х	M-F: 6:30 - 8pm	t-ball and junior rookie; OHMBA; behind St. Benedict ES
Total Municipal		4	5		
School					
St. Andrews	Medium		Х	M-F: 6:30 - 8pm	peewee (U13) practice;OHMBA
Credit Meadows North	Medium		Х	M-F: 6:30 - 8pm	softball, peewee practice; OHMBA
Credit Meadows South	Medium		Х	M-F: 6:30 - 8pm	rookie practice; OHMBA
Parkinson Centennial	Medium		Х	M-F: 6:30 - 8pm	practice; OHMBA
Total School			4		

Table D-1: Prime time use by diamond, as discussed in section 4 Facilities, p132.

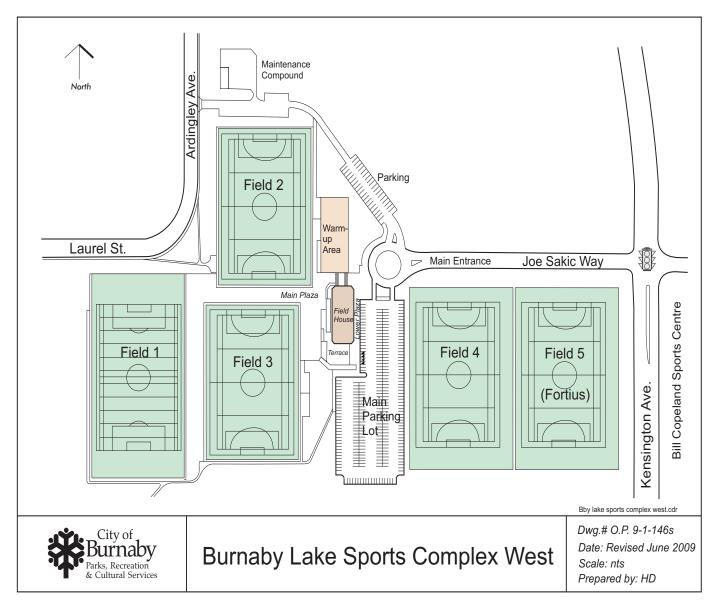


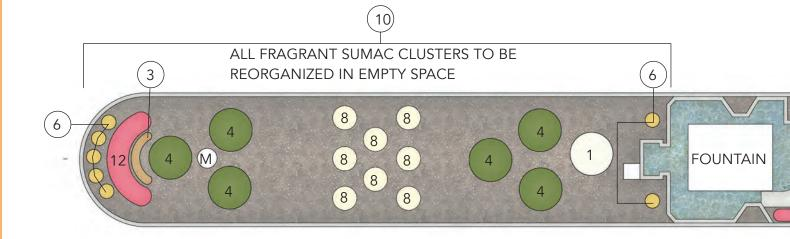
Figure D-3: Burnaby Lake Sports complex West, as discussed in section 4 Facilities, p170.

Appendix E: Broadway Medians



Appendix E: Broadway Medians

West Median (Fountain) - Plan





1. Amelanchier Serviceberry



2. Berberis Barberry



3. Calamagrostis × cutiflora 'Karl Foerster'



7. Heuchera Coral Bells



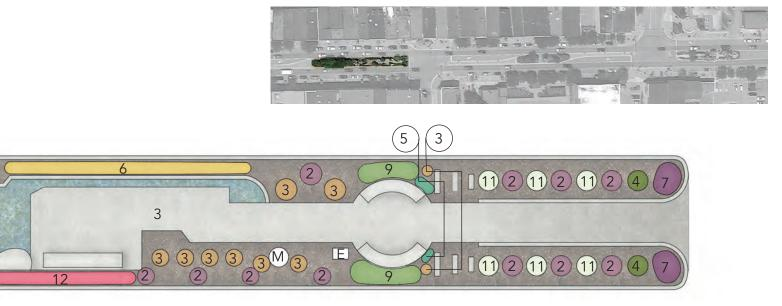


8. Hydrangea arborescens Smooth Hydrangea



9. Lonicera tatarica Bush Honeysuckle

Orangeville Recreation & Parks Master Plan





4. Cornus kousa Little Poncho Dogwood



KEY

5. Helictotrichon sempervirens Blue Oat Grass



6. Hemerocallis Daylilies



10. Rhus aromatica Fragrant Sumac



Spiraea betulifolia
 Birchleaf Spirea



12. Spirea Spirea



0

West Median (Fountain) - Elevation



PROPOSED



EXISTING

Orangeville Recreation & Parks Master Plan





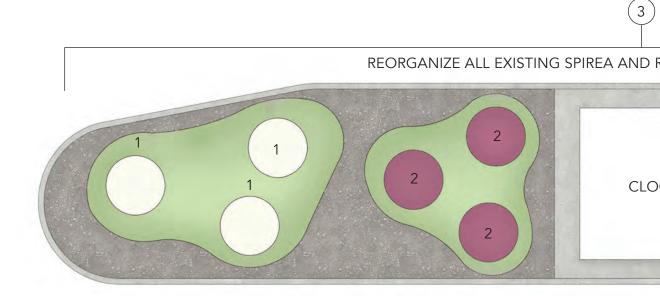
Figure E-2: West Median (Fountain) - Proposed Elevation



Figure E-3: West Median (Fountain) - Existing Elevation



Center Median (Clock) - Plan





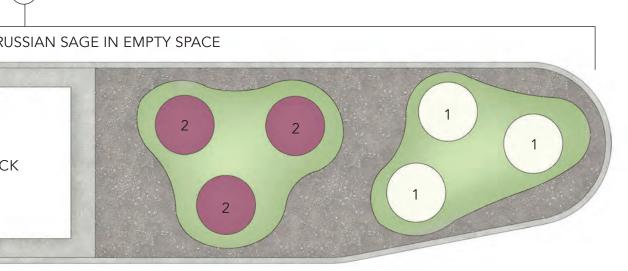
1. Amelanchier Serviceberry



Cotinus
 Smokebush

Orangeville Recreation & Parks Master Plan







4

Perovskia atriplicifolia
 Russian Sage





Figure E-4: Centre Median (Clock) - Plan



Center Median (Clock) - Elevation



PROPOSED



EXISTING

Orangeville Recreation & Parks Master Plan







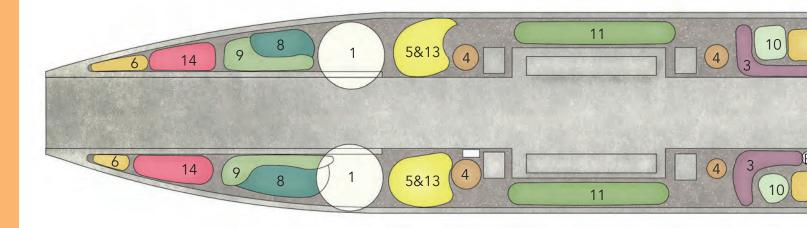
Figure E-5: Centre Median (Clock) - Proposed Elevation



Figure E-6: Centre Median (Clock) - Existing Elevation



East Median (Statue) - Plan





1. Amelanchier Serviceberry



2. Astilbe False Goat's Beard




3. Berberis Barberry



4. Calamagrostis × acutiflora 'Karl Foerster'



9. Hosta "Whirlwind"







10. Hydrangea paniculata "Little Lime"



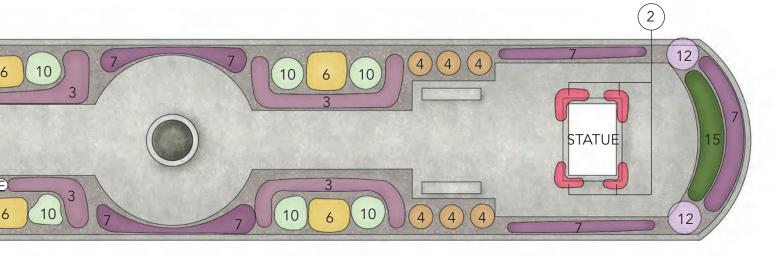
11. Lonicera tatarica Bush Honeysuckle

1 F

Figure E-7: East Median (Statue) - Plan 458 July 2020

Orangeville Recreation & Parks Master Plan







5. Echinacea Coneflower



6. Hemerocallis Daylilies



7. Heuchera Coral Bells



2. Perovskia atriplicifolia Russian Sage





13. Rudbeckia Black-Eyed Susan



14. Spirea Spirea

5m



15. Taxus baccata Yew

East Median (Statue) - Elevation



PROPOSED



EXISTING

Orangeville Recreation & Parks Master Plan




Figure E-8: East Median (Statue) - Proposed Elevation



Figure E-9: East Median (Statue) - Existing Elevation



Appendix F: Sample Park Policies

Appendix F: Sample Park Policies

Kingston Parks By-Law



City Of Kingston

Ontario

By-Law Number 2009-76

A By-Law To Provide For The Regulation Use Of Parks And Recreation Facilities Of The Corporation Of The City Of Kingston

Passed: August 4, 2009

As Amended By:

By-Law NumberDate PassedBy-Law Number 2012-106June 19, 2012By-Law Number 2020-50March 24, 2020

(Office Consolidation)

City of Kingston "Parks" By-Law Number 2009-76

Index

Index	Section
Definitions	1
Use of Parks	2
Prohibited Activities – General	5
Protection of Animals	6
Protection of Assets	7
Encroachment	8
Firearms and Offensive Weapons	9
Garbage	10
Camping	11
Signage	12
Permits	13
Special Events	21
Skating	22
Parking	24
Fees	26
Offences	27
Enforcement	30

By-Law Number 2009-76

A By-Law To Provide For The Regulation Use Of Parks And Recreation Facilities Of The Corporation Of The City Of Kingston

Passed: August 4, 2009

The Council of the Corporation of the City of Kingston hereby enacts as follows:

Definitions

- 1. In this By-Law:
 - a. "Barbecue" means a portable or fixed device designed and intended solely for the cooking of food in the open air, but does not include outdoor fireplaces and campfires
 - b. "City" means the Corporation of the City of Kingston, as represented by the commissioner or director overseeing the recreation and leisure department, their successors or delegates
 - c. "Park" means any land, owned, leased or controlled by the City, designated or used as parkland or as a trail, including gardens, playgrounds, sport fields and beach areas
 - d. "Special Event" means but is not limited to a festival, procession, march, drill, parade or other organized event
 - e. "Sports Field" means an area in a Park set aside for use in sports requiring an open field space

Use of Parks

- 2. The City may post signs respecting the hours during which a Park is opened or closed.
- 3. No person shall enter or use a Park where the entry or use is prohibited by notice.
- 4. The City may designate a park or part thereof as a place in which any activity is prohibited or restricted and shall provide signage to indicate the park or part thereof to which the designation applies.

Prohibited Activities - General

- 5. No person shall do, cause or permit any of the following:
 - a. add to, remove, destroy, defile or damage any fauna or flora, or any Park facility, structure, equipment or sign
 - b. obstruct, hinder or otherwise interfere with an authorized employee of the City or with any authorized peace officer while carrying out an investigation, making inquiries or performing his/her duties for the purposes of enforcing this By-Law
 - c. indulge in any violent, or threatening conduct, or use abusive language

- d. do anything in an area where signs have been erected pursuant to this By-Law prohibiting such activity
- e. create a nuisance or disturb other people
- f. plant a tree, unless authorized
- g. feed wild animals
- h. foul or pollute any fountain or watercourse
- i. cause injury or damage to any person or to property
- j. wash, clean, polish, service, maintain, repair, operate or Park any motorized vehicle unless authorized
- k. instruct, teach or coach any person in the driving or operation of a motorized vehicle
- I. transport across, launch or beach a boat in any Park except on a portion of land specified for such purposes
- m. allow a pet to run free except in areas designated for such purposes or unless authorized
- n. ride a horse unless authorized
- o. use a Barbecue except in areas designated for that purpose or as authorized
- p. play or practice golf or strike a golf ball unless authorized
- q. install or erect a fence, sign, bill poster or scoreboard unless authorized
- r. fly an powered, model aircraft; sail any powered model boat

Protection of Animals

- 6. No person shall:
 - a. disturb, injure, kill or trap any animal in a Park, unless authorized
 - b. touch, interfere with or remove any bird's nest, the eggs or the young birds contained therein

Protection of Assets

- 7. No person shall:
 - a. injure, deface or remove any property including a tree, plant, soil, sand, rock or gravel or any structure, unless authorized
 - b. mark or write upon, damage or otherwise injure any structure

Encroachment

8. No person, being the owner or tenant of land adjacent to a Park, shall encroach upon the Park in any way.

Firearms and Offensive Weapons

9. No person shall possess or use any firearm, air gun, bow and arrow, axe or any other dangerous item unless authorized.

10. No person shall dispose of or dump any garbage, litter, tree trimmings, animal excrement or any other refuse in a Park except as authorized and shall only deposit same in receptacles provided for such purposes.

Camping

- 11. Camping and the use of any camping equipment is prohibited in all City parks, with the exception of the following:
 - i. group camping as authorized as part of an organized Special Event; or
 - ii. camping in designated campsites at Lake Ontario Park by registered groups or individuals arriving by bicycle or other modes of active transportation.

(By-Law Number 2009-76; 2020-50)

Signage

12. The City may erect a sign or other device specifying an area in a Park where specific activities are permitted, prohibited or restricted.

Permits

- 13. The City may authorize, by permit, the use of all or a portion of a Park or Park building subject to such terms and conditions as the City may consider reasonable for any person to:
 - a. sell, or offer, expose or advertise for sale any food or drink, newspaper, magazine or publication, goods, wares or merchandise, art, skill or service
 - b. practice, carry on, conduct or solicit for any trade, calling business or occupation
 - c. distribute any flyers or circulars, or post any bills, notices or advertising devices, including signs, of any kind
 - d. convene, conduct or participate in any parade or procession
 - e. convene, conduct or hold a public gathering, or deliver a speech as a member of or to members of any group or to members of the general public.
 - f. ignite, discharge or set of any fireworks except, in places specifically provided by the City or by permission and in full compliance with all municipal By-Laws and provincial acts and regulations
 - g. light any open air fire in any Park, except, in places specifically provided by the City or by permission and in full compliance with all municipal By-Laws and provincial acts and regulations
 - h. play any organized team sport
 - i. use a public address system or other device or equipment for amplifying sounds in a Park
 - j. partake in any other activity that the City deems appropriate
- 14. No person without a permit shall refuse to vacate a Park, or portion or a Park, in the event that holder of a permit for that Park, or portion of the Park, wishes to access the area in accordance with the terms and conditions of his/her permit.

- 15. No holder of a permit issued by the City shall access or use a Park unless the permit holder complies with the conditions of the permit, including any additional conditions imposed by the City
- 16. Every permit holder shall comply with: (1) every By-Law of the city; (2) every provincial or federal Act and regulation made under such an Act; and (3) every instrument of a legislative nature made or issued under a provincial or federal Act or regulation;
- 17. The City may attach such terms and conditions to a permit as deemed necessary to ensure public safety, protect City property or maintain the enjoyment of the Park for the public which shall include identification of:
 - a. permit holder whether an individual, individuals or a corporation
 - b. permitted use
 - c. applicable fee
 - d. confirmation of payment of applicable insurance
 - e. time and date of permitted use
 - f. place of permitted use
- 18. No permit shall be issued without the payment of the applicable fee as well as acknowledgment of the requirements of this bylaw and all applicable policies of the City.
- 19. Permits issued to a permit holder under this By-Law may be revoked by the City, if, in the sole opinion of the City, the permit holder fails to comply with the requirements of the permit or any other provisions of this By-Law or for any other reason that the City deems appropriate.
- 20. Permits for use of Parks for commercial purposes shall be for a fee fixed at a market rate.

Special Events

21. A Special Event is not permitted in any Park unless authorized by permit.

Skating

- 22. Posted rules related to use of natural or artificial ice surfaces shall be followed by all users.
- 23. No person shall access or skate on any ice surface in a Park unless authorized.

Parking

- 24. Notwithstanding any provisions contained in this By-Law respecting the parking of a motor vehicle in a Park, the parking of a motor vehicle in any portion of a Park operated by the City as a parking lot shall be governed by the provisions of By-Law 4489, or a successor to that By-Law.
- 25.A motor vehicle displaying a valid parking permit issued to a patient by the Cancer Centre of South-Eastern Ontario at KGH and to display a valid Pay and Display receipt shall be exempt from the regulation prohibiting parking a motor vehicle unattended in City Park.

Fees

26.All Park related fees are provided in the City's Fees and Charges By-Law 2005-10, as amended.

Offences

- 27. Every person who contravenes any provision of this By-Law is guilty of an offence and on conviction is liable for every day or part thereof upon which such offence occurs or continues to a fine of not less than \$50 for the first offence, not less than \$250 for a second offence and not more than the amount provided for under the *Municipal Act, 2001* or any successor legislation for any further conviction.
- 28. Every person who contravenes any provision of this By-Law so as to cause the City to incur costs due to his/her actions shall, in addition to any penalty provided for herein, be liable to the City for all expenses incurred for the purpose of repairing or replacing damaged property or removing unauthorized material including all legal and administrative expenses, and such expenses may be recovered by court action.
- 29. If this By-Law is contravened and a conviction entered, the court in which the conviction has been entered and any court of competent jurisdiction thereafter may, in addition to any other remedy and to any penalty that is imposed, make an order prohibiting the continuation or repetition of the offence by the person convicted.

Enforcement

- 30. Any provincial offences officer or employee of the City designated by the City is authorized to inform a person of the provisions of this By-Law and to request compliance of it.
- 31. Any provincial offences officer or employee of the City whose duties include the enforcement of this By-Law is authorized to order a person believed by the officer or employee to be contravening or who has contravened any provision of this By-Law to:
 - a. stop the activity constituting or contributing to the contravention;
 - b. remove from the Park any animal or thing owned by or in the control of the person which the officer or employee believes is or was involved in the contravention; or
 - c. leave the Park
- 32. Failure to comply with an order made under section 31 shall constitute a contravention of this bylaw pursuant to section 27.
- 33. Any provincial offences officer may enforce the provisions of this By-Law.
- 34. If a court of competent jurisdiction declares any provision, or any part of a provision, of this By-Law to be invalid, or to be of no force and effect, it is the intention of City Council in enacting this By-Law that each and every provision of this By-Law authorized by law be applied and enforced in accordance with its terms to the extent possible according to law.

Town of Oakville Stormwater Management Policy Town of Oakville Stormwater Management Pond Policy

Related procedure

Stormwater Management Pond Procedure

Policy statement

The design, use and maintenance of Stormwater Management Ponds (SWMPs) within the Town of Oakville shall be in accordance with the Ministry of Environment, Conservation and Parks Guidelines and shall conform to safety standards in the established procedure.

Purpose

SWMPs are designed to provide treatment and retention of runoff from rainfall and snowmelt and ultimately protect the health of streams, lakes and aquatic life by reducing the effects of human uses of water and urban development. SWMPs are not designed or intended for recreational use such as swimming, wading, skating, boating, fishing and fish stocking.

Stormwater management facilities have been incorporated into parks and open space areas in accordance with the Ministry of Environment, Conservation and Parks Guidelines and Best Management Practices. The design is intended to allow public accessibility to trails and park lands adjacent to and surrounding these facilities. The promotion of safe use of SWMPs is intended to protect workers and the public. The use of safety signage and perimeter fencing shall be carried out in accordance with the established procedure.

Maintenance activities, including wildlife management shall be carried out in accordance with the established procedure.

The purpose of this policy is to provide a framework for the safe use, safety standards, and wildlife habitat management practices for SWMPs.

Scope

This policy applies to all town-managed SWMPs, as well as unassumed SWMPs intended for assumption by the Town of Oakville.

Definitions

SWMP - Stormwater Management Pond

Policy details

Policy Number: MS-ENC-001 Section: Municipal Services Sub-Section: Engineering & Construction Author: Engineering & Construction Department Authority: Council Effective Date: 2019 Feb 25 Review by Date: 2024

References

Ministry of Environment, Conservation and Parks Guidelines

Town of Oakville Stormwater Management Pond Procedure

Purpose statement

The purpose of this procedure is to outline steps to be taken to support the Stormwater Management Pond (SWMP) Policy.

Scope

This procedure applies to all Town-managed SWMPs, as well as unassumed SWMPs intended for assumption by the Town of Oakville.

Procedure

- Standard warning signs shall be installed at all SWMPs. The purpose of the safety sign is to inform the public of safe practices within the SWMP area and the potential for water level fluctuations during certain events. The warning signs shall include a list of activities that are prohibited within the SWMP areas. These activities include swimming, wading, skating, boating, fishing and fish stocking.
- 2. The town-approved sign shall be installed near all pedestrian traffic routes or pathways leading to or adjacent to the SWMP. The town-approved sign for SWMPs in developing subdivisions will be supplied and installed by the developer. Signs may be ordered and purchased from the Parks and Open Space Department.
- 3. In general, SWMPs have been designed in accordance with Ministry of Environment, Conservation and Parks Guidelines and incorporated into Parks and Open Space areas and as such the installation of perimeter fencing is not necessary in most cases. Perimeter fencing will be considered for installation in situations that do not meet the above conditions.
- 4. On-going maintenance and monitoring of town-owned SWMPs will be carried out by town staff or contractors to ensure these facilities continue to function as intended. Maintenance activities, which include debris removal, repairs and maintenance of vegetation and structures, shall be carried out in accordance with the town's 'Stormwater Management Pond Monitoring, Operation and Maintenance Manual'.
- 5. Maintenance activities shall also include fish and wildlife habitat management including any works required to address an issue that is disruptive to the function of the pond or that is a potential threat to the adjacent or upstream lands. Such

Community Orchard & Edible Forest Policy



Community Orchard & Edible Forest Policy

Policy Number	POL-43
Effective	Not applicable
Review Date	Not scheduled
Final Approver	City Council
Training Course Code	Not applicable
Document State	Final

1.0 Purpose

This policy establishes a framework to permit community led planting, management and harvesting of fruit trees, nut trees and/or shrubs on City owned lands. The City recognizes that community led planting, management and harvesting of fruit trees, nut trees and/or shrubs on City owned lands promotes community development, increases opportunities for recreation, socialization and healthier lifestyle, provides access to healthy food, permits sustainable agriculture and contributes to an increased tree canopy. These benefits align with goals identified in the Sustainable Kingston Plan, the Parks and Recreation Master Plan and Kingston's Urban Forest Management Plan. The policy is to be applied with consideration of the By-Law to Provide for the Regulation Use of Parks and Recreation Facilities (2009-76), the Community Gardens Development and Operations Policy and other applicable law.

2.0 Persons Affected

2.1 This policy applies to all employees, including the Director of Recreation & Leisure Services.

3.0 Policy Statement

3.1 It is the policy of the City to ensure that:

- 3.1.1 planting, injury or removal of a tree, on City owned lands, shall not be permitted unless authorized by the City. The City, or its designate, may deny any proposed Community Orchard or Stewardship for any reason at its sole discretion;
- 3.1.2 a Food-producing Tree species proposed as part of a proposed Community Orchard, shall be subject to City approval prior to planting;
- 3.1.3 Community Orchards and Stewardships on City owned lands shall be maintained by a Community Orchard Group or a NPO. The City encourages and supports a diversity of community members (e.g... age, ability, cultural background, etc.) to participate in Community Orchards and Stewardships;
- 3.1.4 existing Food-producing Trees and Edible Landscapes on public lands may be foraged or informally harvested for personal consumption at the participant's own risk. Those participating in foraging or informal harvesting should make themselves aware of the risks associated with the growing conditions, environment and plant and food materials. For informal foraging and harvesting, the site of the existing tree(s) or shrub(s) will not be reviewed by the City to determine its suitability for growing food for human consumption;
- 3.1.5 the produce collected from Community Orchards or Stewardships, as described in this policy, shall not to be used for commercial purpose. The produce may be used for community member consumption or community benefits such as donation to local food distribution organizations, food pantries, food banks, meal programs, animal sanctuaries, NPOs or other related organizations. The selling of produce for the purpose of fundraising for the Community Orchard may be permitted given that all applicable permits and licenses are in place;
- 3.1.6 where growing food from existing trees for human consumption is determined to be unsuitable, through the processes described in this policy the City reserves the right to remove the tree if it poses an obvious potential health risk to the public;
- 3.1.7 if a Community Orchard Group requests to remove a Food-producing Tree (s) from a Community Orchard or Stewardship, then approval from the City shall be required. The removal of trees on City land may be subject to a tree permit under the Tree By-Law; and
- 3.1.8 the City shall inspect, at any time, the Community Orchard or Stewardship to ensure adherence to the terms and conditions of the Community Agreement. Failure to comply with the terms and conditions of the Community Agreement or this policy will result in a written warning. Failure to correct deficiencies in a timely manner or further neglect of the terms and conditions of the Community Agreement or this policy may result in termination of the

Community Agreement. The City has the authority to remove a Community Orchard if it is not being used or maintained by a Community Orchard Group. Unused or maintained Community Orchards shall be offered to other Community Orchard Groups. If adequate Community Orchard Group interest is not established to maintain a Community Orchard before the following harvest season of its abandonment, the City reserves the right to remove the Community Orchard.

City Support

- 3.1.9 subject to available resources, the City shall provide NPOs and Community Orchard Groups support for Community Orchards and Stewardships including:
 - i. promoting community projects and providing information to the public on the policy and existing Community Orchards and Stewardships
 - ii. providing a liaison contact;
 - iii. assisting interested groups in determining the suitability of land for Community Orchards or Stewardships;
 - iv. providing grants to help start, develop and manage Community Orchards or Stewardships;
 - v. assisting with public consultation process during the development of a Community Orchard;
 - vi. assisting with the design of a Community Orchard; and
 - vii. providing at least one accessible path, or flat surface, to the Community Orchard.

Site Selection and Permission Request

- 3.1.10 a request to establish a Community Orchard shall be submitted to the City, or its designate, in writing;
- 3.1.11 in determining the suitability of a proposed new Community Orchard, the City, at its sole discretion, shall consider the satisfaction of any or all of the following requirements:
 - i. available space in park or other City owned land;
 - ii. the Community Orchard will not adversely impact existing or future recreation programming, park structures, amenities, trees or other City infrastructure or purpose;
 - iii. the site is not in proximity to significant natural, cultural or heritage resources;

- iv. the site is not located within 30 metres of a Floodplain, Stormwater Management Facility, wetland, watercourse or lake;
- v. the development of the site will not result in additional cost to the City, such as environmental remediation or archaeological potential clearance;
- vi. the soil quality is suitable for agricultural use;
- vii. in accordance with the EPA pertaining to prohibited changes of land use where the current or last known use was residential, parkland or agricultural. Sites with a historical commercial, industrial use, or contaminated sites, shall not be considered;
- viii. compliance with existing zoning regulations;
- ix. the site has appropriate sun exposure; and
- x. the proposal has overall community and neighbourhood support.
- 3.1.12 for Stewardships, the site of the existing tree(s) or shrub(s) shall be reviewed in consultation with City departments to determine its suitability for growing food for human consumption including, but not limited to the current or former land use, which shall be park, agricultural or residential;
- 3.1.13 as part of the site selection approval process, the following shall be required:
 - a design plan that identifies the limits of the Community Orchard site, number of trees, location of trees and size of the Community Orchard. The size is to be no larger than 200 square metres, unless otherwise authorized. The Community Orchard location and configuration is to be determined in consultation with City staff based on property size and existing or future park amenities; and
 - ii. evidence that the Community Orchard Group has consulted with stakeholders and facilitated a neighbourhood consultation in coordination with the City, or its designate, to inform and determine support from neighbouring residents on the proposed new Community Orchard location and proposed design and has received overall community and neighbourhood support to the satisfaction of the City. City staff will assist in consultation with other City departments as applicable.

Community Agreement

3.1.14 upon approval of a Community Orchard or Stewardship the Community Orchard Group shall enter into a Community Agreement for a ten year term with an option to renew. If a Community Orchard forms part of an existing community garden, the existing agreement for the community garden may be amended to include the Community Orchard rather than having two separate agreements. The Community Agreement shall include:

- i. proof of comprehensive general Liability Insurance in the amount specified by the City prior to construction;
- ii. proof of automobile comprehensive general Liability Insurance in the amount of two million dollars if vehicles are required to access the site and where a vehicle access permit has been issued by the City, or through its designate;
- iii. a long term operational and maintenance plan approved by the City; and
- iv. a requirement that the Community Group shall comply with this policy and it shall form part of the Community Agreement.
- 3.1.15 when a Community Orchard Group enters the last year of the Community Agreement term, they may submit a written request for renewal; and
- 3.1.16 the City may revoke a Community Agreement at its sole discretion.

Site Development

- 3.1.17 the site shall be open for access at all times. Locked barriers are not permitted. Installation of any permanent and temporary structures within a Community Orchard site, including but not limited to signage, fencing, picnic tables, etc. shall receive prior consent from the City;
- 3.1.18 the Community Orchard shall be the responsibility of the Community Orchard Group;
- 3.1.19 expansion of the Community Orchard shall only be considered after the third year of operation, provided that it can be demonstrated that the Community Orchard Group is demonstrating, to the satisfaction of the City, the capacity to maintain more trees in accordance with this policy;
- 3.1.20 access to new municipal water services shall not be provided to Community Orchards unless developed in partnership with a Community Garden whereupon the terms of approval of the water service will be regulated by the Community Garden and Operations Development Policy;
- 3.1.21 within the understory of the Community Orchard site, Edible Landscapes and ornamental landscaping may be permitted to create a more sustainable system and beautify public spaces subject to consultation with the City or designate prior to implementation. The use of sustainable agricultural practice is encouraged such as permaculture design;

Operations

3.1.22 the maintenance of the tree(s) and surroundings of the dedicated Community Orchard area shall be the responsibility of the Community Orchard Group. The maintenance of existing Food-producing Tree(s) under Stewardship shall be the responsibility of the Community Orchard Group. Maintenance described in the long-term operational and maintenance plan shall include but not be limited to pruning, harvesting, regular removal of fallen fruits or nuts, and leaves, branches, weeds and other required horticultural practices;

- 3.1.23 the City shall maintain the grass around the Community Orchard site and areas under Stewardship as part of regular park maintenance and the Community Orchard Group shall be responsible to maintain the grass within the Community Orchard limits. If the area under Stewardship area is a group of trees, grass cutting may be required by the Community Orchard Group;
- 3.1.24 disposal of waste and fallen fruits, nuts or brush and branches from pruning of the trees, or garbage generated from the operation of the Community Orchard or areas under Stewardship shall be the responsibility of the Community Orchard Group. Organic waste shall be removed from the site by members of the Community Orchard Group and disposed of in their household green bins (up to a maximum of 66 pounds), or brush, fallen fruit or other yard waste may be brought to the KARC. No garbage, recyclables, organic waste or leaves and brush generated from the site shall be collected by the City or are permitted to be stored on site;
- 3.1.25 the use of chemical insecticides, herbicides, and fungicides shall be prohibited on City land as per Ontario's Pesticide Act 63/09. Natural, organic and non-synthetic horticultural oil, herbicides, fungicides and insecticide soap may be permitted but are not to be stored on City land and shall be identified in the long-term operational and maintenance plan in a Community Agreement;
- 3.1.26 soil conditioning or fertilization shall not be permitted without authorization from the City or designate. Only commercial grade compost and manure may be considered; and
- 3.1.27 the use of netting on the Food-producing Trees shall be prohibited, unless authorized. The Migratory Birds Convention Act, a frequent monitoring plan and time of use restriction shall be considered prior to authorization.

Breach of Policy

3.2 Any employee who breaches this policy may be subject to discipline up to and including dismissal.

4.0 Responsibilities

- 4.1 The Director of Recreation & Leisure Services, or designate, is responsible for:
 - 4.1.1 resolving any issues or conflicts related to this policy; and

4.2 Employees are responsible for compliance with this policy and shall be aware that any employee who breaches this policy may be subject to discipline up to and including dismissal.

5.0 Approval Authority

Role	Position	Date Approved
Quality Review	Policy & Web Coordinator	9/16/2017
Subject Matter Expert	Manager, Parks Development	9/21/2016
Legal Review	Senior Legal Counsel	9/21/2016
Final Approval	Council	

6.0 Revision History

Effective Date	Revision #	Description of Change
11/09/2016 1		section 3.2 and 4.2 amended as per direction from Director, Legal Services. Previous wording:
	1	3.2 Any employee who breaches this policy may be subject to review under the Code of Conduct and/or discipline proceedings up to and including dismissal.
		4.2 Employees shall be aware that non-compliance of this policy is subject to discipline, up to and including dismissal.

7.0 Appendix

Information for this section has not yet been provided.

Related Definitions

Accessible

means a product or service with features that are intended to remove barriers for people with disabilities in accordance with the AODA.

AODA

means the Accessibility for Ontarians with Disabilities Act, 2005, S.O. 2005, c. 11

City

or Corporation means The Corporation of the City of Kingston.

Community Agreement

means a Contract setting out terms and conditions binding the City and community members.

Community Orchard Group

means a minimum of three City residents or a Kingston based NPO with a minimum of three members, unless otherwise authorized by the City, who participate together in a community function that agree to terms of a Community Agreement.

Community Orchard

means an area of land containing one or more fruit or nut trees and/or shrubs that is managed by a Community Orchard Group. These lands may include Edible Landscapes, Permaculture, Food-producing Tree and Stewardship.

Contract

as per the Purchasing Bylaw 2000-134, as amended, means a written Agreement authorized or ratified by the appropriate authority acceptable to the Legal Services Department of the City in form and content and executed by the Mayor and the City Clerk or other delegated authority properly authorized by Council.

CRCA

means the Cataraqui Region Conservation Authority.

Edible Landscape

means an installation of plants that serve a decorative landscaping function, including trees, shrubs and perennials, where some or all of the plants or the fruits or nuts producted by the plants, are suitable for human consumption.

EPA

means the Ontario Environmental Protection Act, R.S.O. 1990, c. E.19.

Floodplain

means lands subject to flooding as regulated under provicial law and administered by the CRCA.

Food-producing Tree

means a tree or shrub that produces fruits or nuts that are suitable for human consumption.

KARC

means the Kingston Area Recycling Centre and is located at 196 Lappin's Lane.

Liability Insurance

means coverage that provides protection from claims arising from injuries to other people or damage to other people's property in a form satisfactory to the City.

NPO

means not-for-profit organization and is a corporation registered as a charity and created under the Corporations Act, R.S.O. 1990, c.C.38

Stewardship

means the harvesting and maintenance of one or more existing Food-producing Trees by a Community Orchard Group.

Stormwater Management Facility

means a pond and surrounding lands, channel, ditch, overland flow route or any element of the municipal drainage system created in accordance with good engineering practices and used to control flooding, or avoid downstream erosion and to remove sediment and pollutants from water before it enters water bodies.

Related information

Policy

Community Gardens and Operations Development Policy

Reference

Parks & Recreation Facilities Bylaw 2009-76

Parks and Recreation Master Plan

Urban Forest Management Plan

Appendix G: Service Delivery



Appendix G: Service Delivery

Canmore Recreation Services Operating Policy

Policy REC-002



DATE: November 17, 2015

COUNCIL RESOLUTION: 292-2015

1. POLICY STATEMENT

It is the policy of the Town of Canmore to operate recreation programs and services in accordance with an enterprise operating model.

The Town of Canmore recognizes the importance of recreation, health and wellness, sport, creative and educational experiences as a strong contributor to the quality of life of residents and visitors. The Town also recognizes the value of fiscally responsible operations and service delivery that has a strong emphasis on collaborative partnership development. This operating framework is based upon an enterprise model and yearly review of the continuum of community recreation services to encourage healthy, active, social and creative lifestyles.

2. PURPOSE

This policy sets out:

- a) the vision, mission and operating principles that guide the recreation services department in the provision of facilities, programs and services;
- b) a commitment to stakeholder engagement to ensure that services and programs respond to the whole needs of the community to deliver services that meet the recreational aspirations of its residents and visitors.

3. **DEFINITIONS**

- 3.1. "Recreation" means the experience which results from freely chosen participation in sport, fitness, educational and creative pursuits.
- 3.2. "Program" means a formal, planned, instructor-led opportunity for individuals to develop skill or understanding in a specific content area, whether through advanced registration or on a drop-in basis.
- 3.3. "Service" refers to products or benefits which can be obtained within recreation facilities and may include such offerings such as publicly accessible climbing, swimming, fitness and skating, as well as equipment rental and private instruction.
- 3.4. "Stakeholders" means those organizations or individuals interested or concerned about recreational opportunities in the Town of Canmore.

4. **PROVISIONS**

4.1. Vision

Recreation Services enriches the community through the provision of high quality sport, fitness, creative and educational opportunities.

4.2. Mission

- a) Provide connections to the places, programs and people to inspire creative, healthy and active living.
- b) Encourage participation by operating within an inclusive, sustainable business model founded on service excellence and community conscience.

4.3. Enterprise Model Operating Principles

The enterprise model begins with an assessment of community aspirations and needs that guide program delivery and membership services.

The philosophy of an enterprise model has 5 key areas:

a) Provide high quality experiences and services

Recreation services will provide high quality facilities, services and programs delivered by qualified instructors and monitors. Facilities will be safe, clean, and operated in an efficient and responsible manner. Service excellence will be evidenced by positive and professional administration. Customer service will be proactive, attentive, and reactive to customer needs.

b) Engage more of the community to participate more often in the diversity of opportunities available

Recreation services will increase participation through high quality, innovative programming, which will encourage all residents to pursue their passions and be more active. Recreation services will efficiently connect visitors and residents to the diversity of recreational opportunities provided within the community. Recreation services will also partner with stakeholders to maximize the opportunities available and encourage participation and make best use of community assets. Participation in recreation services will be encouraged through specific pricing and programming offered to children youth, families and seniors. In addition, partnerships with local schools to encourage off peak use will be maintained and developed. Recreation services will increase usage of programs and facilities by members of the community who can demonstrate affordability barriers through the accessibility program and innovative program development.

c) Provide quality engaging programs, consistent with the recreation services continuum, which is reflective of the assets available in the community The recreation services continuum (attachment 2) outlines the scope of services offered in the community. The continuum outlines three categories of services: 1) sport, 2) fitness, and 3) creative and educational. The continuum will identify service providers, classified as for-profit, not-for-profit, educational, as well as Town of Canmore recreation services program offerings.

d) **Promote and encourage community participation as the primary means to achieve the** highest community benefit within a financial framework

Recreation Services will measure success based on several metrics: a) total participation b) financial results c) participant and stakeholder evaluation and feedback. It is anticipated that Recreation Services will operate programs based on a minimum break even basis, with annual revenues being collected to help offset and/or recover costs. Elevation Place will target to recover a minimum of 60% of the costs directly attributable to its operations, including those incurred by Recreation Services and the Facilities department. The Canmore Recreation Centre will project to recover a minimum of 55% of the annual operating costs of this facility. Program participants and stakeholders in recreation services will be requested to provide formal and informal feedback on a regular basis to ensure service provision continues to be accessible and respond to the social, cultural and recreational aspirations of its residents and visitors. Services will be delivered in an effective, innovative and fiscally responsible manner.

e) Operating with a business approach with a community conscience includes the following major components :

- <u>Customer Service</u>: Managing with a membership and customer service focus that also reflects a co-operative nature with other local service providers, including local private bricks and mortar fitness businesses. The Town of Canmore recognizes the importance of having a diversity of stakeholders including municipal, not-for-profit and private business providers that complement one another in the provision of recreation services and programs.
- <u>Access & Affordability of Services:</u> Developing accessible programs and services in partnership with other providers and support agencies to promote access by those that cannot afford services and delivering those services in an inclusive, respectful manner. (Attachment 1: Four Tiered Accessibility Program).
- <u>Fiscal Responsibility and Accountability</u>: Recreation services are priced according to the "Cost Recovery Pyramid" contained in the Recreation User Fee Rental Rate Policy. Recreation Services will operate in a transparent, fiscally responsible manner, consistent with approved policies, collaborating with community partners and reporting regularly to Town Council. Acknowledging Recreation Service's responsibility as a significant public provider of community facilities, services and programs, and the consequent responsibility to operate in a thoughtful, conscientious, and financially responsive manner that takes into consideration the access to services, responding to a range of community interests, offering a broad range of services available through various providers. Whenever possible, collaborate with stakeholders in order provide maximum recreation service delivery and access to the community within the financial constraints of the Town.
- <u>Maximizing community assets and facilities to deliver a broad range of high quality programs</u>: The goal being cooperation versus competition to maximize all community recreation assets, both public and private, to meet the wide range of interests and aspirations within the local community while ensuring access and affordability of services to the community.
- <u>Marketing and Sales Approach</u>: The development of a marketing and sales approach to raise awareness of services. Collaborating with stakeholders to identify opportunities to work in a collaborative fashion to help promote private and not-for-profit recreational opportunities to the community.
- <u>Maximizing Economic Benefit</u>: Leveraging and maximizing recreational opportunities to generate positive local economic activity through the provision of programs and services to meet the needs of residents and visitors.

- <u>Best Practices:</u> Recognizing the importance of the municipal Recreation Service's role in introducing people to sport, fitness, health and wellness, and the role of other stakeholders in serving the wide spectrum of programs and services which provide more advanced and specialized skill and physical development. Effectively managing operations which reflect, whenever possible, industry best practices, while respecting the values, culture and economic health of the whole community.
- <u>Developing & Supporting Staff and Volunteers</u>: Developing a motivated, informed, competent and empowered staff and volunteer team in the delivery of services through ongoing training and development and recognition opportunities.
- <u>Innovation, Partnerships & Alignment:</u> Encouraging innovative service delivery and collaborative partnerships that are aligned with Town of Canmore business plans and the continuum of recreation service delivery model. Recreation Services will consider new programming by taking into consideration the needs and interests of the whole community, responsible financial planning, and in alignment with the continuum of recreation services (Attachment 2: 2015 Recreation Services Continuum) that outlines the predictable, planned, spectrum of services offered by a variety of recreation providers.

5. STAKEHOLDER ENGAGEMENT

Recreation Services is committed to stakeholder engagement and will develop and maintain an annual schedule to promote collaboration. This means developing effective, proactive approaches for facility management, working with a variety of stakeholders through such collaborative systems as: regular meetings annual review of the recreation continuum of service delivery, seasonal program offerings, respecting shared used agreements and memorandums of understanding.

Services will be delivered with recognition of other stakeholders in the community through thoughtful and intentional program planning based upon the continuum of recreation services offered in the community by all stakeholders.

6. **RESPONSIBILITIES**

6.1 Town Council:

• Support a professional team whose objective is to meet the recreational aspirations of the community, build partnerships, and maximize participation for the health and wellbeing of the whole community.

6.2 Manager of Recreation Services:

- Annually reviews the policy, within the context of the annual business plan, to ensure the policy remains valid, and if not, bring proposed amendments to Town Council for approval.
- Provide briefings to council on stakeholder engagement, and changes to the recreation services continuum.
- Ensure that the Recreation Services team is aware of, and act in accordance with the Policy.

7. VISION ALIGNMENT

This policy aligns itself with the Town of Canmore Business Plan and the approved Recreation User Fee Rental Rate Policy. It will encourage collaboration in the provision of recreation services and programs, and ensure that Canmore's services and programs respond to the social, cultural and recreational aspirations of its residents and visitors in an effective, innovative and fiscally responsible manner. Enterprise Operating Model for Recreation Services Policy Page 5 of 5

8. RELATED DOCUMENTS

8.1 Recreation Services User Fee & Rental Policy8.2 Town of Canmore Elevation Place Business Plan. December 2012

9. ATTACHMENTS

None

AUTHORIZATION

Kohn Borrowman Mayor

Lisa de Soto, P.Eng. Chief Administrative Officer

Town of Canmore Four Tiered Accessibility Program to Recreation Services

Jumpstart

Canadian Tire Jumpstart is a national charitable program that helps financially disadvantaged kids participate in organized sport and recreation. We help cover registration, equipment and/or transportation costs. The Bow Valley Jumpstart Chapter began in 2013 and to date has assisted more than 200 kids to the tune of over \$30,000. Jumpstart was also a partner for the Town of Canmore 'Swim Program for New Canadians' offered last spring funding \$1200 to offset participation costs for 31 kids through their Community Development Program.

KidSport

We believe that no kid should be left on the sidelines and all should be given the opportunity to experience the positive benefits of organized sport. KidSport provides support to children in order to remove financial barriers that prevent them from playing organized sport.

Town of Canmore Recreation Fee Assistance

Provides financial support to Canmore residents to help remove financial barriers that prevent them from participating in recreation programs and services.

Qualifying for RFA means residents are eligible to access \$250/year for each adult and \$350/year for each child to apply towards recreation programs or EP membership that best meets their needs. The amount applied to any program or service may not exceed 75% of the total fee. Applicants must provide proof of Canmore residency and meet low income guidelines (National LICO plus 20% to address cost of living in Canmore). This program is administered through Recreation Services.

Campership

Financial support to Canmore families to help cover Big Fun Camp registration fees. Supported by the Canmore Rotary Club and administered through Recreation Services.

[FI7	ΓΝΕ			
	Age	Team Training		Pilates		Yoga		Tai chi	Cross - fit	Personal Training	S			
Active Start	0 - 6		Canmore Minor	1										
Fundamentals	Males 6 - 9 Females 6 - 8		Hockey Canmore Minor Soccer Canmore Illusions			Canmore								
Learn to Train	Males 9 - 12 Females 8 - 11	Canmore Recreation Services	Gymnastics Bow Valley Little League Wolverines Football			Recreation Services								
Train to Train	Males 12 - 16 Females 15 - 21		Canmore Nordic Ski Club Canmore Skating Club Canmore Speed Skating											
Train to Compete	Males 16 - 23 Females 15 - 21		Speed Skating Club Canomre Fight Club Canmore Judo Club Canmore Eagles ski and				Yoga Lounge Canmore Hot Yoga One							
Train to Win	Males 19+ Females 18+	snowboard clubs	snowboard	snowboard	snowboard	snowboard		Refocus Pilates, Embody Pilates		Wellnes LifeWorks		Canmore CrossFit Athletic Evolution private trainers	Life Works, Excel Fitness CrossFit Canmore Athletic Evolution, One Wellness, Bill Warren Training Centre, private	
Active for Life (any age)	Discover			Canmore Recreation Services	Studio One Wellnes	Canmore Recreation Services		Canadian Tai Chi	private trainers	trainers	Canmore Recreation Services			
	Develop			Services	LifeWorks	Services		Academy			Services			
	Excel													

Canmore Recreation Services - Core Classes
Canmore Recreation Services - Registered Classes
For-profit Fitness and Wellness Operators
Not-for-profit sport organizations

n	Zumba		Tabata		TRX	boot camp		circuit training		ViPRFit		weight training		Physica	Literacy
Excel Fitness Athletic					LifeWorks One Wellness		Excel Fitness CrossFit Life Works		Excl Fitness CrossFit Life Works Athletic				Life Works Athletc Evolution One Wellness Bill Warren		
Evolution LifeWorks Rebound Cycle	Canmore Recreation Services	Athletic Evolution	Canmore Recreation Services	Excel Fitness LifeWorks		Canmore Recreation Services	Athletic Evolution	Canmore Recreation Services	Evolution	Canmore Recreation Services		Canmore Recreation Services	Training Centre, Hotels	Canmore Recreation Services	

Table G-2: Canmore Recreation Services Fitness Continuum

Priority Venue and Facility Allocation

		Allocation in Order
Equity	User Profile	Function P
		Sports Fields, Arenas, Aquatic Facilities, Gymnasium
The Town is committed to the principle and practice of fair and equitable allocation of resources and opportunities to all sports	Town of Orangeville sponsored programs, services, and events	Town of Orangeville sponsored events, programs, services and existing legal agreements
organizations, both new ones and historic users and to both males and females.	Child/Youth Community Groups - Regular User - In season	Games/Practices
	Adult/Senior Community Groups - Regular User - In season	National Tournaments and Special Events
	Child/Youth Community Groups - Casual User - In season	Provincial Tournaments and Special Events
	Community Groups - Regular User - Out of Season	
	Private groups	
	Commercial Groups	

of Priority ofile	Past Performance	Economic Benefit	
Multi-purpose Rooms			
Town of Orangeville sponsored events, programs, services and existing legal agreements Community based special events	 indebtedness to Town Provision of a Gender Equity Policy for any non-profit sport organizations Past use statistics A history of inequitable treatment of, or discrimination against, any person or groups of persons Adherence to conditions of facility after use 	 Net revenue to the Town Economic gain to the community 	
Community service or leisure program Opportunity	 after use Conduct of participants and spectators -Rzone invoked 		
General Meeting			

Table G-3: Factors and priorities to be considered in venue and facility allocation, as discussed in section 6.

Canmore User Fee & Rental Rate Policy

Policy REC-003



TOWN OF CANMORE POLICY

EFFECTIVE DATE: J

June 5, 2012

ADOPTED BY RESOLUTION #: 233-2012

POLICY TITLE: Recreation Services User Fee & Rental Rate Policy

ASSOCIATED LEGISLATION OR REGULATIONS:

RELATED DOCUMENTS: Facility Allocation Policy, Master Fee Schedule, Approved User Participation and Cost Recovery Philosophical Principles, Mining the Future Vision, and Town of Canmore Business Plan

1. USER PARTICIPATION AND COST RECOVERY PHILOSOPHICAL PRINCIPALS

2.1 Accessibility

The Town of Canmore will optimize community participation regarding public recreation facilities and services in order to encourage improved community health and wellness.

2.2 Inclusivity

The Town of Canmore will reduce barriers that restrict segments of the community from participating in or accessing public recreation facilities and services.

2.3 Affordability

The Town of Canmore will ensure that fees for facilities and services are fair and competitive to encourage maximum participation of the community.

2.4 Fiscal Responsibility

The Town of Canmore will understand all of the capital and operational costs associated with individual facilities and services. We will ensure that facilities, services and related fees are provided in a manner that is sustainable and are provided in an effective and efficient manner.

2. 5 Rate discount for target demographics

The Town of Canmore will provide various levels of discounted rates to specific demographics to ensure that fees are not a barrier to participation.

2.6 Service and Facility Marketing

The Town of Canmore will maximize marketing opportunities in order to increase user participation and revenue potential and reduce the amount of tax supported subsidy required for the provision of recreation facilities and services.

2. POLICY STATEMENT

The policy will provide Recreation Services with a framework to establish pricing for programs and facilities that are accessible, inclusive, affordable and fiscally responsible. This framework is based on a continuum of benefits realized through participation in recreation services and range from services with a larger, community wide benefit to those with highly individual benefit.

3. **DEFINITIONS**:

3.1 Recreation

Includes all those activities in which an individual chooses to participate in his/her leisure time, including: artistic, creative, social, sport, physical, environmental, educational and intellectual activities (adapted from the National Recreation Statement, 1987)

3.2 Programs

Formal, planned, instructor led opportunities for individuals to develop skill or understanding in a specific content area, whether through registered or drop-in activity. It does not refer to community led activities that are accessed at public open spaces or through admission / permitting a facility, nor the rental / permitting of parks or facilities by individuals or groups.

3. 3 Program Fee

A fee charged for access to a Town coordinated and delivered program.

3.4 Facility

A Town owned and operated indoor or outdoor space.

3. 5 Facility Rental Rate

A rate that grants utilization and enjoyment of Town owned spaces.

3. 6 Drop-in Fee

A fee charged for access to Recreation programs and services.

3. 7 Annual Membership Fee

A fee charged for yearly use of Town owned and operated facilities and predetermined programs and services.

3. 8 Direct Operating Costs

Direct operating costs are those expenses directly related to the provision of recreation programs and services. For the purpose of this Policy direct operating costs include:

- a. All program instructional costs
- b. The rental cost of non-town facilities for community based programs. If the program is provided in a Town facility then the overhead cost will be applied.
- c. Cost of all equipment and supplies.
- d. A 25% overhead cost (percent of full time administration wages, advertising, insurance, software licensing and other overhead to implement the program) will be charged for Recreation Centre programs and services.
- e. For those programs identified to be of the highest individual benefit, an additional 50% will be added to the program fee.

3. 9 Cost Recovery Pyramid Philosophical Principal

The Pyramid is based upon the philosophy that users of recreation services that are perceived to have a highly individual benefit will pay a higher price, while users of recreation services with a perceived higher community benefit will pay lower prices.

Figure G-1: Recreation and User Fee & Rental Rate Policy example as discussed in section 6, p269.

Canmore User Fee & Rental Rate Policy - Continued

3. 10User Classifications

User classifications define and differentiate among the following user groups;

- 3.10.1 Preschool –an individual 3-5 years of age inclusive
- 3.10.2 Youth an individual 6-17 years of age inclusive
- 3.10.3 Adult an individual 18-59 years of age inclusive
- 3.10.4 Senior an individual 60+ years of age inclusive
- 3.10.5 Senior Plus an individual 80+ years of age inclusive
- 3.10.6 AISH Assured Income for the Severely Handicapped (AISH) individuals
- 3.10.7 Jump Start / KidSport / Everyone Gets to Play Sport & Recreation Subsidy Programs
- 3.10.8 Family 1-2 adults of the same household and their dependent children under the age of 18 who reside partially or fully with one or both parents / guardians
- 3.10.9 Resident an individual who, or a business that, resides within the Town of Canmore boundaries or pays Town of Canmore property taxes
- 3.10.10 Non-resident an individual or business that resides outside of the Town of Canmore and does not pay Town of Canmore property taxes
- 3.10.11 Not for Profit a registered not-for-profit agency or public entity
- 3.10.12 Commercial Any individual, company or organization engaged in the pursuit of business for profit
- 3.10.13 Private Any individual or organization which does not meet the requirements of the "Not for Profit" or "Commercial" definitions
- 3.10.14 Corporate A group of 5 or more business people who provide business services within the Town of Canmore

4. POLICY PURPOSE

4.1 To provide a cost recovery framework and general guidelines for the establishment of pricing for recreation services that are in alignment with the Council approved User Participation and Cost Recovery Philosophical Principles.

5 POLICY FRAMEWORK

This **Cost Recovery Framework** provides a methodology for determining the appropriate percent of cost recovery desired by the Town for both current and future recreations services. The adoption of this model will assist the Town in delivering services that are in alignment with the approved user participation and cost recovery philosophical principles, as well as meeting the established goals for cost recovery levels and budgeting.

Recreation Services will implement a Cost Recovery Pyramid model that is a widely used best practice in the Recreation industry. This Cost Recovery Framework will provide guidance in the establishment of appropriate and fair pricing for Recreation services with consideration of lower fees that have the most community benefit and are aligned with market rates.

This framework is based on a continuum that considers the community wide benefit and individual benefit of a program or activity. Further it supports the notion that the use of general purpose tax revenues is appropriate to subsidize services that have the most community wide benefit, while higher user fees are appropriate for services which have higher individual benefit. Based on this continuum, pricing will be adjusted to recover a portion or all of the direct operating costs for the delivery of recreation services and be aligned with market rates.

The following pyramid describes the recreation service classification, where the benefit of each service is considered, as well as the cost recovery level expected in order to offset the direct operating costs.

Diagram 'A' – Cost Recovery Pyramid

BENEFIT SCALE	COST RECOVERY RANGE	CLASSIFICATION Private, semi-private instruction / coaching / training Room Rentals for businesses and non- residents Merchandise for Sale			
Highly Individual	150+%				
Mostly Individual	100-149% (100% = Breakeven)	Adult specialized classes Adult team sports Adult drop-in programs Leadership Training & Certifications Room Rentals for residents / not for profits			
Individual / Community	75-99%	Youth and senior specialized classes Youth and senior team sports Youth and senior drop-in programs Youth Camps			
Community / Individual	50-74%	Preschool programs and swim lessons Preschool Camps			
Community	0-49%	Basic 'Learn to' programs Facility Special Events AISH recipients Senior Plus Programming Seasonal Program Promotions			

6 POLICY DIRECTIVES

2. 1 Program Fees and Facility Rental Rates

Pricing for access to Recreation programs and facilities will consider: the identified user classifications, local and regional market analysis, degree of benefit and direct operating costs.

Fees will reflect priority consideration to residents, not for profits, youth and seniors. Factors such as number of non-permanent residents and tourists will also be given consideration to ensure access to selected services on a drop-in, daily and punch pass system.

Pricing will be designed to recover a percentage of the direct operating costs required to provide a specific service depending on the level of individual benefit versus community benefit as described in the Cost Recovery Pyramid.

7 RESPONSIBILITIES

Recreation Services will:

- a. Provide and maintain recreation programs and facilities for use by the general public.
- b. Provide trained and qualified personnel for supervision and instruction of recreation programs.
- c. Welcome public input into the planning and evaluation of recreation programs and facilities.
- Provide access for all residents to participate in programs and to optimize use of the recreation facilities.
- e. Establish pricing and provide reporting in accordance with the requirements of this policy.

8. VISION ALIGNMENT:

This policy aligns itself with the Mining the Future Vision, the TOC Business Plan, the Approved User Participation and Cost Recovery Philosophical Principles and the Enterprise Governance Model. It will encourage Community participation in Recreation services and programs and ensure that social, personal, economic, educational, environmental and recreational wellness is promoted and supported in the Community.

Chief Administrative Officer

Mayor

TOWN OF CANMORE

WHERE THERE IS ANY CONFLICT BETWEEN THE POLICIES ADOPTED BY THE TOWN OF CANMORE AND THE POLICIES SET FORTH IN A COLLECTIVE AGREEMENT ADOPTED BY CUPE LOCAL #37, IAFF LOCAL #4705, OR POLICIES SET FORTH IN A STATUTE OF THE PROVINCIAL OR FEDERAL GOVERNMENT, THE COLLECTIVE AGREEMENT OR THE PROVINCIAL OR FEDERAL STATUTE SHALL SUPERCEDE SUCH OTHER POLICIES. T.M. Registered Trade Mark

Monitoring Facility Use and Tracking Unmet Demand

The example in the table below is provided for outdoor fields. (Indoor field monitoring would comprise the same data collection but on a year-round basis). A similar approach would be taken for all scheduled facilities including arena ice, floor, multi-purpose space, courts, etc., with appropriate adjustments made to suit the type of facility/space. It notes the data that ideally should be collected in a monitoring program to provide the basis for an evaluation based on actual use and verification of unmet demand.

The questions the data should help answer include but are not limited to:

- Are facilities being used (vs. scheduled) to capacity?
- Are facilities being used for the purposes for which they are intended?
- Is unintended use appropriate for the facility being used?
- Is unintended use precluding a more appropriate or intended use of the facility?
- What portion of reported unmet demand needs to be accommodated?
- Would reorganizing use/uses among facilities improve total accommodation?

 What is the verifiable, remaining unmet demand and does it represent sufficient anticipated use to repurpose an underused or build a new facility (i.e. would it comprise capacity or close to capacity use)?

The results of the monitoring program would inform annual planning and budgeting and could be used to update relevant components of the Master Plan (e.g. revise populationbased planning ratios when sufficient data is available to base projections on actual use).

Although referenced in the discussion on a regional approach to facility planning, it is also relevant to Town facilities alone. At the regional level all facilities in each partner municipality would be included and the findings would be totaled. Consequently, data for Town facilities alone would be available. At the same time, other factors should be considered for an assessment of local need, if required. These would include information related to use that occurs on facilities in other municipalities that should be accommodated locally.

School fields are not shown, although they contribute significantly to the supply for community use and so influence demand for municipal fields. Ideally, all school fields would be included in a monitoring program. This could be done by the municipalities taking responsibility for scheduling school fields as well as municipal fields or working with the Boards to develop and implement the same monitoring system with results that could be combined to determine the use of all fields in the community.

Information Item	Rationale/Comments
Number of fields:	
– mini – minor – major – lit – unlit	 Ideally, if a larger field is used for both mini and older levels of play it should be counted in proportion to this split to preclude double counting
Number weeks in regular season	 This may vary slightly from year to year
Number of prime time and non-prime time hou	ırs available:
 weekday hours weekend hours 	 The definition of prime time by lit and unlit fields should be consistent across all municipalities. If there is no differentiation between fees for use between the two, periods of consistent peak demand can be used to establish the limits of prime time.
	 The definition for all municipalities should be modeled on the community with the most extensive parameters. If, for example, peak weekday use in Municipality A translates into

prime time on unlit fields as 6:30 to 8:00 pm, Monday through Thursday evenings (6 hours per week), and in Municipality B comparable time is 6:30 to 8:30 pm Monday through Friday evenings (10 hours per week), the latter time becomes the definition of prime time for all

fields in both municipalities.

Table G-4: Sample data collection format for monitoring outdoor field use and unmet demand

Information Item

Rationale/Comments

Number of prime time and non-prime time hours available:

- weekday hours
- weekend hours

- All other available hours would be deemed nonprime time.
- For natural turf soccer fields, rest periods should be calculated into available time.

Number of prime time and non-prime time hours scheduled by type of use:

- minor soccer
- minor lacrosse
- minor football
- minor xxx
- minor xxx
- adult soccer
- adult lacrosse
- adult football
- adult xxx
- adult xxx

Number of prime time and non-prime time hours scheduled used by type of use:

- minor soccer
- minor lacrosse
- minor football
- minor field hockey
- minor xxx
- minor xxx
- adult soccer
- adult lacrosse
- adult football
- adult field hockey
- adult xxx
- adult xxx

 If fields are blocked booked, and all scheduled time is not used, 'apparent' demand is inflated. While not easy or foolproof, tracking actual vs. scheduled use could be approached in different ways (e.g., random spot checks of field activity; comparison of bookings and practice/game/ tournament schedule; 'returning' upcoming unused time).

- While fields may be designated 'soccer', they are used for other sports. Determining demand for fields for different sports should be based on type of use to confirm sport-specific requirements for facilities and establish optimal field use.
- The term 'athletic field' may be a more suitable name for fields that are used for a variety of different sports.

Information Item	Rationale/Comments			
Unmet demand:				
 by all types of facilities and uses listed above days and hours requested (i.e., prime time and non-prime time) reason for request 	 Tracking requests for use that cannot be accommodated is important to being able to anticipate need for new facilities. Unmet demand that relates to need for additional capacity, however, should be separated from that related to other interests such as securing a particular field or time slot. Estimates of hours needed would be helpful in gauging the extent of unmet demand. 			
User Profile:	gaaging the extent of anniet demand.			
 numbers of members/participants the group serves by age, sex, level of play 	 This information is key to anticipating facility needs based on market trends in participation 			